#### **Deepwater Horizon NRDA** Florida Restoration Area

# 

## Florida Coastal Access Project Draft Phase V.4 Restoration Plan

**Public Webinar** 

May 10, 2022

## **Webinar Participation**

- All attendees are muted automatically
- Q&A and formal public comment period will follow the presentation
- Use the "Questions" box for the Q&A and to report any technical issues
- You may enter a question at any time



# Today's Agenda

- Background
  - Natural Resource Damage Assessment (NRDA)
  - Florida Trustee Implementation Group (FL TIG)
- Phase V background
- Draft Phase V.4 Florida Coastal Access Project: Restoration Plan and Environmental Assessment
- Q&A session and opportunity for public comment
- Next steps

The Draft Phase V.4 RP/SEA and factsheets can be found at gulfspillrestoration.noaa.gov/2022/04/trustees-seek-public-comment-draft-restoration-plan-continuing-florida-coastal-access?

## What is NRDA?

- A legal process based on the Oil Pollution Act (OPA)
- Trustee agencies assess the degree to which natural resources and the services they provide may have been injured
- Trustees then determine how to compensate the public through restoration activities





### **NRDA Process**



### **DWH Settlement**

- Up to \$8.8 billion; 15+ years
  - \$1 billion already committed for early restoration
  - \$7.1 billion to complete restoration
  - Up to an additional \$700 million for adaptive management and unknown conditions
- Programmatic Damage Assessment and Restoration Plan (PDARP)





## **Trustee Council Structure**



#### **TRUSTEE COUNCIL**

Alabama Florida	Louisiana	Mississippi	Texas	DOI	EPA	NOAA	USDA
-----------------	-----------	-------------	-------	-----	-----	------	------

Ensures coordination, efficiency, transparency, and accountability across the Trustee Implementation Groups.

#### **TRUSTEE IMPLEMENTATION GROUPS**

Alabama	Florida	Louisiana	Mississippi	Texas	Open Ocean	Regionwide	Unknown Conditions and Adaptive Management*
Conduct pl	anning for r	estoration and			managemer uture date.	it; provide oversi	ght for implementation.

#### INDIVIDUAL TRUSTEE AGENCIES

More than a dozen individual state and federal agencies. Agencies implement restoration projects and monitoring activities.

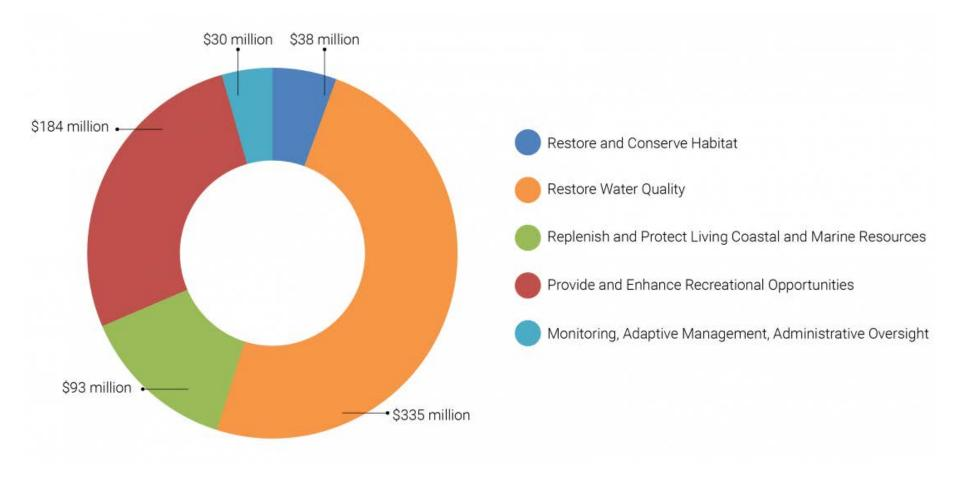
## Florida TIG



#### **State and Federal Trustees**

- Florida Department of Environmental Protection (DEP)
- Florida Fish and Wildlife Conservation Commission (FWC)
- U.S. Department of the Interior (DOI)
- U.S. Environmental Protection Agency (EPA)
- National Oceanographic and Atmospheric Administration (NOAA)
- U.S. Department of Agriculture (USDA)

## **DWH Settlement – FL TIG**



#### **Restoration Type Allocation**

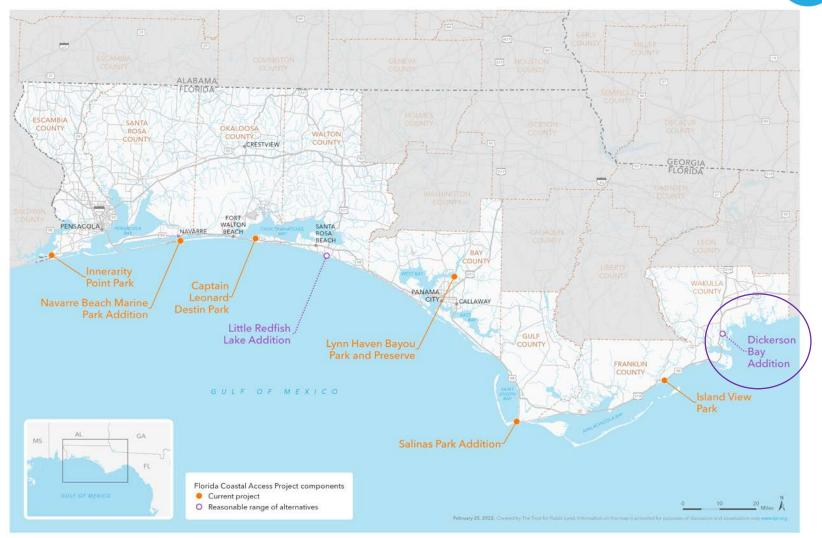
				Funds			Funds
			Funds	Allocated to	Funds	Funds	Allocated to
PDARP/PEIS		Total FL TIG	Allocated for	Early	Allocated to	Allocated to	Restoration
Programmatic		Settlement	Restoration	Restoration	RP1/EA	RP2/EA	Planning
Restoration Goal	Restoration Type	Funds	Planning	Projects	Projects	Projects	Activities
Restore and	Wetlands, Coastal						
Conserve Habitat	and Nearshore	\$20,629,367		\$15,629,367			
	Habitats						
	Habitat Projects						
	on Federally	\$17,500,000	\$153,615		\$2,742,451	\$13,733,000	
	Managed Lands						
Restore Water	Nutrient	\$35,000,000	\$52,441		\$5,250,000		
Quality	Reduction	\$55,000,000	<i>452</i> ,111		\$5,250,000		
	Water Quality	\$300,000,000	\$172,993		\$16,945,754		
Replenish and							
Protect Living	Sea Turtles	\$20,000,000	\$43,401			\$6,217,208	\$315,000
Coastal and Marine	Jea Turtles	\$20,000,000	243,401			20,217,200	\$515,000
Resources							
	Marine Mammals	\$5,000,000	\$39,315			\$5,000,000	
	Birds	\$42,835,000	\$54,726	\$2,835,000		\$13,164,077	
	Oysters	\$25,370,596		\$5,370,596			\$2,802,812
Provide and	Provide and						
Enhance	Enhance	C402 047 /00	6220 444	C404 455 004	COC 044 EDE	600 704 (00	
Recreational	Recreational	\$183,817,680	\$328,444	\$104,155,906	\$36,344,535	\$23,734,693	
Opportunities	Opportunities						
	TOTAL	\$650,152,643	\$737,593	\$128,056,740	\$61,282,740	\$61,848,978	\$3,117,812

- Selected as part of Phase V Early Restoration to partially compensate for recreational use losses in Florida
- Restoration projects in the first, second, and third phases of the Florida Coastal Access Project have been selected via the Phase V, Phase V.2, and Phase V.3 plans
- Current draft plan describes the proposed fourth phase of the project

Restoration plans from previous phases of the Florida Coastal Access Project can be found at <u>gulfspillrestoration.noaa.gov/restoration-areas/florida</u>



- Approximately \$46.5 million allocated for land acquisition/improvements for lost recreation
- Trust for Public Land (TPL) acquires property
- With FL TIG oversight, TPL oversees acquisition (and infrastructure design and construction, if applicable)
- TPL donates property to relevant city/county agencies for operation as public parks, with appropriate deed restrictions



May 2022

- The first three phases included land acquisition and/or improvements at 6 sites in the Florida Panhandle.
- Approximately \$46.5 million allocated to date.





# Draft Phase V.4 RP Timeline

- 1/24/22: Notice of restoration planning
- 4/18/22: Notice of availability for Draft Phase V.4 RP
- 5/10/22: Draft Phase V.4 RP public webinar
- 5/12/22: Draft Phase V.4 RP public meeting
- 5/20/22: End of Draft Phase V.4 RP comment period

### **Draft Phase V.4 RP/EA Screening**

- Project screening began during planning for Phase V.
  - Identified a list of potential alternatives from many sources.
  - Only considered projects in Escambia-Wakulla Counties.
- For Phase V.4, the TIG evaluated the compiled list of proposals for properties for potential acquisition.
  - Screening led to development of reasonable range of alternatives.

#### Draft Phase V.4 RP/EA Non-Preferred Alternative

#### Little Redfish Lake Addition

Acquisition of a 7-acre coastal parcel adjacent to Grayton Beach State Park.



### **Draft Phase V.4 RP Preferred Alternative**

#### **Dickerson Bay Addition**

Acquisition of a 114-acre coastal parcel, a private property within the approved acquisition boundary of St. Marks National Wildlife Refuge.



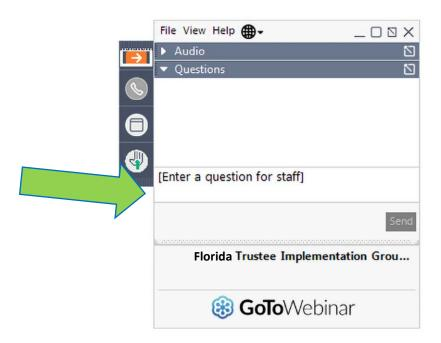
#### **Deepwater Horizon NRDA** Florida Restoration Area

## **Question and Answer Session**

May 10, 2022 FL TIG Draft Phase V.4 RP/EA Public Webinar

### Questions

- Please type your questions in the "Questions" box.
- We'll do our best to get to as many as possible.
- Remember to take a look at the Florida webpage linked in the chat.





#### **Deepwater Horizon NRDA** Florida Restoration Area

# **Public Comment**

May 10, 2022 FL TIG Draft Phase V.4 RP/EA Public Webinar

## **Public Comment**

- Enter your audio PIN if you plan on speaking via phone during the webinar – you will be unmuted at the appropriate time
- Type your name into the "Questions" box to get into the speaking queue



#### **Submit Your Comments**



• Online:

www.gulfspillrestoration.noaa.gov

• Mail to:

U.S. Fish and Wildlife Service P.O. Box 29649 Atlanta, GA 30345

• In-person public meeting

#### **Comment deadline is May 20, 2022**

## **In-Person Public Meeting**



Panacea Community Center 115 Otter Lake Road, Panacea, FL 32346 Date: Thursday, May 12, 2022 Time: Open house: 5:30 – 6:00 p.m. ET Meeting: 6:00 – 7:00 p.m. ET





• Public comment period ends May 20, 2022

- Trustees then:
  - Consider all public comments
  - Address public comments & finalize plan
  - Implement any selected project(s)

#### **Deepwater Horizon NRDA** Florida Restoration Area

# Thank You!

May 10, 2022 FL TIG Draft Phase V.4 RP/EA Public Webinar