## **APPENDIX A**

Notice of Solicitation of Project Ideas

# NOTICE OF SOLICITATION OF PROJECT IDEAS

The Louisiana Trustee Implementation Group is planning restoration activities to address injuries caused by the *Deepwater Horizon* oil spill. We would like your input regarding natural resource restoration opportunities in Terrebonne, Lafourche, Jefferson, Orleans, Plaquemines, and St. Bernard Parishes in Louisiana.

We will consider a range of restoration activities under the Restore and Conserve Wetlands, Coastal, and Nearshore Habitats restoration type. More specifically, we will consider these restoration approaches under this restoration type:

- Create, restore, and enhance coastal wetlands,
- Restore oyster reef habitat,
- Create, restore, and enhance barrier and coastal islands and headlands, and
- Restore and enhance dunes and beach.

We will consider restoration project proposals that could be ready for construction within 12 to 18 months of your submission. To that end, specifically, we would like to identify projects for which environmental compliance and/or engineering and design are already underway.

You can find information on the Restore and Conserve Wetlands, Coastal, and Nearshore Habitats restoration type, the four restoration approaches listed above, and the Oil Pollution Act criteria against which project ideas are being evaluated in the <u>programmatic restoration plan</u> and in the plan <u>overview</u>.

You may submit restoration project ideas for consideration to the Trustees or to the State of Louisiana. If you have submitted project ideas in connection with other Louisiana restoration planning efforts, including Louisiana's Coastal Master Plan and *Deepwater Horizon* restoration planning efforts, you do not need to resubmit those ideas. Instead, simply reference the method of and date of submittal of those previous project proposals, and we will consider them in this planning effort.

New or revised project ideas should be submitted through the <u>Trustee portal</u> or the <u>Louisiana portal</u> by July 5, 2019. Projects submitted after the deadline will be considered in future restoration planning efforts.

We will consider projects that address the listed restoration type/restoration approaches and may develop one or more draft restoration plans. We may also develop our own restoration projects for consideration.

Please contact us at <u>LATIG@LA.gov</u> if you have any questions. We look forward to considering your restoration project ideas.

This page intentionally left blank.

### **APPENDIX B**

**Project Universe** 

#### Table B-1. Project Universe: Restore and Conserve Wetlands, Coastal, and Nearshore Habitats Restoration Type

Agency/Entity/ Person	Project Title	Project Description/ Summary	Project Location	Estimated/Proposed Project Cost
Coalition to Restore Coastal Louisiana (CRCL)	Nearshore Oyster Reef Restoration in Barataria Basin Using Recycled Shell	The Coalition to Restore Coastal Louisiana (CRCL) proposes creating a nearshore living shoreline in Louisiana's Barataria Basin in an area highly suitable for oyster reef restoration and alongside marsh that would benefit from shoreline protection. Leveraging our existing Oyster Shell Recycling Program, CRCL will collect oyster shell from New Orleans-area restaurants and return it to our coastal waters as cultch. Recycled oyster shell and limestone will be placed into flexible Gabion mats or long, flat Gabion baskets and arranged to contour the marsh edge, spanning from fringing to nearshore habitat. As oyster larvae present in the water column attach to the provided cultch structure and grow, the reef will become a living shoreline. Project Description CRCL proposes to the Louisiana Trustee Implementation Group creating a mile-long near-shore oyster reef composed of recycled oyster shell for installation in the Barataria Basin, a watershed that was acutely impacted by the Deepwater Horizon Oil Spill. We assessed habitat suitability to identify a general target area for this reef and a specific potential reef location that would be likely to sustain oyster populations over 10-50 years (considering that proposed sediment diversions of the Mississippi River begin within this timeframe), support the recovery of oyster resources, and have a high impact on ecosystem resiliency. The target location lies adjacent to the Public Seed Grounds in Hackberry Bay, thus as a living shoreline, the project will increase the availability of oyster larvae to a strategic location. As oyster larvae tatach to the provided cultch structure and grow, the reef will become a living shoreline, the project will increase the availability or oyster resources, and have a high impact on ecosystem resiliency. The target location that would be likely to sustain oyster probadiat and that will filter nitrogenous waste from water, all helping to restore ecological function to shellfish, fish, bird, and other marine communities. Restored ecological	Jefferson Parish	\$2,630,000
	Canal Backfilling in Terrebonne, Lafourche, Jefferson, Orleans, Plaquemines, and St. Bernard Parishes	Tens of thousands of oil and gas canals were dredged to support oil and gas exploration and production in coastal Louisiana. These canals directly destroyed hundreds of thousands of acres of wetlands, indirectly destroyed or degraded millions of acres of wetlands, and continues to cause ongoing indirect degradation and loss of extremely large areas of wetlands. Indirect degradation and loss is caused by alteration of hydrology, including increased water flow through the canals, saltwater intrusion, impoundment of wetlands via spoil banks, etc. See Turner and McClenachan (2018), and many others (see References in Turner and McClenachan (2018)). Proposed Solution It has been clearly demonstrated that backfilling oil and gas canals in coastal Louisiana is relatively easy and cheap, using small construction equipment (e.g. marsh buggy/backhoe). Turner and McClenachan (2018) estimated it may cost \$335 million to backfill all abandoned oil and gas canals in coastal Louisiana. Since this request is limited to Terrebonne, Lafourche, Jefferson, Orleans, Plaquemines, and St. Bernard Parishes, this proposal arbitrarily limits the proposed budget of this project to one-half the estimate of Turner and McClenachan (2018), \$168 million, plus an additional 50% for land rights, engineering and design, permitting, administration, contingencies, and monitoring (\$84 million), or a total budget of \$252 million. I propose the project be implemented by the LCPRA, with advice from NPS and Dr. R.E. Turner and colleagues of LSU. The project can be easily scaled down or up. Project Benefit Backfill approximately 34,000 acres of canals within 10 years. Backfill approximately 13,500 miles of canals within 10 years. Convert approximately 240,000 acres of open water (canal) to shallow water habitat by year 15. Increase SAV cover from 10% to 59% in 120000 acres of open water by year 15. Convert 360000 acres of canal and spoil bank to emergent wetlands or shallow water habitat by year 15. Partially restore hydrology to over 21 million ac of em	Terrebonne, Lafourche, Jefferson, Orleans, Plaquemines, and St. Bernard Parishes	\$250,000,000
	non-explosive removal of oil platforms	Rather than blowing up platforms, simply remove them non-destructively by cutting. Or leave them in place as fishing reefs to restore lost fishing opportunities. It is very easy to credit, there is already a BOEM-funded study to evaluate impacts of destructive reef removal. The study estimated that high enough numbers of many reef fish are on reefs so that simply not killing them by explosive removal could make up a substantial creditable biomass.		
	Trinity Island back-barrier marsh, beach, and dune restoration	Restoration Approach Create, restore, and enhance barrier and coastal islands and headlands. Restore and enhance dunes and beach. Project Location Terrebonne, Lafourche, Jefferson, Orleans, Plaquemines, and St. Bernard Parishes Problem All the Terrebonne Basin barrier islands are in an advanced stage of degradation. They serve important functions by protecting landward wetlands and estuaries from higher Gulf energy. They are critical components of any effort to restore the Terrebonne Coastal Basin. A number of barrier island restoration efforts are ongoing. CWPPRA has restored Trinity Island in the past, but this was a limited effort, and the island has lost area and volume since then, California Canal was not filled, and no back-barrier marsh was restored. Proposed Solution One approach that has been used on Whiskey Island, but not on Trinity, is to provide a large back-barrier marsh for the beach, dune, and supratidal habitat to roll over onto as the island retreats landward. This project proposes to create a broad expanse of back-barrier marsh on the landward side of Trinity Island, fill California Canal, and reinforce the beach, dune, and supratidal habitat with additional sand. Finally, the project will install sand fences and vegetative transplants. Project Benefit This project would add over 700 acres of back-barrier marsh and up to one hundred acres of beach, dune, and supratidal habitat. The project would prolong the life of the island.	Terrebonne Parish	
	Integrated restoration and recovery of oyster resources in Calcasieu Lake (LA)	For a suite of reasons, oysters (as a habitat and a fishery) have heavily declined in Calcasieu Lake (southwest Louisiana) over the past decade. Since 1991 stock estimates have peaked at nearly 1,300,000 sacks of seed (less than 3") and sack (greater than 3") oysters each, but from 2012 to the present estimates have averaged closer to 100,000 sacks. This loss represents both the value of oysters as an important commercial fishery in southwest Louisiana and a loss of the aerial coverage of oysters as an essential estuarine habitat. Both the value of oyster resources as a habitat and fishery not linked and must be considered together when planning for and executing their restoration and recovery (this is true everywhere in the Gulf). As a habitat, healthy, mature oyster reefs protect adjacent shorelines from erosion by abting/deflecting wave energy and acting to accumulate sediment between the shoreline and reef; serve as a complex, structural habitat for many species if shrimp, crabs and fish that rely of reefs as a source for refuge and/or forage for some of all of their life history; and improve or maintain estuarine water quality as oysters filter water in order to feed. As a fishery oyster harvest are a traditional and needed source of income to the communities around Lake Calcasieu; part of the social fabric of these communities; and could also become the source of cultch materials (shell) needed for the long-term maintenance of the fishery. In Calcasieu Lake one of the most limiting factors to the restoration areas that are conducive to oyster growth. Often when these areas are harvest the cultch is lost or because it is close to the grade of the sediment, is buried. Also, reefs and cultch material that have lifte to no vertical relief are more subject to a higher salinity regime and lower discoved oxyer – both with bode poorly for long term survival. The project description then is this - 2 to 3 miles of intertidal 6'x6'x1' gabions baskets with rock will be place along the shoreline in X90 core in Calcasi	Cameron Parish	\$5,000,000

Agency/Entity/ Person	Project Title	Project Description/ Summary	Project Location	Estimated/Proposed Project Cost
Marko Kljaic	Spill oil picking up System	This project is of enhancement type. Comparing to the Golf accident in the 2010 ant the damage and costs which followed it, there is a huge need to have a system which enables to protect both the sea and shore if an accident occurs. Introducing this system is not even comparable with costs we had at the Gulf occasion, it costs much less. The project is intended to prevent large spread of spill oil in case of an offshore accident. In the project, the equipment has been designed that all together make a protecting system, actually, it limits the spill oil to spread over large surface all around an accident place. We have started from point of view that offshore accidents are always possible to occur. More release were witnessess after an accident occurs that impacts to environments are inevitable and restoration projects cost very much and take long time. Here we have designed and composed a system that do limit on oil spread, then make it possible to pick up all oil, up to the last drop in the literal sense of the word. This works even at a rough sea, gales and so. How to achieve the goals and perform the actions from the statement above? That is the matter what this Project deals with. The word Project denotes both the System and its application. How to manage with picking up of the spread oul in all sea conditions? The principle used in the signed-manent existing problem which threats to destroy the environment. It is harm that this system has not been applied at Mexico Gulf accident. There would not be so much impact as it was. If the rig were surrounded from beginning of the accident by sufficient long booms designed for this system, there would not be sol spread at all. The description of the system and equipment list. More information we will present after you, or some other institution shows an interest for it. System description Part one I Floating Booms (Verg ysecial design) 2 Anchor 3 Buoy and inflation device 4 Floating Pump 5 Hoses 6 Wet oil processing plant (separates oil adwater) 7 Working Boat 8 O	Any of them	\$3,000,000
St. Bernard Parish Government	Point aux Marchettes Living Coastal and Marine Resources Replenishment and Protection (Phase 1)	The Biloxi Marsh Complex is a 210,000-acre network of wetlands located in St. Bernard Parish, Louisiana between Lake Borgne (west) and the Chandeleur Sound (east). The landform extends northward toward Mississippi and functions as a storm surge barrier for both the New Orleans metropolitan area and western coast of Mississippi. The Biloxi Marsh Complex also provides a vast and productive ecosystem for fish and wildlife, including water column invertebrates such as ribbed mussels ( <i>Geukensia dernissa</i> ). Although the landform experienced significant damage during Hurricane Katrina (2005) and the BP OII Spill (2010), the Biloxi Marsh Complex is more geologically stable than other similarly situated deltaic complexes (T. Baker Smith, Inc., 2006). The prior success of the Louisiana Oyster Cultch project (2013, Natural Resource Damage Assessment Early Restoration) in the Biloxi Marsh is evidence that Natural Resource Damage Assessment (NRDA) funding may be successfully invested in impactful projects that mitigate the damage sustained by fish and water column invertebrates during the BP OII Spill. However, shoreline erosion also poses a serious threat to the integrity of the Biloxi Marsh Complex and the health of area habitat. Shoreline erosion rates are particularly high along the western, Lake Borgne side of the landform near the Biloxi Marsh Wildlife Management Area (WMA) at Point aux Marchettes. Erosion rates at that location have historically ranged from 10 feet/year to 90 feet/year. The referenced stretch of shoreline is critical to the overall health of the Biloxi Marsh Complex because it protects approximately 500 acres of marsh in the WMA and serves as critical habitat for a number of fish and wildlife species. (St. Bernard Parish Government (SBPG) is requesting that the NRDA Open Ocean Trustee Implementation Group (OOTIG) consider funding the engineering/design and installation would ultimately replenish and protect habitat for ribbed mussels, fish, shrimp, and crabs. The scope of work for the project is to	St. Bernard Parish	\$24,000,000
	Algae Bottle	My project idea is to take algae and make it into plastic that we can use to make bottles, containers, and anything else plastic. That way if we leave it out in the elements it'll dissolve back into algae and won't hurt the ecosystem.		\$10,000
	Institution of a Laboratory Information Management System	This project, instituting a biorepository Laboratory Information Management System (LIMS), addresses restoration Monitoring and Adaptive Management needs by providing infrastructure for efficiently cataloging project samples. This technologic tool provides support to restoration projects, assuring quantitative and qualitative sample inventory details necessary for compliance with laboratory Quality Control and Assurance needs. A biorepository LIMS is an enterprise solution that can provide real-time inventory data to maximize agency efficiency of sample management, facilitating intra- and interagency collaboration and determining geographic gap analysis across multiple taxa (marine mammals, sea turtles, fish, corals, etc.). Simply, LIMS is a database specifically designed to manage samples in a field and laboratory setting, assigning barcoded labels that facilitate automation, tracking, database updates, queries, and reducing labeling errors, improving accuracy and longevity of samples for analyses and use in reference collections. While the launch of a LIMS would begin in the southeast region, it is configurable and web-based with the flexibility to be expanded to other regions and customized to program requirements and needs. There is a great likelihood of success in the implementation of a LIMS product; for example its current use in NOAA line offices including PIFSC and NIST Marine Environmental Specimen Bank as well as other federal agencies (e.g., USDOJ-DEA, CDC, US Miltary HIV research program) to successfully manage sample inventory and data analysis. As an agency enterprise solution, LIMS would replace a diverse mix of inefficient in-house desktop or antiquated solutions of databases, spreadsheets or logbooks, which compromise service continuity and viability of institutional reference collections. A deficiency was made apparent during the Deepwater Horizon injury investigation as a lesson learned in the management of greater than 40,000 samples tracked including associated, chain of custody, and resul		\$400,000

Agency/Entity/ Person	Project Title	Project Description/ Summary
	Quantifying water availability and quality from submarine discharge points into Gulf	As resource managers continue to understand the effects of water availability and quality from freshwater systems that drain to Gulf estuaries and bays, one source that is typically u comes from submarine outcrops from near-shore aquifers. The USGS has recently updated the Coastal Lowlands Aquifer System (CLAS) groundwater model which can be used to groundwater flow and quantify estimates of water quality/nutrient loads from submarine discharges. Specifically, this project will utilize the updated CLAS model to address groundwater/surface-water issues along the Gulf coast to:
	estuaries	1. develop an approximate water budget of groundwater flow to/from the coast;
		2. evaluate subsidence related to groundwater withdrawals;
		<ol> <li>evaluate changes in groundwater withdrawals and effects on water budget and water levels which can be used to evaluate scenarios related to increases in GW withdrawa supply, industrial, and irrigation water use;</li> </ol>
		4. evaluate potential saltwater intrusion; and
		5. use groundwater flow quantities and water chemistry data to estimate nutrient loads into Gulf estuaries from submarine waters sources (which can then provide a better un Harmful Algal Boom hotspots across the Gulf).
		This project could leverage an existing project by the University of Southern Mississippi that is already underway funded by a grant from the Mississippi Water Resources Institute that identification of groundwater seeps within the Mississippi Sound. Also, this project is indirectly related to priorities of the Water Resources Priority Issues Team of the Gulf of Mexico a better understand occurrence and distribution of HAB outbreaks in nearshore areas around the Gulf.
	Chandeleur Islands Holistic Ecosystem Restoration	The Chandeleur Islands ("Chandeleurs") form an iconic island chain in the northern Gulf of Mexico included in the Breton National Wildlife Refuge, the second oldest refuge in the sy. Chandeleurs are essential for protecting coastal communities; providing habitat for wildlife, including threatened and endangered species and migratory birds (protected species); and both recreational and commercial fisheries. We propose using natural coastal sediment dispersal processes as tools to restore the Chandeleurs. Wave driven currents run parallel to Chandeleurs eroding sand from islands and transporting it to "sand sinks" north and south of the islands. Hewes Point, a submerged sand spit, is one of these "sand sinks" that consi eroded from the island chain. The sand at Hewes Point can be mechanically returned to the central part of the system, extending the island lifespan by centuries. We propose:
		<ul> <li>Mining sand from Hewes Point and strategically placing sand reserves behind the center of the island chain (see figure 1B);</li> </ul>
		Mimicking a natural process by allowing shoreline erosion to slowly feed sand from the reserves to the beaches, replenishing sand lost on the beach;
		Protecting sand reserves from storms by placing them mostly below the mean water line where the destructive forces of storms are minimal;
		Using tidal passes and low areas in the dune as pathways to ensure that sand is retained within the system, maximizing the longevity of this restoration;
		Using sediment to restore New Harbor Island which is an important bird rookery. Replenishing the Chandeleurs' depleted sand reserves will promote large scale holistic ec restoration by:
		<ul> <li>Adding longevity (centuries) to the island and seagrass beds and the fishes, sea turtles, and birds that rely upon them;</li> </ul>
		<ul> <li>Preserving and create additional habitat for protected species;</li> </ul>
		<ul> <li>Creating sand reserves behind the islands that will provide a growing platform for ma rsh grasses and black mangroves, which will provide habitat for marsh birds water birds, shorebirds, and other wetland organisms; and</li> </ul>
		<ul> <li>Creating a self-sustaining system that could carry benefits for coastal communities, fisheries, and protected species over the long term (centuries). Barrier island projects usually require regular maintenance and quickly erode (decadal).</li> </ul>
	Development of a Decision Support System to address management of nutrient and sediment loads entering bays and estuaries from Gulf watersheds.	This project will build an online Decision Support System (DSS) that will allow managers to run scenarios by altering identified sources of nutrients or sediment within Gulf watershed downstream effects of those scenarios on nutrient and sediment loads entering bays and estuaries across the Gulf. The DSS will be based on development of Total Nitrogen, Total P and Suspended Sediment Spatially Referenced Regressions on Watershed Attributes (SPARROW) models for the entire Gulf. In addition, display of model results in the DSS can be target watershed areas with high nutrient loads to better locate Best Management Practice implementation. Nutrient load estimates from the models entering bays and estuaries can as nutrient inputs to available hydrodynamic models to identify potential hot spots across the Gulf for Harmful Algal Bloom outbreaks. Sediment models can help locate hot spot area sediment loads within Gulf watersheds, which could be important to manage wetland restoration.
	Chandeleur Islands Holistic Ecosystem Restoration	The Chandeleur Islands ("Chandeleurs") form an iconic island chain in the northern Gulf of Mexico included in the Breton National Wildlife Refuge, the second oldest refuge in the sy Chandeleurs are essential for protecting coastal communities; providing habitat for wildlife, including threatened and endangered species and migratory birds (protected species); an both recreational and commercial fisheries. We propose using natural coastal sediment dispersal processes as tools to restore the Chandeleurs. Wave driven currents run parallel to Chandeleurs eroding sand from islands and transporting it to "sand sinks" north and south of the islands. Hewes Point, a submerged sand spit, is one of these "sand sinks" that consi eroded from the island chain. The sand at Hewes Point can be mechanically returned to the central part of the system, extending the island lifespan by centuries. We propose:
		<ul> <li>Mining sand from Hewes Point and strategically placing sand reserves behind the center of the island chain (see figure 1B);</li> </ul>
		<ul> <li>Mimicking a natural process by allowing shoreline erosion to slowly feed sand from the reserves to the beaches, replenishing sand lost on the beach;</li> </ul>
		<ul> <li>Protecting sand reserves from storms by placing them mostly below the mean water line where the destructive forces of storms are minimal;</li> </ul>
		<ul> <li>Using tidal passes and low areas in the dune as pathways to ensure that sand is retained within the system, maximizing the longevity of this restoration; and</li> </ul>
		<ul> <li>Using sediment to restore New Harbor Island which is an important bird rookery. Replenishing the Chandeleurs' depleted sand reserves will promote large scale holistic ec restoration by:</li> </ul>
		<ul> <li>Adding longevity (centuries) to the island and seagrass beds and the fishes, sea turtles, and birds that rely upon them;</li> </ul>
		<ul> <li>Preserving and create additional habitat for protected species;</li> </ul>
		<ul> <li>Creating sand reserves behind the islands that will provide a growing platform for marsh grasses and black mangroves, which will provide habitat for marsh birds birds, shorebirds, and other wetland organisms; and</li> </ul>
		<ul> <li>Creating a self-sustaining system that could carry benefits for coastal communities, fisheries, and protected species over the long term (centuries). Barrier island projects usually require regular maintenance and quickly erode (decadal).</li> </ul>

	Project Location	Estimated/Proposed Project Cost
r unaccounted for o estimate water and	Nearly all coastal counties and parishes	\$3,000,000
wals for public-		
understanding of		
that focuses on o Alliance to		
system. The and for promoting to the nsists of sand	St. Bernard Parish	\$147,000,000
ecosystem		
rds, colonial		
nd restoration		
eds to see the I Phosphorus, help managers an also be used eas for high	All coastal counties	\$4,000,000
system. The and for promoting to the nsists of sand	St. Bernard Parish	\$147,000,000
ecosystem		
ds, colonial water		
nd restoration		

Agency/Entity/ Person	Project Title	Project Description/ Summary	Project Location	Estimated/Proposed Project Cost
	Backfilling to Restore Louisiana's Canals	Canals have caused most of Louisiana's landloss. Backfilling canals both prevents and restores land loss, and there are 27,483 potential canals on land available for backfilling if the money and political will prevails. Many canals are supposed to be backfilled upon abandonment but are not. The absence of a State or Federal backfilling program is a huge missed opportunity to conduct cost-effective restoration that could be done at a relatively low cost (Baustian et al. 2009). The vast majority of coastal wetland is privately owned, with the remainder in various public agencies including School Boards, non-Governmental Agencies, State and Federal Lands. It may take some organized and low-key persuasion, but canals could be backfilled within a program that was positively promulgated by State government. A State bundling of many backfilled sites within one effort would probably have economies of scale that doing one at a time do not; backfilling success is partially dependent on operator skill (Neill and Turner 1987), and a systematic monitoring and hypothesis testing program would advance restoration knowledge and future attempts. The price of backfilling (without sediment) was \$9,266 per ha (\$22,897 per acre) in 2005, and \$12,224 per ha (\$30,206 per acre) in 2018 when adjusted for inflation. The rough approximation of filling in all abandoned canals is, therefore, about \$335 million dollars, or one fifth of the cost of one river diversion. The total crude oil production since 1900 in the southern region was \$613 billion at \$60 per barrel, or 0.05% of the cost to restore all of the now abandoned or plugged canals on land in the same region. The State restoration plan is a minimum of \$50 billion dollars over the next 50 years. Can 0.67% of that money be spent to reverse/restore the cause of the land lost?		\$3,000,000
	Establishment of a Marine Monitoring, Energy and Environmental Research, Science Education, and Training (MMEERSET) Station in the Gulf of Mexico	The Gulf of Mexico Outer Continental Shelf (OCS) region hosts the highest concentration of energy exploration, development, and production facilities in U.S. OCS waters with >2,400 platforms. As such, monitoring, research, education, training, and response capabilities are essential – particularly in the Northern Gulf of Mexico, the primary focus of the NRDA Deepwater Horizon Restoration efforts. These needs have been clearly identified during the spill response by former NOAA Administrator Jane Lubchenco (Voosen, 2010), and afterwards in the NRDA PDARP and EIS, as well as other national and regional plans and scientific articles (National Research Council, 2011; Liu, Weisberg, Hu, and Zheng, 2011; Lubchenco et al., 2012; Murawski and Hogarth, 2013, National Research Council, 2014s; National Research Council, 2015; and Insert Council, 201		\$4,000,000
Dr. Louis J. Thibodeaux and Dr. David W. Constant	Artificial enhanced transport of atmospheric oxygen into Gulf water to eliminate hypoxia	Information necessary to help respond to future events and meet future restoration needs. Artificial enhanced transport of atmospheric oxygen into Gulf water to eliminate hypoxia RxHYPOXIA – the conceptual approach: Dr. Louis J. Thibodeaux, Emeritus Professor, Department of Environmental Science [Emeritus Chemical Engineering], LSU Baton Rouge. Libiod@us.edu Dr. David W. Constant, Chaired Professor and Chair of Department Biological and Agricultural Engineering, LSU Baton Rouge. Dconstant@agcenter.lsu.edu A vast hypoxic zone develops every summer and lies along the Louisiana coastline. Termed 'the Dead Zone,' it is considered the second largest in the world. Measured oxygen (O2) profiles obtained yearly demonstrate the problem in the Gulf of Mexico. Water density stratification in the shallow shelf water restricts efficient O2 downward movement from the atmosphere to the seabed. Our theoretical model for O2 movement indicates that specific subsurface layers are resisting its transport rate. Coupled with the field measurements, the model is used to identify the layer depth, thickness and its O2 resistance contribution. The model-generated transport parameters and flux data concerning Q2 behavior provide valuable information and insight about its mobility. The patterns and characteristics reflected in the model-derived data and then used to guide a proposed solution and a design procedure. Mechanical water mixing is an effective O2 re-aeration technology is common use. We showing its effectiveness in laboratory experiments breaking density stratification at depth in the water column. This report is a brief overview of the research Building, E. B. Doran Hall, Louisiana State University Campus. RXHYPOXIA is an alternative chemical approach, aimed at enhancing oxygen transport a 20-meter (~35 feel/~10 meter) travel distance. The engineering in energy, wave-energy generators, etc. Abandee, existing in-situ, and re-located oi and gas offshore equipment may be used as well. These and alterative devices and procedures		
	Post Hurricane Harvey coastal assessment, Chenier Plain Louisiana	In July 2017 the USGS St. Petersburg Coastal and Marine Science Center (SPCMSC), in collaboration with the Louisiana Coastal Protection and Restoration Authority (CPRA), conducted a high- resolution bathymetric survey from Marsh Island Louisiana to Sabine Texas. Using shallow water vessels, the nearshore was surveyed from the shoreline out to 2 km. The study is part of the CPRA Barrier Island Comprehensive Monitoring (BICM) project, and will include a bathymetric and shoreline change assessment, as the Chenier Plain shoreline is one of the highest eroding shorelines in the country. On month later in August 2017 hurricane Harvey made landfall to the west of the study area. The storm then headed offshore and made a second landfall within the study area, between Lake Calcasieu and Lake Sabine. This provides a rare opportunity to capture the impact of a landfalling tropical storm on a highly sensitive coastal environment. The project proposes re- occupying the survey conducted in July 2017, between Lakes Calcasieu and Sabine to measure the bathymetric and shoreline change that occurred during the storm. This information is also necessary for any management or restorative action. The SPCMSC will provide the vessels, equipment, and technicians to collect and process the data, and publish the results.	Cameron Parish	\$170,000

Agency/Entity/ Person	Project Title	Project Description/ Summary	Project Location	Estimated/Proposed Project Cost
	Reduce Harm to Dolphins by Determining Scope of Hook & Line Fishing Gear Interactions & Fishermen Attitudes		NA	\$1,200,000
	Outreach, Implementation and Assessment: Using Descending Devices to Reduce Post-release Mortality of Reef Fishes in the Gulf of Mexico Recreational Fishery	This proposed project will provide descending devices to recreational anglers (private and for-hire) and conduct educational outreach on best practices and the proper use of these devices throughout the Gulf of Mexico. In addition, the Southeast Region Headboat Survey (SRHS) will implement a monitoring and fish tag/recapture program on headboats participating in the survey in order to collect information on the utility, effectiveness and impacts of descender devices on post-release mortality in the Gulf of Mexico headboat fishery. Recreationally important species with high release mortality, including; red snapper, gag grouper, vermilion snapper, red grouper; as well as strictly regulated species such as goliath grouper, speckled hind, Warsaw grouper and Nassau grouper, will be the focus of this program. Additionally, the effectiveness of descending devices on reducing dolphin depredation will be evaluated. In order to raise public awareness on the problem of fish barotrauma and the benefits of using descending devices, outreach will be conducted at boat shows, fishing tournaments, fishing clubs, and civic events from FL to TX. Outreach will include distributing educational DVDs "Downscope: Saving Snapper and Grouper from Barotrauma" and descending devices to anglers that may otherwise not obtain or purchase these items. The implementation and monitoring component of this project incorporates a design that includes the SRHS electronic logbook (eLog) system, SRHS dockside sampling and at-sea observers. In addition to utilizing existing SRHS infrastructure and capabilities, the addition of at-sea observers will provide • total number of fish descended on devices • the ability to tag a subsample of fish descended and fish not descended, for subsequent analysis of recapture rates. Partners in this project include Sea Grant, Gulf States Marine Fisheries Commission, recreational fishing asso ciations, and state agencies. This collaboration ensures regional coverage and makes this project well-suited for promoting bes		\$4,550,000
	Connectivity Patterns of Blue Crabs in the Gulf of Mexico: Defining Stock Boundaries of a Migratory Species to Inform Restoration, Assessment, and Management	concept describes units of a population that can be considered homogeneous for management purposes and can inform the scale of stock assessments and management/restoration actions. In the GOM, stock identification for blue crabs has only recently been undertaken. Difficulties in assessing stock structure and boundaries have arisen due to a lack of information on connectivity patterns and unclear and often conflicting population genetic information. Understanding how physical and biological factors influence connectivity is necessary for marine fisheries management and restoration, especially in the face of environmental stressors such as climate change and oil spills. This is especially critical for species with migratory life cycles, such as blue crabs, whose offshore distribution of spawning females and larvae results in a high probability of encountering oil from a spill such as the Deepwater Horizon oil spill. For the most recent Gulf-wide stock assessment, the Gulf States Marine Fisheries Commission was forced to draw stock boundaries based on one state's tagging study, unclear genetic data, the stock structure of other species, and generic ocean current patterns. This exercise revealed that a basin-wide understanding of population structure and stock boundaries is a priority research need of both state and regional management agencies. The goal of this research program is to fill this knowledge gap. Developing a more complete understanding of connectivity patterns and stock boundaries will allow managers to develop adaptive management, assessment, and restoration plans for this species. The overarching objective of this study is to transform our understanding of connectivity patterns and stock structure of blue crabs in the GOM. We will work closely with managers to accomplish the following objectives:		\$1,000,000
		<ol> <li>To map the distribution of spawning females and larvae in offshore waters, assess reproductive output and future reproductive potential, and identify important spawning grounds. Information from existing Gulf-wide trawl and plankton surveys will be enhanced by collection of detailed reproductive data and targeted surveys in likely spawning areas.</li> <li>To simulate interannual variability in transport of blue crab larvae between spawning grounds and estuary mouths and estimate Gulf-wide connectivity patterns by applying a Gulf-wide larval transport model. The three-dimensional larval transport model will integrate results of trawl and plankton studies with results from previous mark-recapture studies to estimate transport and connectivity in ten years of model simulations.</li> </ol>		
		<ol> <li>To synthesize observations, model predictions, and recent genetic information to provide integrated and actionable results for state and federal fisheries managers in the Gulf region. By including fisheries managers in this research, responding to their information needs, and directly disseminating integrated results to them, this research will support improved future stock assessments, management decisions, and restoration plans while promoting a better understanding of the stock structure of this ecologically and economically important species.</li> </ol>		

Project Title	Project Description/ Summary	Project Location	Estimated/Proposed Project Cost
Long term acoustic monitoring of colonial water birds and shorebirds	Colonial water birds, including several listed species and species of local and regional concern, nest in large colonies along the shorelines and islands of the entire Gulf coast. These colonies are typically established within proximity to good foraging sites in suitable nesting substrate (trees, shrubs, ground) that are not excessively disturbed and provide protection from, or absence of, predators. Threats to these colonies include human disturbance, overcrowding, nesting habitat degradation, and depredation. Changes in water levels and water chemistry due to climate change presents and additional consideration when managing and protecting colonies. Colony collapse can occur if foraging sites collapse which is often tied directly to water levels at critical rearing stages. Water levels can also affect colony access by humans and by predators. Typical surveys are expensive due to the human resource needs and aerial survey needs. While these surveys are necessary, they provide snapshots of colony activity and do not provide accurate timing of events over long (decades) monitoring periods. Particularly in light of climate change, slight changes in the timing of nesting and fledgling could have profound population effects over the long term. Acoustic monitoring of colonies provides a cost-effective, continuous (24 h) record of all colony activities. Acoustic cativity. We recommend establishing a long term acoustic monitoring program in each of the Gulf states that will supplement ongoing surveys to better establish strong correlated to acoustic activity. We recommend establishing a long term cance to desting and two ground nesting) in each Gulf state will be equipped with iPAM™ software surveys or recorders prior to nesting season. Recording will be continuous until collection after nesting season. At least four sites will be equipped with iPAM™ software such that near real-time data will be sent to a web-based user portal where events can be monitored. Acoustic data will be processed for ambient sound levels,	Escambia, Hillsborough, Charlotte, Lee, Collier, Monroe, Mobile, Baldwin, Hancock, Harrison, Jackson, Cameron, Terrebonne, Lafourche, Plaquemines, Kenedy, San Patricio, Aransas, Calhoune, Refugio, Chambers, Jefferson	\$580,000
Northern Gulf of Mexico Super Project	Goal of the project is to enhance habitat and augment wild stocks through an aquculture base project. To bring together all of the current educational resources of the Gulf Coast to create an educational mecca for ocean studies programs. To create a large consortium of stake holders in the Gulf to share resources that can be received through the restoration efforts and BP funding to super utilize and maximize the restorative process. Currently, there are near 700 projects requesting funding from the BP settlement grants that have been allocated. Many of these projects are redundant, not in the materials or siting, but in the logistical requirements needed to complete them. I believe that in combining asset requirements, and through proper scheduling and project resources, that it will be possible to greatly reduce cost, while increasing efficiency and longevity of the selected projects. Working in unison will also encourage communication and cooperation between all the separate entities involved. Example; after reading through the project lists, there are no less than 100 separate projects that either stipulate the acquisition of a vessel through purchase or leasing a vessel for a specified period of time. Some of these are purely scientific research endeavors, others are involved in delivery or deployment of reef materials. Vessels are an expensive proposition for any project, in most cases they are the most important and expensive line item, in any project, role them sit idle is to still incur the cost, while representing a loss of valuable production time. Leasing a vessel gains that vessel for a preset period, but for long term ongoing projects, represents cost with no equity. To utilize one vessel case and in a matter of hours be refitted for a completely different project, and the duties that are included, would mean that the funding dollars that would have only served one particular endeavor, can now accomplish twenty. Resources to manage the vessel are kept to a minimum, crew familiarity with the vessel	Galveston,Cameron,B aldwin,St. Mary,Franklin,Bay,Oka loosa,	\$120,000,000
Deployment of VisNIR DRS for Rapid, On-site Quantification of Total Petroleum Hydrocarbons	<ul> <li>Visible near infrared diffuse reflectance spectroscopy (VisNIR DRS) has been proven effective at on-site quantification of total petroleum hydrocarbons (TPH). The non-destructive, proximal sensing technology uses visible and near infrared light to assess hydrocarbon levels. Soil samples containing hydrocarbon reflect less light (a spectral absorbance) than non-contaminated soils of similar composition. This reduction in reflection can be precisely measured via both wavelength and intensity of returned spectral scans and correlated with established levels of TPH through computer algorithms. The approach provides multiple benefits over traditional sampling/lab work: <ol> <li>results are returned to the investigator, on-site instantly,</li> <li>linked with GPS, data from the scans can be used to produce spatial variability maps of contamination or document temporal reductions in contaminant levels in response to remediation techniques deployed,</li> <li>the process is non-destructive allowing for sample preservation for future comparisons, and</li> <li>minimization or elimination of traditional laboratory analyses saves considerable money over long periods of deployment. Through three rounds of evaluation, the technique has been successfully demonstrated to the US Coast Guard and members of the BP HITT team.</li> </ol> </li> <li>Furthermore, the technique was featured on the July/August 2010 cover of the BD HITT team.</li> <li>scope of work germane to implementation of VisNIR DRS for TPH quantification on the Gulf Coast,</li> <li>definition of the roles of various partners in the implementation,</li> <li>establish deliverables of the project,</li> <li>establish deliverables of the project,</li> <li>establish ment of a tentative timeline for implementation and,</li> </ul>	Lafourche, Walton, Pointe Coupee, Sabine, Cameron	\$405,154
	Title         Long term acoustic         monitoring of colonial         water birds and         shorebirds    Northern Gulf of Mexico Super Project          Deployment of VisNIR         DRS for Rapid, On-site         Quantification of Total	Tutic         Summary           Company         Compan	Tub         Summary         Location           Temperature         Second Particles and Partindeparticles and Partindeparticles and Particles and Part

Agency/Entity/ Person	Project Title	Project Description/ Summary	Project Location	Estimated/Proposed Project Cost
	Migratory Species Conservation in the Gulf of Mexico: Assessment for Restoration and Online Tools	This proposal directly supports restoration planning by distributing different restoration strategies across multiple restoration areas – such as those for fish, sea turtles and marine mammals. It will use the criteria and goals identified in the Strategic Frameworks for Restoration as guidance for project selection, scale and implementation. We propose to further analyze the migratory movements of species in these groups and the threats for restoring their populations and synthesize this knowledge in a series of apps in the publicly available Blueways Conservation SDSS. This project will advance the activities and investments of the Open Ocean TIG by: <ul> <li>Further defining the most important migratory pathways in the Gulf for species damaged by the Deepwater Horizon Oil Spill</li> <li>Identifying the most significant threats to those pathways</li> <li>Designing strategies for addressing those threats which can then be implemented using Open Ocean Natural Resource Damage Funds</li> </ul>		\$500,000
		This project will use existing national and international databases (e.g., presence, presence-absence, movement, nesting), to conduct an expanded migratory pathways assessment and use a spatial optimization model to identify the most important blueways along coastal (including estuarine and nearshore) and offshore ecosystems in the Gulf of Mexico (including the pelagic habitat) that we should prioritize for different restoration strategies		
	non-destructive removal of oil/gas infrastructure	Rather than exploding obsolete oil and gas infrastructure, with the concomitant death of fish, turtles, etc, these structures can be cut and either left in place or removed. It is more costly than blowing up rigs but it has the direct restoration benefit that the fish that would otherwise have been killed are not killed.		
Dr. Louis J. Thibodeaux and Dr. David W. Constant	Artificial enhanced transport of atmospheric oxygen into Gulf water to eliminate hypoxia RxHypoxia – the conceptual approach	DRAFT PI. Dr. Louis J. Thibodeaux, Emeritus Professor, Department of Environmental Science [Emeritus Chemical Engineering], LSU Baton Rouge. thibod@lsu.edu PI. Dr. David W. Constant, Chaired Professor and Chair of Department Biological and Agricultural Engineering, LSU Baton Rouge. DConstant@agcenter.lsu.edu Students: Schexnayder, Amelia; Nickles, Lauren; Brown, Seth; Theiessen, Maureen; Haque, Samuel; Mixon, Allisor; Wells, Jasemaine. Faculty Consultants: Li, Chunyan (DOCS); Tababalis, Nancy (DOCS); Tumer, Eugene (DOCS); Malveaux, Charles (BAE); Cramer, Gail (AgCENTER); Muley, Panjali (BAE); Whittemore, Raymond (CEE, UMaine); Financial Support: Biological Agriculture Engineering; Department Chemical Engineering; Environmental Science Department, Office Research Economic Development. ABSTRACT A vast hypoxic zone develops every summer and lies along the Louisiana coastline. Termed 'the Dead Cone,' it is considered the second largest in the world. Measured oxygen (O2) profiles obtained yearly demonstrate the problem in the Gulf of Mexico. Water density stratification in the shallow shelf water restricts efficient O2 downward movement from the atmosphere to the seabed. Our theoretical model for O2 movement indicates that specific subsurface layers are resisting its transport rate. Coupled with the field measurements, the model is used to identify the layer depth, thickness and its O2 resistance contribution. The model-derived data and then used to guide a proposed solution and a design procedure. Mechanical water mixing is an effective O2 re-aeration technology is common use. We showing its effectiveness in laboratory experiments breaking density stratification at depth in the water column. This report is a brief overview of the research Building, E. B. Doran Hall, Louisiana State University Campus. INTRODUCTION. RxHYPOXIA solution will obtain prover from sea surface wind machines, solar energy, wave-energy generators, etc. Abandoned, existing in-situ, and re-located oil and gas offshore equipment may be used a we		
	A Marsh Bird Monitoring and Assessment Program for Louisiana	Louisiana contains approximately 40% of the coastal salt marshes in the continental United States but accounts for approximately 80% of the nation's coastal wetland loss. Marsh birds are considered important for conservation purposes, may serve as good indicators of marsh health, and provide economic opportunities for bird-watching recreational use, but they represent a group of species that are difficult to observe directly. Oil that occurred on marsh edges and penetrated deeper into interior marsh contaminated habitat used by a variety of marsh birds, including rails, seaside sparrows, waterfowl, wading birds, gulls, pelicans, shorebirds, and black skimmers. More than 8,500 individuals representing nearly 100 bird species associated with oil-affected habitats were collected dead or impaired throughout the five Gulf Coast states during willdlife rescue response and NRDA operations. More than 3,500 additional birds, across numerous species, were also observed with external oiling. Although mortality was not estimated beyond the marsh edge, tens of thousands of birds were at risk of oil exposure within this habitat. The purpose of this project is to (1) create a coast-wide monitoring program for coastal marsh birds in Louisiana that will track broad scale patterns of species occurrence, (2) provide occurrence and abundance dat at restoration sites to assist in evaluating restoration efforts in an adaptive management framework, and (3) assess the cumulative effects of all marsh restoration projects to achieve a sustainable environment for marsh birds coast-wide. This data will support project-level evaluations while simultaneously creating a comprehensive system to evaluate cemtities coast-wide, as opposed to project-by-project monitoring. The nested design of this effort will result in data that is scalable. This proposed monitoring project would fulfill the TIGs commitment to, as defined in the Trustee Council's Standard Operating Procedures, project-level monitoring for gurpot, while also supporting the evalua	Terrebonne Parish	

Project
Location

Agency/Entity/ Person	Project Title	Project Description/ Summary	Project Location	Estimated/Proposed Project Cost
	Enhancing Oyster Recovery and Marsh Stabilization through use of Brood Reefs in the Biloxi Marsh and Chandeleur Sound	Oyster habitat and commercial oyster harvest exists in the Biloxi Marsh and Chandeleur Sound, in southeast Louisiana. Because of the closure of a large shipping channel known as the Mississippi River Gulf Outlet (MRGO) in 2009 surface water salinity appears to have improved in this region for the propagation of oysters. LPBF has released two reports of the evaluation of suitability of oysters in this region (2013 to 2016) and have identified the so-called "sweet spot" for oyster propagation. It appears that massive investments of cultch are being made in this region. Landings from private leases has been very good. However, stocks on the public seed ground are at record lows. One contributing cause of low stocks is likely the seasonally hypoxia observed in Chandeleur Sound. LPBF has discussed this situation with La Department of Wildlife and Fisheries, and it has been suggested that brood reefs would be a key to accelerating the recovery of oysters in this region. A brood reef in this case would be sites approximately ½ acre in size composed of cultch on the bottom and vertical reef material (2-4 ft.) on the perimeter (possibly reef balls). The brood reef would be within the public seed ground and within the "sweet spot" identified by LPBF. The small brood reefs would be "red-lined" for no-harvest. The brood reefs would be aligned in two directions. One set of reefs would be down the salinity gradient. The other would be aligned along the marsh edge and roughly parallel to a zone of uniform salinity at any time of year. These reefs would also be close to the commercial private oyster leases. The brood reefs could develop as sites of concentration of large mature oyster that produce spat. The vertical reef structure provides some insurance the reefs will survive bottom hypoxia. Placement down the salinity gradient is to account for unpredictable seasonal variation in salinity, so that there is some assurance that at least some reef sites will be in an optimum location. LPBF is discussing specific site location w	St. Bernard Parish	\$1,000,000
	Drone and ground based monitoring of Areas of critical land change in Southeast Louisiana	Drone and ground based monitoring of Areas of critical land change in Southeast Louisiana Land change in coastal Louisiana occurs continuously but is temporally and spatially variable. Much of Louisiana is undergoing land change in the form of wetland conversion to open water. However, a few areas are undergoing land gain in the form of open water conversion to wetlands. Two areas where this is occurring are in the vicinity of the Caernaron Diversion and Mardi Gras Pass. In both cases, the land gain id due to flow of Mississippi River discharge carry sediment that is being deposited in open water which later became vegetated. This process is natural, and critical to understanding the future performance of proposed diversions the Louisiana Coastal Master Pan. There is a need to understand these areas of deltaic land-building to optimize performance of future diversions. High-resolution photographs are useful to map land change but also to map other changes such as vegetation type. Aerial photography is very useful but is not available frequently or is not during the best season to capture the full dynamic of the land change process. Drone photography couple with direct ground-truthing, may provide an inexpensive and highly accurate method to define and change and a new level of spatial and temporal scale. Two target areas are proposed and would include acquisition twice a year for three years. Images would be stitched and georeferenced. Field observations of land-water boundaries and vegetation type will be incorporated into an interpretation within the discharge footprint of the two river outlets. LPBF will provide overall project management and the field collections. LPBF has a high-resolution RTK trimely and spatially userving large areas area using the senseFly eBee Plus fixed-wing drone. The drone team has been professionally trained and includes an FAA-certified pilot. The eBee Plus has a maximum flight time of 59 minutes per battery charge and is capable of mapping 2.2 km2 in a single flight at 400 ft att	Plaquemines Parish and St. Bernard Parish	\$528,000
	Assessment of impact and development of advanced monitoring techniques for Chandeleur Islands seagrasses	The Chandeleur Islands, Louisiana lost a total of 271 acres (110 hectares) of seagrass due to oil. This project will continue the assessment of the impact and recovery from oil exposure on seagrasses in the Chandeleur Islands to complement on-the-ground restoration projects, including by determining where seagrass restoration efforts should be focused and how to most effectively monitor success. The rapid loss of seagrass resources on the Chandeleur Islands underscores needs to advance monitoring capabilities through use of emerging technologies to inform restoration efforts and priorities and monitor success. Specifically, this proposed effort will: <ol> <li>analyze imagery acquired in 2013-2016 using an object based image analysis approach to determine habitat coverage changes occurring since 2012;</li> <li>collect and analyze sediment and plant for a subset of NRDA sample sites from 2012; and</li> <li>explore advanced seagrass monitoring techniques using emerging technology, including UAS data collection, camera sampling designed for shallow turbid waters, and optical satellite imagery. Components of the methodology used in this effort should be scalable for monitoring other areas.</li> </ol>	St. Bernard Parish	\$850,000
	Submerged Aquatic Vegetation Enterprise (SAV-E)	We propose a Submerged Aquatic Vegetation (SAV) center to provide nearshore habitat stock. Scalable and flexible, the concept can be adopted across several restoration types, and linked to numerous funds due to implications to wildlife, water quality, shoreline, research, mapping, monitoring, and others. For example, when marsh is created, SAV is often buried in the shallow waters that are replaced with marsh. Both SAV and marsh are EFH for several species and life stages. Perceived as sparsely and erratically occurring for the non-marine species where marsh is created, the impacts to SAV are unmitigated for those actions. So, adding a harvest pre-construction, and/or planting post construction would tie to habitat restoration projects both from NRDA funds, but also with any existing program, so it could be implemented immediately. A suggested primary objective is to establish and maintain a source of SAV species for such use; expand the species being grown (mostly <i>Vallisneria americana</i> , which was most damaged by the DWH spill), and maintain a seed source. Specific objectives are 1. Harvest SAV from marsh construction locations prior to marsh construction, and seed from Rockefeller Refuge Ruppia-managed units, 2. Harvest <i>Ruppia maritima</i> plants from Rockefeller, and transplant to Jean Lafitte, 3. Maintain SAV in tanks, and propagate with growth chambers, and 4. Provide plant source within 3 years for repeat planting events at Chandeleur Is. and/or Jean Lafitte. This project will also select and initiate annual surveys of a subset of sites for long-term monitoring/observation from those of a recently completed 3-year baseline survey of the northern Gulf of Mexico that included 384 sites with 38% plant presence. This project addresses multiple restoration types including wetlands, coastal, and nearshore; habitat on federal lands; nutrient reduction; water quality; fish and water column inverts; submerged aquatic veg; sea turtles: marine marmals: and birds due to the broad use of SAVs. The activity will address	Plaquemines Parish	\$3,000,000

Agency/Entity/ Person	Project Title	Project Description/ Summary	Project Location	Estimated/Proposed Project Cost
USDA-NRCS	Nutrient Reduction Project for the Bayou Folse Watershed Complex in the Barataria Terrebonne Estuary	The primary goal of this project is to protect and restore water quality in the Barataria Terrebonne Estuary. Reducing nutrient loading into impaired watersheds by avoiding nutrient loss through enhanced nutrient management on private working lands including sugarcane, soybeans and grazing operations. Project Type: Nutrient Reduction restoration type Total Funding Requested: \$2,500,000 Project Description/Summary This project will restore resources injured by the DWH oil spill as outlined in the DWH PDARP/PEIS following the Natural Resource Damage Assessment process. This project is included within the following restoration opa: restoration approach. Restoration to the Chinque, TiG, and restoration plan: Restoration goal: Restore Water Quality • Restoration type: Nutrient Reduction (Non-point source) • Restoration approach: Reduce nutrient loads to coastal watersheds • Restoration techniques: Agricultural conservation practices • TIG: Louisiana Department of Environmental Quality, Louisiana Department of Agriculture and Forestry-Office of Soil and Water Conservation, and local Soil and Water Conservation and local Soil and Water Conservation and local Soil and Water Conservation practices services waters waters waters, posing a serious threat to the Gulf's fisheries. However, anthropogenic alterations to nutrient budgets with the estuary are coupled to an array of ecological impacts, and nutrient-induced degradation of estuarine and near-shore marine habits. This project will implement a well-planned and implemented nutrient management strategy to protect and restore this ecologically, economically, and socially important ecosystem. The primary goal for the nutrient reduction project is water quality improvement through nutrients and sediment reduction. The health of the sectuare carrying them into coastal waters. Runoff from cropland, pasture, grassland, and forest contributes nutrients that adversely affect the health of the coastal waters of the Gulf of Mexico depends upon the health of the sectuare Runoff f	Lafourche, Terrebonne parishes	\$2,500,000
	Characterization and trends of existing Coastal Louisiana historical data on nutrient enrichment	Louisiana coastal environments are impacted by nutrient inputs and despite nutrient reduction restoration efforts, concentrations of nitrogen and phosphorus in Gulf waters have increased over the last 50 years (Dagg and Breed, 2003). Excess nutrient inputs to Louisiana's coastal estuaries are associated with harmful algal blooms and oxygen depleted waters – "dead zones". Algal blooms and hypoxic zones in turn negatively impact the spawning habitats and food sources on which the region's economically valuable fisheries rely. The annual summer hypoxic zone in the northerm Gulf is the second largest human-caused coastal hypoxic area in the world, typically extending from the outlet of the Mississippi Turner et al, 2006). In response, the Louisiana Autient Reduction Task Force has identified three coastal ecoregions (Upper and Lower Mississippi Altuvial Plains and Southern Plains Terrace and Flatwoods) on which to focus nutrient reduction restoration. While much work has been done on nutrients within the MARB, a lack of information on long-term trends in nitrogen and phosphorus loads and concentrations in Louisiana's coastal baters inits managers' ability to determine the degree to which changes in land use, management practices, and water diversions have had an effect on riverine and estuarine water quality. A recent analysis of nutrient concentrations by the Louisiana Department of Environmental Quality (LDEQ, 2015) identified upland nutrient tends and land use contributions to uplands but also in these coastal environments and whether changes in water quality attributable to restoration activities can been detected over time. Historical monitoring of water quality conditions by LDEQ, US Geological Survey (USGS), US Environmental Protection Agency (EPA), and others in these basins has consisted of sampling data at locations that coincide with streamflow, discrete sampling for nutrients, and continuous monitoring of salinity and other properties. These data will be used to develop temporal and spatial characteriza	Terrebonne Parish	\$1,200,000
USDA-NRCS	Florida Parishes of Louisiana – Lake Pontchartrain Basin Nutrient Reduction Project	The primary goal is to protect and restore water quality while conserving critical habitat within the Lake Pontchartrain Basin and the lower Louisiana Coastal Zone. The ultimate objective of restoring, protecting, and improving water resources and associated habitat value will be achieved by implementing Comprehensive Nutrient Management Planning and Conservation Practices that will improve waste management on dairy operations in the Pontchartrain Basin. Total Funding Requested: \$1,000,000 Project Description/Summary This project will restore resources injured by the DWH oil spill as outlined in the DWH PDARP/PEIS following the Natural Resource Damage Assessment process. This project is included within the following restoration apola, restoration technique, TIG, and restoration plan: estoration goal: Restore Water Quality e Restoration type. Nutrient Reduction (Non-point source) • Restoration approach: Reduce nutrient loads to coastal watersheds • Restoration techniques: Agricultural Conservation Practices • TIG: Louisiana Restoration Area There are over 100 active diaries in the Lake Pontchartrain Basin (which including Tangipahoa, Washington, St. Helena, and St Tammany Parishes). Typically, these dairies are currently managing the waste component of their respective operations through waste treatment systems that were constructed in the early 1990's. The effluent waste application systems of these diaries are obsolete or marginal at best. This program will reduce the discharge of sediments and pollutants from agricultural operations and improve the tributary streams, rivers and groundwater that drain to the Gulf of Mexico. The ecosystems in the project area provide habitat for numerous threatened and endangered plants and animals, which will benefit from the proposed land treatments. The USDA-NRCS will provide technical assistance to projects within the smallest watershed practicable with the goal of making a measurable difference in water quality at the watershed level. The proposed conservation practices st	Tangipahoa Parish	\$1,000,000

Agency/Entity/ Person	Project Title	Project Description/ Summary	Project Location	Estimated/Proposed Project Cost
	Water Storm Surge and Flood Backflow Prevention	Water (Storm) Surge and Flood Backflow Prevention In areas with levee protection and pumping stations, this patented system can prevent flooding of inhabited areas, levee overtopping, and washed out or inoperative pumping stations caused by hurricanes, heavy rain events or storm surge in conjunction with rising sea levels. This system includes variable speed drive pumps to adjust pump power needs to the storm severity and has automatic shutoff valves which adjust to tide, and surge levels attached to an alternate bypass system that allows continuous operation even under heavy surge and or tidal conditions. Also allowed is the ability to pump water into existing aquifers during storms or during routine exercising of the pump system resulting in an environmentally sound replenishing of valuable aquifer levels. Project Type Project /Resource Acquisition Time to Complete Project 12.00 months Project Costs Total Project Cost \$1,250,000 Requested Amount \$100	Orleans Parish,Jefferson Parish	\$1,250,000
	Oil Containment Barrier Boom	Oil Containment Barrier Boom for Shorelines/Marshes/Wetlands (Patents No. US 8,696,243 B2) Project Information Project Title OIL CONTAINMENT BARRIER BOOM & SURGE/FLOOD BACKFLOW PROTECTION Project Address or Location TEXAS WATERWAYS AND GULF OF MEXICO SHORELINE Congressional District Watershed/Basin COASTAL Project Summary Project #1 & 1a Boom Barrier Containment I & II existing Patents constitute a 95% recyclable system to trap, absorb and detoxify floating oil or hydrocarbon products preventing entry into marshes, wetlands and shorelines and damage to the habitat. This product is placed along shorelines with varying depths and slopes or a a flotation device. This is a Bermuda straw bale wrapped in burlap with an optional cork bottom and a hinged double wrapped filter oil blanket that can be deployed in an extended mode preventing oil and tar balls from going over and or under the Boom Barrier. These 36 inch modules can be quickly deployed by shallow draft work boats and linked together to form a linear or curvilinear barrier along shorelines of all contours and depths. This concept prevents destruction of plant and wildlife at and beyond shorelines, wetlands, and the marshes while utilizing oil eating microbes within the Burlap to naturally biodegrade the trapped hydrocarbon material. This product becomes part of the landscape and does not transfer trapped material to the environment, even if the product is washed away by a hurricane. The plan is to manufacture and stock these bales in strategic locations so that distribution occurs expediently after a spill. This is a unique and natural way to save the coast, waterways, shorelines and beaches from contamination and prolonged cleanup after an event. Project /Resource Acquisition Time to Complete Project 12.00 months Project Costs Total Project Cost \$1,250,000 Requested Amount \$100		\$1,250,000
	Open Ocean Deepwater Fauna of the Northern Gulf of Mexico: Assessment of Intermediate Trophic Level Fishes and Invertebrates	The project assesses the relative abundance and distribution of Gulf of Mexico outer-continental shelf and deep ocean fishes and invertebrates; specifically intermediate trophic level fauna (typically mesopelagic species) that constitute the prey base for various species addressed by NOAA/NMFS management objectives (e.g., cetaceans, sea turtles, billfishes, tunas, coastal migratory species, sea birds). The proposed project fills a scientific data gap addressing open-ocean ecosystem modeling for intermediate and high trophic level species; currently there are on-going projects addressing mesotrophic nekton and high trophic level predators (e.g., cetaceans), however, intermediate trophic level species that are the predato/prey link are not research objectives. DWH injury is demonstrated by overlap between the DWH oil spill and intermediate fauna distributions (fishery independent surveys NOAA/NMFS/ Mississippi Laboratories (MSL); http://spo.nmfs.noaa.gov/mfr724/mfr7242.pdf). The likelihood of success is high considering MSL has an extensive history of outer-continental shelf and deep ocean faunal assessments (bottom and mid-water trawling), and is well-staffed for scientific, vessel, gear and IT specialists. Mid-water trawling for intermediate trophic-level fauna will be conducted both on the continental shelf and in deep ocean and will include, in part, areas with high trophic level species that prey on intermediate trophic level fauna; Bluefin Tuna spawning and large cetacean aggregation areas (B, C, attached chart); the area of DWH surface oiling overlaps the proposed survey area. The annual project satisfies a Restoration objective for sentinel sight monitoring since population dynamics of the intermediate trophic level species. The survey also provides numerous sampling opportunities for trophic level stable isotope analysis and biological tissue sampling related to the residual effects of the DWH oil spill. There are several applicable sections of the PDARP/PEIS Comprehensive Restoration Plan Section 5; of		\$6,802,240
	Big Fish: Cooperative monitoring and restoration of a regional network of multi-species fish spawning aggregations	The wider Gulf of Mexico (GOM) supports the livelihoods of tens of millions of people that depend directly or indirectly on commercial and for-hire recreational fisheries and marine tourism industries worth billions. The GOM includes a vast and complex network of habitats and ecosystems that are vastly productive yet vulnerable to natural and anthropogenic stressors. Restoring and maintaining the sustainability of the system requires understanding the interconnections between species, habitats and ecosystem processes that are not well understood presently. Most of the valuable fishes harvested by commercial and recreational fisheries include groupers, snappers, drums and croakers. All of these groups reproduce in multi-species fish spawning aggregations (FSAs). FSAs serve as productivity hotspots: small areas of the ocean that are dictated by the interactions between physical forces and geomorphology that attract multiple species to reproduce in natural and anthropogenic stressors on these habitats. The research will clarify the role of FSAs in both inshore and offshore environments and to use those data to assess the impacts of natural and anthropogenic stressors on these habitats. The research will clarify the role of FSAs as nexus points that are critical to unlocking a more holistic understanding of ecosystem structure and function, species and habitat connectivity, and recruitment and productivity of key species in the GOM. We propose to establish 10 sentinel sites in the waters of the US, Cuba, Mexico and Belize. Sites will be selected from those that are already known and characterized, where local teams are in place to lead monitoring and where intensive research will rapidly inform managers. These will include both snapper/grouper FSAs on offshore shelf edges, and croakler/drum FSAs in coastal estuarine passes. Sites will be monitored ce.g. hydro-acoustics, passive acoustics, telemetry) and traditional (underwater surveys, biological sampling, genetic analyses, data sondes) approaches to quantify and c	USA, Cuba, Mexico, Belize	\$20,000,000
	Capacity and infrastructure development to support research, education, and restoration activities for mesophotic and deep benthic communities	The trustees should evaluate the full range of options for providing or developing the capacities and infrastructure necessary to implement the programmatic scope of research, education, and restoration activities anticipated for mesophotic and deep benthic communities under the DWH NRDA. These range from acquiring short turn-around capabilities through the development of scopes of work and bid packages to provide on-the-spot contracted vessel, instrument/vehicle, personnel, and shore-side data processing/lab support for high priority actions such as wide-ranging, high-resolution bathymetric habitat mapping and ground-truthing, to undertaking longer-term planning, engineering and design, and build-out/retrofit of purpose-built infrastructure (vessels, other offshore working platforms [e.g., from dynamically positioned ocean-going barges to platforms like the MDA/USN's SBX-1], ROVs/AUVs, technical/saturation diving teams and equipment, submersibles, moored buoy arrays, cabled instrumentation arrays, shore-side research and or education/science interpretation center(s) and personnel, submersible technology or coral propagation facilities and personnel, etc.) for work that will continue through the multi-decadal lifespan of the DWH restoration. This evaluation should give consideration to the potential to sequence sourcing these capacities and infrastructure and should incorporate existing inventories of assets with potential for application such as those identified in NOAA's 2016-2019 DSCRTP Priority Scoping Workshop Report, as well as existing, underutilized facilities throughout the region (e.g., former TMMSN facility footprint adjacent to FGBNMS headquarters and neighboring vacant TAMUG Fort Crockett campus). This evaluation should also consider needed capacities that are minimal or lacking regionally or entirely, such as mesophotic or deep-sea coral, sponge, or benthos community taxonomic or genetics expertise, and should provide for the means to develop those capacities at the scale needed to fulfill the eco		\$50,000,000

Agency/Entity/ Person	Project Title	Project Description/ Summary	Project Location	Estimated/Proposed Project Cost
Flower Garden Banks National Marine Sanctuary (FGBNMS)	Implementation of Flower Garden Banks NMS Management Plan	As outlined in the DWH PDARP, a potential restoration strategy is the establishment of Marine Protected Areas. In 2012, the Flower Garden Banks National Marine Sanctuary (FGBNMS) released a Management Plan, within which Action Plans (APs) outlined activities supporting the existing areas within the FGBNMS, as well as APs for Sanctuary Expansion, Education and Outreach, Research and Monitoring, Resource Protection, Visitor Use, and Operational and Administration. Potentially relevant DWH restoration activities were included within these Action Plans. Since the release of the 2012 Management Plan, the FGBNMS has actively pursued the Sanctuary Expansion AP, through the release of a Notice of Intent, and subsequent Draft Environmental Impact Statement (DEIS) which includes five alternatives for Sanctuary Expansion. As a direct result of DWH, the scope of the potential Sanctuary Expansion as outlined in the DEIS was increased to include mesophotic habitats directly impacted by DWH, as well as regional mesophotic and deepwater coral communities threatened by the event. Alternative 5 is identified in the FGBNMS DEIS as the environmentally preferred alternative, and while the agency's Preferred Alternative identified in the DEIS was Alternative 3, this was limited based on current FGBNMS operational capacity. The Action Plans identified in the 2012 Management Plan are directly relevant to the management of an area such as identified in Alternative 3 of the DEIS. It is important to note that the sanctuary's current management paradigm relies heavily on extramural partnership and funding support for the implementation of the sanctuary action plans, and we anticipate this will remain the case in any potential expanded sanctuary. The DWH NRDA trustees should consider partnering in and providing funding support to implement any actions from the sanctuary management plan that are relevant for DWH restoration, both in the current sanctuary and in any potential areas to which the boundaries may be expanded. The annual cost of		\$70,000,000
	Marine Mammal Aerial Outreach Banners	The use of aerial banners (small plane pulling long banner) to relay important educational messages to target audiences has proven an effective outreach tool; banners can be used to educate beach-goers and motorized & non-motorized (jet skis, surfers, paddle boarders, etc.) vessel operators about presence of marine mammals and laws protecting them in the Southeast U.S. This project will reduce injury, harm, and mortality to bottlenose dolphins by reducing illegal feeding and harassment activities because target audiences will become aware that these activities are harmful and illegal. The project may also reduce injury and mortality of marine mammals from vessel collisions by making vessel operators aware of the presence of whales and way to avoid vessels strikes. A banner with the message "Don't Feed Wild Dolphins, It's Illegal" has been flown over areas where this harmful and illegal dolphin interaction is known to occur but also in areas where there are large numbers of tourist. These banners have reached over 300,000 people during one flight alone; this is common during spring break and other peak seasons. Banners have also been used when whales are seen close to shore and in areas where there are large numbers of motorized or non-motorized vessels near whales; the banners have made vessel operators aware of the presence of the whale(s) to avoid vessel strikes and harassment. This project involves flying aerial outreach banners in 10 coastal areas throughout Texas, Louisiana, Mississippi, Alabama, and Florida where illegal feeding and harassment activities are known to occur. The customized banners will be considered when choosing which days, the banners are flown. Banners would also be flown at times when other marine mammals (i.e. orcas, Bryde's whales) are seen within practical flight distance from shore and in areas where vessel operators of the presence of whales and tips on how to avoid them.		\$180,000
	Printing and Distribution of Marine Mammal Conservation Outreach Materials & Signs	Partners currently assist NOAA Fisheries with the distribution of dolphin conservation outreach materials and signs installation throughout the Gulf States. While these efforts are appreciated, outreach is inconsistent and often opportunistic; therefore, lacking in many areas. This project would fund a full-time educator (2 years) to implement a thorough distribution plan and coordinate the installation of 800 dolphin conservation signs throughout Texas, Louisiana, Mississippi, Alabama, and Florida. The educator would document all distribution efforts and plot the installation of all signs on a map. By distributing outreach materials at fishing piers, marinas, businesses, tourism & education centers and at events, and by installing signs on waterways, piers, docks, and in marinas, this project will: - Reduce injury and mortality to bottlenose dolphin survival though better understanding of cause of illness and death as well as early detection and intervention of anthropogenic and natural threats by informing audiences about how to help a stranded, injured or entangled marine mammal and to report these animals to the appropriate stranding network immediately Reduce injury, harm, and mortality to bottlenose dolphins by reducing illegal feeding and harassment activities because audiences will better understand the harm and consequence of these activities. They will learn how to recognize dolphin behaviors that are signs of harassment and also how to responsibly view dolphins in the wild Reduce injury and mortality of marine mammal viewing guidelines and precautions they can take to avoid vessel strikes. Outreach materials include: (pdf of these materials: http://sero.nmfs.noaa.gov/protected_resou res/outreach_and_education/index.html) - Protect Dolphins brochures - Southeast U.S. Marine Mammal and Sea Turtle Viewing Guidelines brochures - Dolphin Kew and stranded Marine Mammal? Southeast U.S. Marine Mammal Stranding Network brochures - Dolphin & Whale 911 App/ SEE & ID Dolphins sea App cards - Dolphin Friend		\$275,000
	Protect Wild Dolphin Billboards	This project will reduce injury, harm, and mortality to bottlenose dolphins by reducing illegal feeding and harassment activities because residents and visitors would become aware that these activities are harmful and illegal. Billboards would be used to reach large audiences with important educational messages on highly traveled roads taken by residents and visitors to coastal areas throughout Texas, Louisiana, Mississippi, Alabama, and Florida. Billboard advertisements have the largest impact on the greatest number of people and are the most cost-effective method for reaching target audiences. This project includes design, print, install, and rent for media space for billboards. Billboard would convey brief but important educational messages and images about the harm in illegally feeding and harassing wild dolphins. Locations of 20 billboards will be determined by traffic patterns and distance to popular coastal area where illegal feeding and harassment has been known to occur. Billboards will be maintained in these 20 locations for 2 years to ensure constant and consistent educational messaging in a cost-effective manner.		\$530,000
	Marine Mammal Conservation Print Ads in Tourism & Trade Magazines	Print ads in tourism magazines can sometimes be effective in reaching large audiences with the desire to interact with marine mammal in the wild. Unfortunately, magazines offering discounted or probono ad space usually means small ads in the back of a magazine that will most likely be overlooked. This project includes funding a contract with a marketing agency to produce and coordinate full or half page color ads with premium locations within the tourism and trade magazine that are widely distributed throughout Texas, Louisiana, Mississippi, Alabama, and Florida. Large colorful ads would attract readers and ensure these important messages are conveyed to target audiences. By choosing tourism and specific trade magazines to reach target audiences, this project will: - Reduce injury and mortality to bottlenose dolphins from hook-and-line fishing gear by educating fisherman about ways to avoid interactions with dolphins while fishing and provide them with Dolphin Friendly Fishing Tips Increase bottlenose dolphin survival though better understanding of cause of illness and death as well as early detection and intervention of anthropogenic and natural threats because this audience would know how to help a stranded, injured or entangled marine mammal and to report these animals to the appropriate stranding network immediately Reduce injury, harm, and mortality to bottlenose dolphins by reducing illegal feeding and harassment activities because audiences will better understand the harm and consequence of these activities. They will learn how to recognize dolphin behaviors that are signs of harassment and also how to responsibly view dolphins in the wild Reduce injury and mortality of marine mammals from vessel collisions by educating mariners about marine mammal viewing guidelines and precautions they can take to avoid vessel strikes.		\$500,000

 Title	Summary	Project Location	Estimated/Proposed Project Cost
Dolphin Conservation Mobile Education/ Outreach Exhibit	This project involves developing a mobile outreach and education exhibit that would travel throughout the Gulf States to educate residents and visitors about dolphin conservation issues. The audience includes recreational fisherman, beachgoers, motorized and non-motorized recreational vessel operators, and the general public. By educating these audiences and distributing outreach materials at fishing piers, marinas, and events, this project will: - Reduce injury and mortality to bottlenose dolphins from hook-and-line fishing gear by educating fisherman about ways to avoid interactions with dolphins while fishing and provide them with Dolphin Friendly Fishing Tips Increase bottlenose dolphin survival though better understanding of cause of illness and death as well as early detection and intervention of anthropogenic and natural threats because this audience would know how to help a stranded, injured or entangled marine mammal and to report these animals to the appropriate stranding network immediately Reduce injury, harm, and mortality to bottlenose dolphins by reducing illegal feeding and harassment activities because audiences will better understand the harm and consequence of these activities. They will learn how to recognize dolphin behaviors that are signs of harassment and also how to responsibly view dolphins in the wild Reduce injury and mortality of marine mammal viewing guidelines and precautions they can take to avoid vessel strikes. A large van would be purchased and wrapped with colorful, eye catching dolphin graphics and bold educational messages. Not only would this attract people during outreach, but the wrap would also serve as a rolling billboard that has the potential to reach thousands when traveling throughout the Gulf States. The inside of the van would be a customized exhibit illustrating and educating materials, and insurance & maintenance of the vehicle for at least 3 years.		\$500,000
40 Meters and Landward: Assessment, Monitoring, and Adaptive Management for Gulf of Mexico Coastal Ocean, Estuarine, and Riparian Habitat	This project uses novel satellite technology to provide classified habitat shoreward of approximately 40 meters water depth across the Gulf of Mexico. Because satellites pass over any location regularly, this unique project will create a time series of spatial habitat data thus allowing rapid identification of where and when change occurs. Such data are invaluable for effective, targeted restoration planning, project monitoring, and observing how the region responds to a variety of pressures. Many open ocean fish, invertebrates, marine mammals, and turtles injured during Deepwater are dependent on both nearshore and estuarine habitats. Indeed, central to many restoration planning discussions leading to the PDARP were the linkages between offshore and nearshore or estuarine habitats. This is because the most viable - and pragmatic - open ocean restoration often has a nearshore or estuarine focus. However, nearshore and estuarine habitats were also injured by the Deepwater Horizon oil spill and are further degraded by channelization, energy development, subsidence, and sea level rise. These processes will present challenges into the foreseeable future. Mitigating such losses - or even reversing them - would be most effectively achieved if one understands how and where change is most rapid. Advanced satellites now offer the capability to rapidly collect bathymetric and categorical habitat data to water depths as deep as forty meters. This capability means that broadscale maps of habitat and bathymetry covering large swaths of the continental shelves can be developed quickly and efficiently. Further, repeated satellite passes over any given area allows one to measure habitat from 40 meters up into terrestrial environments across the Gulf of Mexico, support improvements in circulation models that all rely on bathymetric data and offer a means to monitor change in critical habitat from 40 meters up into terrestrial environments across the Gulf of Mexico. This project will use recent developments in satellites and cla		\$5,000,000
Gulf of Mexico Molecular Biology Initiative	Establish a regional laboratory that focuses on providing enterprise-level, high-throughput molecular biological analytical services to support southeast region environmental management programs. The laboratory would serve as a Center of Excellence, regional resource, and collaborative partnership/focal point for federal, state, and local governments, academic institutions, and the private sector. This project would offset reductions in employment owing to the Deepwater Horizon oil spill, reduce the costs associated with processing environmental Samples to support restoration and resource management, and serve as a center of advanced technologies in the region. Molecular biology (which involves such areas as Environmental DNA, RNA:DNA ratios, mitochondrial DNA for close kin analyses, DNA barcoding for identifying species, stomach contents, invasive detections, etc.) has become a mature and important transformational technology that is underutilized in fisheries and the southeast. These techniques can help streamline species identifications, reveal the actual species a given animal has consumed, assess the physiological condition of an organism, estimate how many females contributed to a given year class and perhaps what the population size is. They can allow us to monitor changes in diversity, shifts on gene frequencies arising from climate-drive selection, and provide better information on just what lives in the Gulf ecosystem (i.e., we don't know all the vertebrates that occur in the Gulf, let alone the inverts). These products are the core information leeds required for Ecosystem Based Fisheries Management, the development of fod webs and useful ecosystem models, and detecting the impacts from accidents and climate change. This information would enable much more advanced approaches to restoration, monitoring, and ecosystem status. The primary objective of this project is to establish a regional capability – a dedicated laboratory - similar to that provided by the Canadian Centre for DNA Barcoding. The projec		\$50,000,000
	<ol> <li>achieving cost reduction and better data for monitoring programs; and</li> <li>training to move the southeast region to the forefront of applied environmental molecular biology in the United States.</li> </ol>		

Agency/Entity/ Person	Project Title	Project Description/ Summary	Project Location	Estimated/Proposed Project Cost
	Developing innovative soundscape metrics for tracking the health of deep-sea coral communities in the Gulf of Mexico	The Deepwater Horizon spill event was responsible for changes at all levels of the Gulf of Mexico large marine ecosystem, leading to shifting baselines within these environments. The short-term impact of the spill on deep-sea coral (DSC) habitats has been well documented. However, uncertainty remains regarding the long-term dynamics and ultimate recovery of populations and communities. Establishing the baseline health DSC remains a primary goal, and the appropriate tools used to quantify health continue to be developed. DSC that were impacted by the spill are slow growing, with some estimated to be > 500 years old, and require long time scales for recovery. Understanding the response of DSC and associates to disturbance is necessary to successfully develop restoration efforts that will assist in the ecological recovery of the Gulf. Moreover, there is an immediate need for innovative tools to rapidly asses future impacts. DSC are remote, difficult to sample, and require long-term coral reef environments is the characterization of reef soundscapes. Reef organisms create sounds, which can indicate the presence of particular taxa and of specific biological processes (e.g., spawning, foraging behavior). Linkages among sound, coral cover/species richness and fish assemblages have been observed for shallow reefs, where the diversity of infer community biodiversity. Soundscape measurements and acoustic diversity indices of DSC habitats do not exist. Monitoring the soundscape produced in healthy and impacted coral habitats in concert with visual surveys of the benthic community is project will combine visual observations, acoustic indices, which be obtentient temporal and spatial scales. This project will combine visual observations, acoustic indices, which estimate and evelop acoustic indices the health, recovery, and reakine coral used is the first time. Research will focus on the deep-sea coral reefs formed by Lophelia pertus (400-600 m), and the coral gardens formed primarily by Paramuricea biscaya (> 1000m). Lophel		\$5,500,000
	Documenting temporal change in deep-sea coral sediment community structure and function in order to track long-term responses to natural and anthropogenic disturbance and inform future restoration activities	Benthic fauna provide essential ecosystem services, including nutrient cycling, biomass production, and sediment bioturbation, and a loss of benthic biodiversity has been correlated with an exponential decline in ecosystem services. Sediment macro- and meiofauna (infauna) represent important indicators of natural and anthropogenic disturbance primarily due to their sedentary lifestyle and their rapid response to change; thus, examining these communities has proven useful in impact assessments of coastal and deep-sea communities. For example, in the wake of the DWH oil spill, immediate impacts were detected in benthic communities including sediments adjacent to deep-sea corals. Annual collections of sediment adjacent to the impacted corals are tracking changes in these communities with time since the spill (2010-2016). While long-term impacts to these habitats are unknown, recovery rates are predicted to be slow with DWH derived contaminats remaining in biologically active sediments for many years. Coral-associated sediments contain benthic communities that differ from other soft sediments in the GoM, and thus recovery trajectories at these locations may differ as well, making regional generalizations inaccurate. Without the knowledge of the natural trajectory for recovery of communities, we will be unable to assess infaunal abundance, diversity, evenness, and composition in ecosystems affected by different stressors. Sediment also will be processed for total organic carbon and nitrogen, hydrocarbon and metal concentrations, particle size analyses and redox conditions. Similarities and differences in benthic communities that differences among coral sites. RELATE and DISTLM multivariate statistics will be used to analyze and model the relationship between the infaunal assemblage data and the environmental variables. This work will provide traditional taxonomic data that is comparable to existing datasets available at impacted and non-impacted deep-sea coral sites, and regionally for northerm GoM soft-sediments, o		\$10,000,000
	Constraining the oceanographic conditions and food supply at deep- sea coral habitats	Deep-sea environments and the Mississippi River watershed are physically, chemically, and biologically linked. Whether changes to the Mississippi River watershed will lead to improved health of downstream deep-sea ecosystems is unknown and requires long-term monitoring. This study will provide a unique and future-focused approach to assessing the recovery and restoration of impacted deep-sea ecosystems is unknown and requires long-term monitoring. This study will provide a unique and future-focused approach to assessing the recovery and restoration of impacted deep-sea coral habitats. Organic input from surface waters (food supply), specific hydrodynamic characteristics (e.g., current regime), and other abiotic factors are believed to limit distribution of these high-density, high diversity communities. Specifically, near-bed currents can inhibit sediment deposition on corals and provide the food that corals need for survival. Changes in phytoplankton production in the upper water column may influence deep-sea coral communities, including survival, growth, and reproduction. This work seeks to understand the environmental baseline conditions necessary for the long-term resilience of deep-sea acoral a sites, including ocean circulation, surface production, organic flux to seafloor, and larval supply. The research will quantify and measure temporal changes in hutfriet dynamics, including variations in quality, quantity, quantity, and source (e.g., whether surface-derived or from seeps). Instrumented moorings, and utilize biomarkers to track changes in nutrient dynamics, including variations in quality, quantity, and source (e.g., whether surface-derived or from seeps). Instruments may be included for achorophyll (CDDM) fluorescence probe providing continuous records of physical properties (e.g., temperature, salinity, DO) for sears of the study. Other instruments may be included for additional costs. The deployment and recorevery of the moorings will follow protocols developed by the PIs for deep-sea sulf sentify.		\$9,000,000

ty/	Project Title	Project Description/ Summary	Project Location	Estimated/Proposed Project Cost
	Develop rapid response techniques and advanced technologies to enable rapid assessment of deep-sea coral community ecology.	Deep-sea sediment fauna (infauna) represent important components of benthic biodiversity, and provide essential ecosystem functions including sediment bioturbation, organic matter decomposition, and energy transfer. However, due to their sedentary lifestyles and low mobility, infauna are vulnerable to disturbance, including hydrocarbon contamination and organic enrichment. Impacts associated with contaminants from the DWH spill resulted in changes in infaunal composition, diversity, and abundance. While these data represent a useful baseline for tracking post-spill changes, the long-term response of these deep-sea communities remains unclear. Sediment community assessments have traditionally used taxonomic methods for identification of fauna and diversity estimation. However, these methods are time intensive. Recent advances in high throughput environmental sequencing have enabled assessment of a wide range of metazoan taxa present in deep-sea sediments using molecular methods. Environmental sequencing has been successfully used to assess biodiversity and genetic connectivity deep-sea and coastal sediment communities and characterize pre- and post-spill beach sites affected by heavy oiling during the DWH spill. Environmental sequencing may elucidate connectivity among GOM habitats, potentially identifying critical habitats for biodiversity maintenance, which is important for successful recovery of impacted communities. Comparison between DNA-based data sets and taxonomic results will provide quantification of infaunal community changes with disturbance, and potentially the identification of new indicator species for future disturbance events. Sediment communital sequencing. Environmental DNA sequencing. Processing and analysis of high-throughput data will be deal will be deal will be useful will be useful will be obtentive by amplification and sequencing the appropriate software tools and bioinformatic workflows. Data collected will represent a combination of high-throughput sequencing methods and traditional t		\$11,000,000
	DWH Long-term Planning Action Analysis: Ocean Use Mapping	Conduct participatory workshops with regional ocean experts to capture community perspectives about ocean space and to create maps of past and current ocean uses across three distinct sectors: non-consumptive, fishing and industrial/military. Develop GIS data, map and analytical products, and web-based interactive viewers to guide NRDA efforts.  Provides critical information about ocean uses to help guide and prioritize future emergency response and cleanup activities in order to minimize impacts and injuries to users. Captures wide range of community perspectives about ocean space (i.e. how it is used, governed and managed) to complement other mapping approaches designed to document physical ocean features/properties (e.g. species distribution, biodiversity indicators, ecosystem health) Provides a more complete baseline of human uses for future oil spill assessments related to lost use compensation and restoration. Provides a unique and comprehensive planning resource to identify, design, prioritize and evaluate restoration projects for the efficient use of recovered funds aimed at replacing lost uses and values. Provides a long-term information resource to inform broader coastal planning and management priorities that take into account current and emerging ocean uses of the ecosystem, including investment in future recreational opportunities. Provides for the first time, a comprehensive linkage between ecosystem features, functions and services and the ocean uses they support. Provides for the first time, a comprehensive inkage between existing ocean uses at risk from spills or response activities. Products: Analytical products illustrating patterns in ocean use, including identification of existing ocean uses at risk from spills or response activities. Sectors:		\$3,000,000
	Socioeconomic impact analysis of potential marine protected area implementation	This project will support socioeconomic analyses necessary to evaluate the impact of the establishment and implementation of proposed or potential marine protected areas in the northern Gulf of Mexico. These include the expansion of the Flower Garden Banks NMS and Mesophotic/Deepwater Habitat Areas of Particular Concern (HAPC).		\$500,000

Agency/Entity/ Person	Project Title	Project Description/ Summary	Project Location	Estimated/Proposed Project Cost
	Broadscale Habitat Mapping and Monitoring of the Northern Gulf of Mexico	Primary objectives are to map and characterize habitats of the U.S. Gulf of Mexico (GOM) from the continental shelf break shoreward to less than 10m depth as well as determining species associations and community structures. Modern technology supported by statistically based ground truthing will be used to supply cost effective determinations of bathymetry and habitat data in U.S. GOM from depths of 500m adepths of 500m and shallower. An estimated 10-15% of U.S. waters will be mapped to 500m depth by strip transacts spaced approximately every 10km throughout the GOM. Little of the GOM has been mapped with enough resolution to accurately locate and quantify the hard/live bottom habitats as well as artificial reefs. Accurate and comprehensive habitat maps are essential for ecosystem-based fisheries management and marine spatial planning. This project intends to expand upon recent efforts to catalog and prioritize mapping in the GOM with at sea determined that injuries to reef fish communities occurred but were not quantified (PDARP 5.5.6.4). Enhanced fishery-independent data collection methods, such as increased spatial and temporal effects for fishery-independent surveys are recommended as part of the Monitoring Plan. It is also noted that "habitat associations. Could improve restoration outcomes" and "information that increases our understanding of densities of organisms in geography over time, ecosystem functioning, and trophic relationships can be used to inform restoration project planning, design, and evaluation". This project intends to bridge gaps in knowledge on the distribution of offshore habitats and their species associations. Community structure information will be critical in expanding ongoing and future fisheries independent surveys to allow for pre- and post-stratification. By refining surveys by habitat, variance will be greatly reduced for indices of abundance and lead to more accurate stock assessments. A suite of advanced remote sensing technologies will be tillized, including towed and AUV m		\$20,000,000
	Open Ocean Deepwater Fauna of the Northern Gulf of Mexico: Assessment of Intermediate Trophic Level Fishes and Invertebrates	The project assesses the relative abundance and distribution of Gulf of Mexico outer-continental shelf and deep ocean fishes and invertebrates; specifically intermediate trophic level fauna (typically mesopelagic species) that constitute the prey base for various species addressed by NOAA/NMFS management objectives (e.g., cetaceans, sea turtles, billfishes, tunas, coastal migratory species, sea birds). The proposed project fills a scientific data gap addressing open-ocean ecosystem modeling for intermediate and high trophic level species; currently there are on-going projects addressing mesotrophic nekton and high trophic level predators (e.g., cetaceans), however, intermediate trophic level species that are the predator/prey link are not research objectives. DWH injury is demonstrated by overlap between the DWH oil spill and intermediate fauna distributions (fishery independent surveys NOAA/NMFS/ Mississippi Laboratories (MSL); http://spo.nmfs.noaa.gov/mfr724/mfr724.pdf). The likelihood of success is high considering MSL has an extensive history of outer-continental shelf and deep ocean faunal assessments (bottom and mid-water trawling), and is well-staffed for scientific, vessel, gear and IT specialists. mid-water trawling for intermediate trophic-level fauna will be conducted both on the continental shelf and in deep ocean and will include, in part, areas with high trophic level species that prey on intermediate trophic level fauna; Bluefin Tuna spawning and large cetacean aggregation areas (B, C, attached chart); the area of DWH surface oiling overlaps the proposed survey area. The annual project satisfies a Restoration objective for sentinel sight monitoring since population dynamics of the intermediate trophic level species. The survey also provides numerous sampling opportunities for trophic level stable isotope analysis and biological tissue sampling related to the residual effects of the DWH oil spill. There are several applicable sections of the PDARP/PEIS Comprehensive Restoration Plan Section 5; of		\$3,401,120
	Improving restoration for highly migratory species in the Gulf of Mexico: applying innovative technologies to inform stock assessment and establish monitoring	Our project will apply innovative molecular technologies to highly migratory species such as tunas and billfishes to 1) fill significant information gaps in stock assessments thus reducing mortality through enhanced management and 2) develop robust monitoring techniques allowing a rigorous application of the MAM approach to the restoration effort. In order to develop a viable restoration process, we must establish baseline data (i.e., indices of abundance) for target species. Restoration actions can then be monitored against these baseline data and adapted as needed. Highly migratory species are inherently difficult to monitor due to their behavior and ecology, thus baseline abundance data for many of these species in the Gulf of Mexico are lacking. As an alternative to fishery dependent data, multi-year surveys of ichthyoplankton abundance can be used to track temporal changes in adult biomass. We propose to implement innovative molecular techniques in order to identify larvae of highly migratory species (i.e., tunas and billfishes) and develop larval indices for the Gulf of Mexico. We will process older (1982 to 2008) formalin preserved SEAMAP samples by implementing and expanding upon methods that were developed by the Alaska Fisheries Science Center's Auke Bay Laboratory. To process more recent (2009 to present) ethanol preserved SEAMAP samples, we will use high resolution melting analysis (HRMA) combined with a fast, minimally invasive DNA isolation protocol. The application of these innovative molecular techniques to process existing samples is a cost-effective way to develop fishery independent indices of abundance for several highly migratory species, providing an efficient alternative to costly surveys of adult fishes. This project will also serve as an investment in the improvement of future processing. This project will also have direct applications to the restoration. By developing novel larval indices, this project will also nerve assessed. This project will also alwa assessments, and it will creat		\$5,000,000

Agency/Entity/ Person	Project Title	Project Description/ Summary	Project Location	Estimated/Proposed Project Cost
	Life history, trophic dynamics, habitat utilization, trends in abundance, discards and bycatch reduction of large pelagic fishes in the northern Gulf of Mexico	We propose a comprehensive sampling program for highly migratory species (tunas and billfish) and large pelagic species (mackerel and dolphin fish). Sampling would include a fishery- independent monitoring survey, at-sea observer commercial sampling and dock side/tournament recreational sampling. Two 45-day pelagic longline cruises will be conducted in the northerm Gulf of Mexico during the spring and fall of each year. The sampling universe will be defined as waters extending from the 200 m isobath to the furthest extent of the EEZ. Fifteen days of survey operations will be conducted in each of three regions biannually. A stratified random sampling design will be employed based on factors known to cause the patchy distribution of pelagic fishes (e.g., areas of localized high primary productivity and ephemeral oceanographic features). Up to four longline sets will be conducted each day for a total of 40 stations per region or 120 stations per cruise. Data collected during surveys will be used to assess trends in abundance, hook selectivity, effects of soak time/temperature/depth on mortality rates, movement patterns, abiotic factors driving distribution and abundance, species assemblages, relative abundance and habitat preferences. Biological samples will be taken for age and growth studies, otolith micro-constituent analysis, reproductive studies, diet/trophic studies and genetic analysis. Additionally, we will deploy 100 pop up satellite tags on selected species each year to further examine movement patterns, residency times and habitat use of pelagic fishes. There is currently no fisheries independent data to monitor trends in abundance of pelagic fishes. This study would provide these much-needed data and allow for enhanced monitoring of recovery rates of pelagic fishes. Deliverables include indices of abundance, identification of fishing related sources of impacted swill help monitor reductions in bycatch and assist in the recovery rates of impacted populations. Identification of habitat (e.g. spawning gro		\$35,000,000
	Benthic Invertebrate Community Response and Recovery Rates following Barrier Shoreline Restoration Projects in northern Gulf of Mexico and Potential Impacts to the Habitats of the Threatened Piping Plover ( <i>Charadrius</i> <i>melodus</i> ) and Other	The proposed study would address the RESTORE objective to replenish and protect living coastal and marine resources in the nearshore habitats. Barrier islands provide nesting, foraging, and resting habitat for migratory shorebirds, including two federally listed species (Piping Plover, Red Knot) and numerous additional species of concern. Intertidal benthic invertebrates represent critical and long-term effects of sediment placement on intertidal invertebrate communities and, in turn, the migratory birds that rely on those communities are not known and thus a cause for concern. There is a current need to understand the factors affecting recolonization by intertidal invertebrate populations and the response by shorebirds following barrier island beach enhancement activities. Understanding the impacts of beach enhancement on the benthic invertebrate prev base, the primary factor limiting migratory shorebird populations, is needed to determine appropriate avoidance, minimization, and mitigation practices. Abundance and composition of benthic invertebrate communities are influenced by numerous environmental factors including microalgae and other food resources, sediment grain size, salinity, and total organic content, all of which may be affected by beach enhancement activities. Sediment placement may negatively affect benthic invertebrate community structure, and by increasing sediment compacting beach to invertebrate at community structure, and by increasing sediment compacting boreation, which may lead to invertebrate population declines. Published data suggest that recovery of benthic invertebrates may take 6-24 months, or longer, following beach enhancement. Factors affecting benthic invertebrate population recovery, however, likely depend on the sources of app lied sediments, and invertebrate taxa-specific dispersal, reproduction, and recolonization potential. To evaluate relationships among berthic invertebrates (e.g., sediment particle size) in the context of beach enhancement. Factors affecting benthic inv	Plaquemines Parish, Matagorda County, Galveston County, Chambers County, Terrebonne Parish	\$1,470,000
	Establish additional deep- water coral sentinel species and use as: part of a gulf-wide monitoring network, to monitor coral health in protected areas, or to monitor direct coral transplant projects, and/or as tools to detect and quanti	In the aftermath of the DWH spill, several communities of deep-water corals were discovered that had been impacted by the spill. Initial identification and quantification of the impact was difficult because of the lack of background data on undisturbed deep coral communities. Predicting recovery is also hampered by the lack of data on normal deep-water coral recovery patterns and rates. However, an intensive effort aimed primarily at two Paramuricea species has proven the efficacy of using high resolution imaging techniques to document and quantify both impact and recovery of cotcorats with this type of growth form. Planar octocorals (including the taxa Calcaxonia, and Scleraxonia in particular) are excellent seminel organisms because their morphology allows quantification of impact, they are normally very long lived, their skeleton is normally completely covered with living tissue, their exposed tissues interact directly with epibenthic water for their nutrition and respiratory needs, and since they are attached, damaged of killed colonies remain in place providing a record of deleterious impact that can persist after the affecting agent has dissipated or if no residue is left on the seafloor. The research following the DWH spill, particularly the data from non-impacted communities, has provided sufficient baseline data to establish Paramuricea basecay and Paramuricea species are only present between about 1000 and 1800 m depth. We propose to expand the use of these types of corals to include additional robust sentinel species and monitor other depths and regions of the GoM. In addition to providing robust sentinels for anthropogenic impact at the specific locations chosen for monitoring, this effort will endow find respect to allow immediate work, and the frequency of monitoring. Discovery of a new site, including on the number of new sites established, their depths, whether they are currently well enough known to allow immediate work, and the frequency of monitoring. Discovery of a new site, including confir		\$4,000,000

Agency/Entity/ Person	Project Title	Project Description/ Summary	Project Location	Estimated/Proposed Project Cost
	Integrative Data Infrastructure for Gulf of Mexico Mesophotic and Deep-Benthic Habitat Assessment and Restoration	OBJECTIVES: • Build, enhance, and expand upon existing federal data management infrastructure for mapping, video analysis, and habitat suitability modeling of deep-sea corals to better support understanding and restoration of mesophotic and deep-benthic biogenic habitats. • Support the collection and analysis of new information from Gulf restoration studies and provide tools to guide and help coordinate deepwater surveys and restoration efforts. RATIONALE: Mesophotic and deep-sea coral habitats represent rare, valuable, and vulnerable communities in the Gulf of Mexico. Both mesophotic (50-150 m) and dep-sea coral (1500-1800 m) habitats were damaged during the DWH oil spill and will be a focus of restoration activities. NOAA's Deep Sea Coral Research & Technology Program is Congressionally-mandated inter-alia to: identify existing research on, and known locations of, deep sea corals; map locations of deep sea corals; conduct research on deep- sea corals, including survey techniques. The program works across NOAA Line Offices to implement studies and has developed a national database of deep-sea corals and sponges and an on-line map portal (https://deepseacoraldata.noaa.gov/). The proposed activities support both objectives of the PDARP through data analysis, advanced habitat suitability modeling, and management of relevant data: (1) Protect and manage mesophotic and deep benthic coral communities – The first priority is to understand the current or potential distribution of these communities. (2) Place hard activities are most likely to succeed. KEY ACTIONS AND DELIVERABLES: • Establish a Gulf of Mexico Mesophotic and Deep-Benthic Analysis & Data Management Team – Initial focus on Corals and Sponges and associated environmental data layers • Build capacity and supportin g data management framework for image & video analysis of new and pre-existing benthic surveys – (including image capture, analysis, and display of density, diversity, presence and absence measures for mesophotic and deep-sea corals and sponges -		\$10,000,000
	Restoration of Gulf of Mexico pelagic and broad scale fisheries: addressing movement ecology data needs	This project will use multiple tracking technologies, as well as the Integrated Tracking of Aquatic Animals in the Gulf of Mexico network (iTAG-n) and research group (iTAG-r) to collect important data, difficult or impossible to assess with traditional capture-based methods. The focal species will be: yellowfin tuna (Thunnus albacares), greater amberjack (Seriola dumerili), cobia (Rachycentron canadum), red drum (Sciaenops oscellatus), gag grouper (Mycteroperca microlepis) and red snapper (Lutjanus campechanus). The DWH oil spill occurred in the northern GoM during the spring and summer of 2010, which would overlap in space and time with either the spawning or early life stages of these species. This is of special concern with water column pelagic spawners, as where and when they reproduce (i.e., spawn) and consequent dispersal dynamics affect offspring survival in ways not seen in most terrestrial species. In addition, larval cardiotoxicity is documented for several of these species, resulting in heart-related abnormalities that could impact long-term stock productivity, especially in stocks already highly impacted by fishing and anthropogenic stressors. All focal species include: (1) yellowfin tuna landings are decreasing land deepwater oil rigs may change natural migratory behavior and spawning site selection and consequently reproductive success; (2) the greater amberjack stock is overfished and not rebuilding as expected, and there is a need to better understand how artificial reefs affect spawning site selection and fidelity; (3) the recent cobia stock assessment was inconclusive due an incomplete understanding of stock structure and connectivity and fishermen are expressing concern at low catch levels; (4) red drum were affected locally by the oil spill demonstrating anemia and presumed decreased fitness and impaired reproduction but we do not have the needed understanding of spawning migrations and connectivity to assess how this would impact the Gulffwide stock; and (5) both gag grouper and red snapper		\$5,000,000
	Establishing and monitoring sentinel sites for Gulf of Mexico Coralline Mesophotic and Deep Benthic Communities	Establishing and monitoring sentinel sites is an important Restore Act objective related to assessing long-term effects of the BP oil spill. With regards to Open Ocean Restoration objectives, coralline mesophotic and deep benthic habitats are essential fish habitats for sustaining population vigor for numerous NOAA management species (e.g., groupers and snappers) and those habitats have been identified as principle objectives for the Open Ocean Restoration. Establishing long-term sentinel sites will be based on locations for past study sites (e.g., NOAA FRV OKEANOS EXPLORER projects, RV FALKOR Streich et al. 2017, Kahng et al. 2010, Silva et al. 2016) and from sites assessed during NOAA/NMFS/SEFSC reef fish surveys (video footage, bottom mapping, species diversity). Sentinel sites will be located along the entire Gulf of Mexico outer continental shelf/slope and based on proximity to the BP oil spill location (flanking sites) and the distribution of known coralline deep benthic habitats (areas with more coralline habitat will be proportionally allocated more study sites; also based on sea day allocations). A Remotely Operated Vehicle (ROV) will be used to visually assess habitat characteristics; when possible established abundance assessment methods will be used (e.g., fish MinCount, NOAA/NMFS/SEFSC/Mississippi Laboratories Reef Fish Unit). Past studies that utilized ROVs (e.g., Streich et al. 2017) have established important experimental protocols applicable to the sentinel site proposal. Utilizing a ROV has several advantage; broader areal coverage, no habitat damage, articulating robotic clamps for collecting sessile fauna, accessory components provide detailed fine-scale mapping. The proposed project provides an assessment metric for BP oil spill recovery and future episodic events. Project supports PEIS Comprehensive Restoration Plan Section 5. Restoring Natural Resources; 5.5; Alternative A: Comprehensive Integrated Ecosystem Restoration (Preferred Alternat ive; p 5-20); 5.5.2; Restoration Type: Wetlands,		\$3,712,840

Agency/Entity/ Person	Project Title	Project Description/ Summary	Project Location	Estimated/Proposed Project Cost
	Ecosystem restoration by decreasing gulf menhaden catch and effort	The Gulf menhaden is forage for a wide diversity of fish, bird, and marine mammal populations that inhabit the Gulf of Mexico, its estuaries, wetlands and tributaries. Annually, the purse seine fishery targeting this species removes about 1 billion pounds (450,000 metric tons, mt) of living biomass from the ecosystem. While that biomass is dominated by gulf menhaden, substantial quantities of commercially-, recreationally-, and ecologically important species are also extracted as bycatch. In addition, deleterious fishery interactions with protected species occur, such as with bottlenose dolphin and sea turtles. Hundreds of billions of larval menhaden (and relatives) were likely killed as a result of the DWH oil spill (PDARP 2017). This project seeks to produce ecosystem benefits via a short-term, voluntary, company-specific quota program for a specified period. Proposed is "purchase" of the fleet's future expected annual landings beyond 300,000 metric tons for a 5-yr period, which would represent about a 33% decrease in pre-oil spill (i.e., 2005-2009) landings. This initial offer would total \$75M for: (1) the two menhaden reduction companies to hold themselves to a 5-yr voluntary total allowable catch (TAC) of 300,000 metric tons; and (2) development and implementation of a multi-species/fishery monitoring and assessment program with which to quantify impacts. Compensation would be allocated between the two companies (Omega Protein and Daybrook) based on their 2005-2009 landings. The compensation would add significant profits to current operations, as the companies would not have operating costs for that portion of the "landings" beyond the 300,000 mt TAC. Given the diversity of living resources and fisheries that are predicted to benefit, and the magnitude of those benefits, this action may be a viable, cost-effective and potentially transformative opportunity to implement ecosystem restoration in the Gulf of Mexico. Project benefits include (1) restoring the eco system-level prey base for multiple injured tax		\$75,000,000
	Developing a standardized monitoring plan for deep coral communities	Conducting research and restoration in deep coral communities (ranging in depth from 50-2000 m) is costly and difficult. NCCOS proposes to implement its expertise in developing pre and post restoration monitoring programs and partner with funded agencies to conduct restoration in the Gulf of Mexico. NCCOS will leverage its current activities with the RESTORE Council by developing best practices and synthesizing information from all monitoring programs in the Gulf of Mexico as well as capitalize on research being conducted for the RESTORE Science Program, which is sponsored by NCCOS.		\$500,000
	Supporting Protection and Management of Deep Benthic Communities by Understanding Coral Population Connectivity	This project addresses the fundamental question: To what degree are populations of deepwater corals connected throughout the Gulf of Mexico? With continued anthropogenic threats, there is an urgent need to make decisions that will lead to the effective management and conservation of vulnerable marine ecosystems. In the Gulf of Mexico (GoM) deepwater corals play a foundational role by generating habitat for diverse and abundant invertebrate and fish communities, including refuge, foraging and breeding grounds for commercially valuable fisheries. As such, the GoM Fishery Management Council is currently designating some of these sites as Habitat Areas of Particular Concern and the Flower Garden Banks NMS has proposed an expansion to encompass additional deepwater coral sites. These management activities align well with restoration goals: The establishment and management of protected areas is one of the key restoration approaches for deep benthic communities inpacted by human disturbances (PDARP, 2016). To help guide management activities, this project aims to address crucial gaps in our understanding of population connectivity patterns in habitat-forming deepwater corals in the GoM, including species directly impacted by the Deepwater Horizon oil spill. Knowledge of the factors that promote or impede the connectivity of discrete deepwater bonthic communities is essential to ensure their resilience and sustainability. The most effective way to estimate connectivity patterns in deepwater coral species through the integration of ROV field sampling and state-of-the-art population genomic appreaches, which reveal patterns of dispersal in virtually any species. The project objectives are to: 1) Define spatial scales of coral population genetic structure; 2) Infer the relative rate and directionality of genetic exchange among coral populations in statu-are population genomic analyses. This project would quantify population and conservation initiatives to ensure recovery of degraded deepwater benthic communities. A hardfu		
	Exploratory cruises to locate new sites of deep- sea coral abundance	Paramuricea biscaya is a deep-sea octocoral that has a broad distribution. It was the most common species among those that showed clear impacts from the Deepwater Horizon oil spill. The first deepwater coral site to show these impacts was found in lease block Mississippi Canyon 294 in November 2010. Since then, 3 more sites were found to be impacted, with damage documented to those populations to varying degrees. During the search for these communities, other P. biscaya populations were discovered. Most of the sites in the immediate vicinity (< 25 nautical miles) of the Deepwater Horizon contained relatively small populations of P. biscaya, on the order of 100 colonies or less. A larger population sto beserved in 2009 along the northern end of the Florida Escarpment, just to the south of the opening to the DeSoto Canyon, and then was further explored in subsequent cruises. One other populations and restore their ecosystem function, or conduct compensatory restoration in the form of protections for significant existing and healthy populations, a more complete assessment of the existing population structure of this species in the Gulf of Mexico. In this proposal, we describe a plan to discover additional P. biscaya sites and to assess the size and population structure at these locations. There are two ways to predict new sites of P. biscaya populations, through predictive habitat suitability will be used to select the deep-sea coral sites known so far from the Gulf. Once sites are selected, two cruises will be carried out to ground-truth these locations. First, we will conduct preliminary surveys using the AUV Sentry on a cruise of approximately 30 days. Targets will be selected for high-resolution (< 50 m on a side), then the entire area will be photographed with overlapping inhes and images. If it is a small area (< 50 m on a side), then the entire area will be photographed with overlapping photos to ensure complete coverage of the target. All of photos will be analyzed and any visible coral colonies will be sc	I	\$15,000,000

Agency/Entity/ Person	Project Title	Project Description/ Summary	Project Location	Estimated/Proposed Project Cost
	Fragmentation and transplantation of deep- sea corals	This proposal describes the most direct form of restoration for deep-sea corals, fragmentation and transplantation of coral colonies. There were four impacted sites, with approximately 300 coral colonies affected by the spill. It would take a large effort to replace all of these colonies directly, and since this has never been attempted before in the deep sea, a pilot study is required to see if this method will be an effective strategy. The pilot study will be conducted to ensure that the result of this project is a net gain of coral structure rather than a loss due to smaller colony sizes and increased mortality. Initially, two different large populations will be targeted as a source of the corals. One branch will be trimmed from each of six large colonies using custom coral cutters on an ROV manipulator and transported to the surface in insulated bioboxes. Source colonies will be marked with a physical marker and will be carefully imaged before and after sampling. From previous work, we know that careful sampling of branches from P. biscaya does not harm the source colony, but we will monitor these colonies to document our impact. On the surface, the base of the fragments will be placed inside a small length of tubing and this will be mounted on a larger platform for deployment. There are two options – either onto a rack that can be easily mounted on the artificial substrates (if this restoration strategy is also selected), or onto a larger concrete block that cas still be picked up and deployed from an ROV. Three of the colonies will be placed at the other collection site (reciprocal transplant design). Large physical markers will be placed along with them so they are easily relocated. Transplanted colonies will be monitored using up-close imagery during annual ROV cruises to evaluate their progress. These cruises will be planned and carried out in collaboration with other restoration projects in order to maximize the efficiency of these operations. Costs include annual ROV cruises to evaluate the progress		\$15,000,000
	Direct Restoration of Deep-Sea Coral Habitats with Artificial Substrates	Deep-sea corals provide a number of ecosystem services for the Gulf of Mexico and are inexorably linked to the broader Gulf ecosystem. They provide habitat for a diverse community, including shelter from predators and breeding grounds for mobile fish and squid species. They are also responsible for significant amounts of carbon sequestration and the remineralization of nutrients. These nutrients can then be upwelled into the surface waters, or transferred via interactions with diel vertical migrators, and fuel the productivity of offshore planktonic communities. Therefore, the loss of deep-sea corals can have repercussions for the entire Gulf of Mexico large marine ecosystem. There were four primary sites of impact to the deep-sea corals of the Gulf of Mexico. These are found within a radius of approximately 25 km from the Deepwater Horizon, and are dominated by the octocoral species, Paramuricea biscaya. Direct restoration of these communities would be the most rapid and effective way to replace their ecosystem function and services. Placement of appropriate substrata for the establishment of new populations in pathways of connectivity would be an effective means to achieve these restoration goals. Deep-sea octocorals rely on hard substrata with sufficient biofilms for settlement and successful metamorphosis. Hard substrata that have been colonized by deep-sea corals in the area include natural authigenic carbonates, shipwrecks, and oil drilling infrastructure. The most significant populations of P. biscaya are found on near-vertical carbonate and granite substrata. The best strategy for placement of artificial substrata would be to mimic the habitat where the most abundant known populations are present. Therefore, we propose to use structures similar to the concrete "reef balls" that have been successfully employed for coral restoration in shallow waters. These are spherical, reinforced concrete structures with these placed in tems, similar in appearance to a a large whiffe ball. These would be placed in area		\$20,000,000
	Restore Gulf of Mexico Ecosystem Injuries by Protecting Open Ocean Habitat	The Deepwater Horizon oil spill was the largest man-made disaster ever and will have long-lasting impacts on the Gulf of Mexico ecosystem, including marine mammals, sea turtles, and pelagic and benthic fish and invertebrates. Large-scale ecosystem impacts require large-scale restoration efforts. The most effective method for improving damaged ecosystems is by setting aside and protecting habitat from anthropogenic impacts. This restoration idea is to set aside large (thousands of square kilometer) regions in the Gulf of Mexico to protect and enhance recovery of all impacted taxa by protecting the ecosystem from all anthropogenic activities, for example by creating marine protected areas or similar habitat protections. Priority habitats to protect might include the only known Bryde's whale habitat of the northeastern Gulf of Mexico, the productive foraging habitat of sperm whales near the Mississippi Canyon, the potential calving habitat of sperm whales off the Dry Tortugas, expanding the area of the reef ecosystem habitat protections of the Flower Garden Banks sanctuary, or creating similar habitat protections for deep coral reefs throughout the northern Gulf of Mexico. Ecosystem damage at never-before-seen spatial scales requires ecosystem protection at similarly large scales and must be included as part of the restoration projects to encourage ecosystem recovery.		\$10,000,000
	Temporal dynamics of eukaryotic plankton diversity at northern GOM deep benthic coral communities	The Deepwater Horizon oil spill in 2010 caused injury to the entire ecosystem in the northern Gulf of Mexico. Despite playing important ecological roles, the small (less than 2 mm), cryptic eukaryotic species that make up the plankton remain a poorly documented component of marine ecosystems (Leray & Knowlton 2016), especially in the deep Gulf of Mexico (GOM). Long-term time-series datasets have shown that plankton are sensitive indicators of environmental change, often having a non-linear response that can amplify otherwise subtle environmental disturbances (Hays et al., 2005). As such, establishment of biological baselines are necessary in order to quantify changes in biodiversity over time and to predict the impacts community shifts may have on sensitive deep benthic communities. In the last decade, metabarcoding and high-throughput sequencing (HTS) have radically improved our understanding of microscopic eukaryotic diversity, including unicellular and small multicellular species- groups that have been challenging for taxonomists due to lack of diagnostic features and an inability to be cultured. Importantly, such approaches have been used to document environmental impacts to shallow-water benthic landers, and use metabarcoding techniques and high throughput sequencing (HTS) to characterize biodiversity, to assess deep sea coral larval supply, and to identify key planktonic contributors to carbon export from surface waters that sustain sensitive benthic communities. Environmental DNA will be screened for target select GOM eukaryotic plankton (e.g. protists, foraminiferans, zooplankton, coral larva, fishes), using taxon-selective amplicon libraries and HTS sequencing (IIIumina) following molecular methods utilized in the TaraOceans project (DeVargas et al., 2015 and/or T homsen et al., 2012). Amplicon libraries will also be created for several mitochondrial genes that are species for both visual species identifications and metabarcoding. Additionally, repeated plankton, comparable sequence data will be genera		\$5,121,868

Agency/Entity/ Person	Project Title	Project Description/ Summary	Project Location	Estimated/Proposed Project Cost
	Restoring the offshore, open ocean seagrass beds of the Chandeleur Islands	Seagrasses are variably and sometimes negatively affected by exposure to oil, likely depending on the duration and directness of the exposure (Fonseca et al. 2017). During the DWH event, the offshore seagrass beds of the Chandeleur Islands were subjected to extensive and direct oiling that resulted in over 100 acres of probable seagrass loss (Kenworthy et al. 2017). Those losses, coupled with ongoing instability of the Chandeleur Islands (Handley et al. 2007) and attempts at stabilization (http://www.mississippiriverdelta.org/files/2015/11/Chandeleur-Isl-Post-berm-Rpt-UNO_Apr_27_2015v3_withApendix-FINAL.pdf), albeit short-lived, provide an opportunity to test new technology that has been developed and applied for the creation of seagrass habitat in wave-dominated environments in order to provide longer-lasting resource stability. Here, we propose to install specially engineered, free-standing wave attenuation devices designed for high wave environments and maintaining vertical position (i.e., not dependent on supporting seafloor) to provide a lasting nucleus of physical stability, especially on southerm on portions of the Chandeleur Island chain where oiling impacts to seagrasse occurred. Using previous and ongoing assessments of both island stability (e.g., Thomson et al. 2010) and seagrass dynamics and open ocean wave modeling, we will emulate an approach utilized in North Carolina where we placed a large break in a dynamic and patchy seagrass environment to create wave attenuation and foster seagrass bed coalescence and stability, sand accretion, and marsh and beach formation. By combining this novel technology with the strong foundation of information regarding the status and dynamics of the Chandeleur Island chain, we will select appropriate, replicate areas for application of the permanent shoreline stabilization structure and design appropriate assessment and on to her other design appropriate assessment and to the creation and packing wave attenuation structures. Creation of new, stable seagrass acreage	Plaquemines, Saint Bernard	\$3,500,000
	Adaptive management for sustainable fisheries and ecosystem restoration in the Gulf of Mexico.	Conventional single-species stock assessments determine if a fish stock is experiencing excessive fishing mortality (known as overfishing), if the stock has been reduced to low abundance (known as overfished), and forecast a sustainable fishing mortality rate. A sustainable harvest policy is prescribed by combining this rate with a forecast of fish abundance. However, projections from single-species assessments may not adequately capture uncertainty when, for instance, targeted species are co-caught by fishing gear and interact strongly, as in a reef fish assemblage. These shortcomings may be significant impediments to effective management of depleted and recovering stocks. In order to improve management decisions targeting long-term sustainability of ecosystems and fisheries in the Gulf of Mexico, we propose to develop decision support tools that are rooted in decision theory: structured decision making (SDM) and adaptive resource management (ARM) in particular. SDM (note that ARM is a special case of SDM for dynamic decisions, with scientific uncertainty) includes at least five components: management objectives, potential management actions, model of system behavior (which project consequences of management actions on the system), a monitoring program to monitor the system state and finally an optimization method to identify decision that are optimal relative to the management objectives (e.g., Martin et al. 2011). We propose a SDM/ARM framework to assist managers with identification of optimal harvest policies that balance competing management objectives (socio-economic, ecological sustainability and impact one ecosystems). We will consider multiple fish populations; specifically we intend to focus on the grouper-snapper complex. The SDM tools will be developed as extensions to stock synthesis models (Methot and Wetzel 2013), thereby integrating the SDM tools with the stock assessment and inheriting the same data uncertainties and population dynamics. We will also inform data collection programs and may help		\$1,800,000
	Gulf of Mexico Open Ocean Trophic Ecology Program	The objective of this project is to examine in detail the trophic connections of fishes, cephalopods, and crustaceans (nekton, collectively) inhabiting the epi-, meso-, and bathypelagic regions of the GoM using stable isotope, fatty acid and metabarcoding analyses. The specific goal of this study is to use natural dietary tracers and metabarcoding analysis to examine the trophic ecology of meso- and bathypelagic nekton and to elucidate vertical food web structure (to to 1500 m depth) patterns in order to quantify trophic connectivity in the northerm GoM. Stable isotope, fatty acid, and metabarcoding analyses have been used successfully to examine food web structure in many systems. In this study samples collected during previous sampling efforts (NRDA Offshore Sampling and Analysis Program and DEEPEND, www.deependconsortium.org) as well as proposed sampling efforts (please see Gulf of Mexico Deep Water Column Monitoring Program project suggestion) will be analyzed for stable isotopes of carbon ( $\delta$ 13C) and nitrogen ( $\delta$ 15N) to evaluate food web structure, examine flow of organic matter and determine trophic relationships of target organisms collected through previous stomach content or stable isotope analyses. Because gut contents of many deep-sea taxa are difficult to due to mastication, metabarcoding, which allows for the identification of prev taxa by extracting species-specific DNA sequences, will be used to identify stomach contents of deep-sea crustaceans and cephalopods. Additionally, we propose to incorporate tissue analyses from upper level predators (large fishes, sharks, mammals) already collected in the GoM from colleagues over a similar spatial and temporal period. Bayesian mixing models (e.g., mixSIAR) designed for stable isotope and fatty acid data will be used to estimate prev contributions to predators. All trophic analyses will be focused on key "model species" which will include both vertically migratory and non-migratory fish and invertebrate species with multiple feeding strategies. By exam		\$475,000

Agency/Entity/ Person	Project Title	Project Description/ Summary	Project Location	Estimated/Proposed Project Cost
	Genetic and chemical indicators of population health, recovery, and resilience in the Gulf of Mexico	The primary goal of this project idea is to continue monitoring population health of water column fish and invertebrate communities from the open ocean (0-1500 m) on both short (generational) and long (evolutionary) timescales, using genetic and analytical chemical methods. This information is critical for understanding the recovery, resilience and long-term consequences of the DWHOS on key deep-pelagic species. Genetic diversity is often used as a proxy to measure population health. This measurement is intimately tied to an organism's ability to survive and adapt to a changing environment. Genetic diversity can be reduced by rapid declines in population sizes following a major disturbance event. Low genetic diversity has severe consequences within a population, such as increased extinction risks and reduced recovery rates. A second metric often used to infer population, and ultimately teosystem, health is "population connectivity," or the amount of genetic information shared and/or exchanged between populations. For this reason, determining how genetic diversity is shared and exchanged within and across the GoM has huge implications for the recovery and resilience of a species and the ecosystem. Alongside estimates of genetic diversity and connectivity, chemical analyses of deep-pelagic fauna can be measured to assess the persistence of oil-derived hydrocarbons in the environment and their potential impacts on the community. Within crude oil mixtures, PAHs (polycyclic aromatic hydrocarbons) are highly soluble in organisms via ingestion and/or absorption through the skin. We propose conducting a robust ten-year time series analysis that characterizes changes in genetic diversity from 2011-16, suggesting possible species' recovery following the DWHOS 2) GoM populations have unique genetic diversity, suggesting possible "oil" resistance 3) genetic diversity from 2011-16, suggesting possible species' recovery following the DWHOS 2) GoM populations have unique genetic diversity, suggesting possible follor-term stab		\$2,400,000
	Gulf of Mexico Deep Water Column Monitoring Program	The Deepwater Horizon Oil Spill (DWHOS) highlighted the lack of baseline data for deep-ocean ecosystems in the Gulf of Mexico (GoM). Of the GoM open ocean habitats, the deep water column is by far the largest affected by the DWHOS. Long-term monitoring of the diversity and abundance of the pelagic fauna (0-1500 m) of the open GoM, including oceanic fish larvae and the microbial flora, is essential for evaluating impacts of natural and anthropogenic events. We propose multi-year expansion of knowledge as a restoration tool. "Research as restoration" is an approach with precedence, enacted after the Exxon Valdez oil spill and pursued subsequent to the DWHOS event. A 3-year (to start) sampling and analysis project that follows the methods developed during an intensive NOAA NRDA program in 2010-11 (ONSAP) and continued during 2015-2017 (DEEPEND Consortium) is envisioned. Analyses of these time series have revealed that the abundance of pelagic fishes decreased nearly an order of magnitude between 2011 and 2016. This substantial change was not obvious shortly after the spill and supports the importance of a long-term approach. Time-series investigations are known to be critical for assessment of ecosystem variability and recovery. We propose an integrated program that includes discrete-depth sampling and water collections simultaneously with acoustical sensing. With respect to surveys of economically important fishes (e.g., billfishes, tunas, dolphinfishes, swordfish), continuation of a long-term epipelagic survey of ichthyoplankton conducted during the primary spawning periods of many taxa is essential. Epipelagic and deep pelagic surveys can be merged logistically and provide insight on the vertical coupling of pelagic communities found from the surface to >1000 m. Remote sensing information and physical modeling will be used to direct the locations of at-sea sampling. We suggest that identical sampling procedures and gear used in prior surveys be adopted for future monitoring to eliminate methodological bias. In		\$6,900,000
	Regional & Open Ocean Research to Reduce HMS Mortality & Advance Recovery	The Billfish Foundation (TBF) is a science-based, non-profit, charitable (501) (c) (3) organization, based in Ft. Lauderdale, Florida with constituents around the world, including a strong base in Gulf of Mexico states. TBF's priorities include research, education and advocacy for responsible use and conservation of billfish (marin, salifish, spearfish). TBF proposes to use dart tags, a cost- effective tool deployed by volunteer anglers and captains, as a tool for conservation, education and research to increase release of billfish & bluefin. An increasing releases means a reduction in mortality, improvement in data collection that contributes to improving stock assessments of Atlantic martin, salifish and North Atlantic Dulefin tuna. Increasing rucial tag and recapture data in the Gulf of Mexico and the Caribbean Sea will improve stock assessment analyses will support improved improved stock assessment analyses will support improved tag to recover overfished stocks. The Gulf of Mexico and Caribbean Sea should result in higher recapture rates in the Gulf and those deployed in the Gulf should lead to more recaptures along the east coast and possibly in the central and eastern Atlantic Ocean. With the drop in tagging reports, due, in large part, to volunteers not wanting to pay for tags, tag sticks including a 3 minute video for social media, an informative card for wide distribution that includes text that explains why an increase in tagging data is needed, a call for volunteers and how tagging data will be used. The text will also clearly state that free tags are available for distribution on the tard. Bug	N/A	\$447,480

Agency/Entity/ Person	Project Title	Project Description/ Summary	Project Location	Estimated/Proposed Project Cost
	Assessment of anthropogenic stressors in holopelagic Sargassum nursery and foraging areas in support of multispecies restoration objectives	Background: Sargassum is a critical but understudied habitat in open ocean waters of the Western Central Atlantic (including the Gulf of Mexico, Caribbean and South Atlantic Bight) that provides refuge and food resources for a large animal community, including over 145 species of invertebrates, 100 species of fish, and 4 species of sea turtles. Sargassum is thought to be a nursery area for the juvenile stages of many fish species (e.g., Mahi Mahi, Gray Triggerfish) and sea turtles. It is also a foraging ground for the adult stages of these same fishes and turtles, as well as many species of sea birds, including Sargassum "specialists" like Audubon's Shearwater, Royal Tern, and Bridled Tern. For these reasons, Sargassum has been designated as Essential Fish Habitat in the South Atlantic, but currently it does not have the same status in the Gulf of Mexico. Assessment Needs: There are many stressors that potentially impact Sargassum communities as a result of human activities, including restoration actions. Oceanographic processes aggregate Sargassum with other floating material. This was evident during the Deepwater Horizon oil spill, when large mats of Sargassum and associated animals were oiled. A more pervasive and ongoing problem is marine debris (including microplastics) and the associated toxins that accumulate in Sargassum. Several studies have examined the consumption of plastics by sea birds, fishes, and sea turtles, therefore an understanding of the impacts of marine debris within Sargassum for a large in enditive and ongoing or oncert within marine environments. And, numerous large-scale restoration projects have been proposed in the northern Gulf of Mexico, many of which may alter physical processes in nertic wat ers (e.g., nutrient inputs), which in trum may affect Sargassum many associated fauna; and 3) the impacts of increased atmospheric carbon dioxide and resulting ocean acidification on the growth and condition of Sargassum and associated fauna; and 3) the impacts of increased atmospheric carbo		\$6,500,000
	Restoration of Gulf of Mexico Fisheries Through Enhanced Monitoring and Assessment	The overarching restoration outcome this project aims to facilitate is the replenishment and protection of Gulf of Mexico fisheries through improved data collection, stock assessment, and management. While a multitude of fish and invertebrate populations were likely affected by the spill, only a handful can be restored through direct actions to reduce fishing and bycatch mortality. We suggest that a more comprehensive approach is required to facilitate ecosystem-scale recovery. Accordingly, this project involves a dramatic increase in the quantity and quality of fisheries-independent data for managed fish and invertebrate populations, their potential prey, habitat quality and abundance, and physicochemical oceanographic parameters throughout the eastern Gulf of Mexico. Although focused on Florida waters we will coordinate sampling activities with the other Gulf states as well as NOAA Fisheries. Existing surveys will be expanded spatially, sampling intensity will be increased, and survey design and sampling methods will be standardized among partners. In the short term, this project will increase the accuracy and reduce the variability of estimates of key population parameters that are critical for single-species stock assessment, including age-specific relative abundance, size/age composition, size/age at maturity, spawning stock biomass, size/age at transition, sex ratio, and fecundity. This project also proposes to continue the significant and meaningful expansion of the collection of fisheries-dependent data in the northern and eastern GOM that was initiated following the Deepwater Horizon oil spill. Fishery dependent data are necessary to continue to assess the recovery of offshore recreational and commercial fisheries in association with restoration efforts, improve and expand single-species stock assessments for managed fishes, and improve timeliness and precision of data used to sustainably manage recreational fisheries with Annual Catch Limits. The ob jectives are to build upon and enhance existing fish		\$15,000,000
	Gulf of Mexico Pelagic Ecosystem Technical Advisory Group	We propose to create a technical group focusing on the Gulf of Mexico pelagic Ecosystem. The new technical group will be charged with the development of a draft ecosystem management plan to restore, enhance and manage shared (between US, Mexico and Cuba) pelagic resources within the Gulf of Mexico Ecosystem. The group will provide the management plan as an input to the technical advisory processes of the International Commission for the Conservation of Atlantic Tunas, the Convention on the Conservation of Migratory Species of Wild Animals, Inter-American Convention (IAC) for the Protection and Conservation of Sea Turtles, the International Whaling Commission and the US Gulf of Mexico EIA process. The technical group will focus on the use of advanced population modelling and simulation to asses the effectiveness of current management measures aimed at restoring highly migratory resources in the Gulf of Mexico and will work closely with the different international conventions to define which management strategies are currently in used and which alternative strategies may be proposed. The group will also evaluate the active restoration projects funded by the Gulf restoration projects.		\$2,000,000
	Restoration of Mesophotic and Deep Sea Reefs using novel method, and maximum cost efficiency	Deep sea and mesophotic reefs were negatively impacted by the DWH spill. Restoring populations of corals, and other important fish habitat structure-forming benthic fauna is a massive undertaking, given the geographic area to be restored in the deep sea. Reef restoration using coral transplants, artificial structures, or both has been attempted in tropical (shallow) reefs with limited success. Coral restoration in the deep sea, or mesophotic zones presents even greater challenges, and potential costs, because of the inaccessibility and equipment required to work in the 50-1,000 meter seafloor. In order to overcome these challenges, and maximize the potential impact of of restoration costs, new technologies need to be developed and implemented, from site selection and transplanting, to logistics, and monitoring. Coramyd is a patent pending technology that integrates artificial reef structures, which are non-toxic, and can replace hundreds, or even thousands of corals within a week of ship time. The artificial reef structures used in Coramyd are not prone to corrosion, and can provide means of deploying coral transplants efficiently and successfully in large numbers. Structures are resistant to currents, and are less likely to snag fishing gear than other artificial reef structures. Structures are seeded with coral transplants, and are lowered to the seafloor using a small crane. Project scope is limited to restoration of populations of corals which were impacted by DWH spill over areas with specially sensitive and valuable fish populations. Please contact for more details and methods.		\$579,600

Agency/Entity/ Person	Project Title	Project Description/ Summary	Project Location	Estimated/Proposed Project Cost
	Mesophotic reef habitat enhancement.	The 2010 Deepwater Horizon (DWH) oil spill in the Guif of Mexico (GOM) is one of the largest industrial accidents ever to occur in US waters. Extensive decontamination activities, fisheries closures, mobilization of environmental assessment resources, and restoration efforts also make this one of the most costly accidents in US history. The DWH oil spill impacted key deep-reef fish "sentinel" species, roughtongue bass, Pronotogrammus martinicensis, and tattler, Serranus phoebe, but almost nothing is known about possible long term effects and possible recovery. In addition there are several other important commercially and recreationally valuable species that were also affected (red snapper, vermilion snapper, greater amberjack, gag, and scamp) that reside on these deep water mesophotic reef sthat are close (50 to 100 km) to the DWH spill site. The primary objectives of this project will be to enhance and restore deep water reef fishes by substantially approaches to mitigate the reduction in reef fishes caused by the DWH oil spill event is to increase habitat for ecologically and commercially important reef fish species through an extensive and effective artificial reef enhancement program that has been tremendously successful, but there have been few attempts at such enhancements of deeper water mesophotic reef habitats. This project will make a restore effort of such mesophotic reef habitats by adding an unprecedented number (504) of large-sized, long-lasting artificial reefs ("super-reefs" = 25 ft. tall pyramid reefs) to far any of provem artificial reef program. Therefore the habitat enhancement of this project will be tightly coupled with quantification of the effects of reef spacing on a number of critical metrics including natural and fishing related motality, condition, growth, abundance, biomass, production, diet, and movement of several important reef fish species (e.g., roughtongue bass, tattler, reef snapper, vermilion snapper, greater amberjack, gag, and scamp) as well as community characteristics s		\$3,260,000
	Minimizing Effect of Human Sources of Sound on Gulf of Mexico Marine Mammals	Excess sound levels have the potential to prevent the recovery and restoration of marine mammal populations that have been reduced as a result of the Deepwater Horizon oil spill, particularly sperm whales, Bryde's whales, and bottlenose dolphins. Measures have been identified for mitigating the effects of anthropogenic sources of sound from coastal construction (pile driving), oil and gas exploration and decommissioning (seismic airguns and explosives for platform removals), and military training activities (sonar and explosives), but the effectiveness of those measures has not been fully tested and verified. Research and testing is needed to develop effective and reliable mitigation measures for activities that are particularly harmful or for which no measures currently exist. Mitigation should be tested for the different species and operating conditions that occur in the Gulf. Measures could include, but are not limited to, ship quieting technologies, bubble curtains and double piles (for pile driving), marine vibroseis (as an alternative to seismic airguns), and non-explosive decommissioning options (for platform removals). Also needed are effective and reliable acoustic aids (such as passive acoustic monitoring) for use in detection of marine mammals in low light or nighttime conditions.		
	Research to Determine Gulf of Mexico Soundscape and Effects of Sound on Marine Mammals	The Gulf is one of the most heavily industrialized bodies of water in the world, with numerous sound-producing human activities, including commercial shipping, oil and gas development (including seismic studies), platform removals (including the use of explosives), coastal construction (including pile driving), and military operations and training. Excessive sound can cause disruption of important marine mammal behaviors, and—at close range—physiological injury. Excessive sound can also mask biologically important sounds, including communication calls between individuals of the same species. Research is needed to determine: • The Gulf of Mexico "soundscape" - sources of sound in the Gulf and associated sound levels and how they vary spatially and temporally. • The effects of bathymetry, temperature, and other oceanographic features on sound propagation. • The direct, indirect, and cumulative effects of human-caused sound on marine mammals and their prey species.		
	Establishment of a Gulf Sperm Whale (pelagic ecosystem) Nation Marine Sanctuary, Sperm Whale and Pelagic Ecosystem Interpretive Center, Gulf Sperm Whale and Pelagic Ecosystem Research vessel	A.Establishment of a Gulf Sperm Whale/Pelagic Ecosystem National Marine Sanctuary of significant size This sanctuary will serve as a truly pelagic sanctuary for the remaining estimated 700 resident sperm whales in the Gulf of Mexico, providing safe haven for the Gulf's largest and most endangered marine mammal species, which is the most dependent on the full spectrum of depths and habitats in the offshore water column. Sperm whales rest at the surface, dive to and feed in depths over one mile, and are most frequently found associated with the interface between cold-core and warm-core eddies along the 1,000m isobath. B. The creation of the Sperm Whale and Pelagic Ecosystem Interpretive Center on-shore A specialized, high tech facility provided for the interpretation to the public of sperm whale life histories and population dynamics, and of the pelagic environment generally, creates the capacity to educate the American public about the complex pelagic environment that very few people are ever able to directly witness. The offshore Gulf has fueled the economy through fisheries (tuna to anchovies), shipping, and oil and gas. People need to understand why, as well as what animals on earth and in the ocean. C. Design, development, and commissioning of the Gulf Sperm Whale and Pelagic Ecosystem research vessel, an offshore vessel dedicated to studying marine mammal population growth in the pelagic environment. The study of the pelagic environment takes specialized talents and technologies, and is truly multidisciplinary. With the establishment of the Gulf Sperm Whale National Marine Sanctuary there must be a mechanism for the natural resource managers, researchers, and others to access the sanctuary and the pelagic environment of the northern Gulf. It will be necessary to invest su bstantial time in assessing the growth or decline of populations, health of the marine mammals (fecundity and dispersion), and learn further about the life histories of the sperm whales and other marine mammals in the Gulf. D. Review of th	All	\$70,000,000

Agency/Entity/ Person	Project Title	Project Description/ Summary	Project Location	Estimated/Proposed Project Cost
	Comprehensive stewardship of breeding waterbirds across barrier and nearshore islands in the Gulf (Alabama – Texas)	Waterbirds were disproportionately injured during the Gulf oil spill in 2010, particularly on barrier and bay islands. We propose to restore some of the species, including Gull-billed, Least, Common, Caspian, Royal, and Sandwich Tern, Reddish Egret, Brown Pelican, American Oystercatcher, Snowy Plover, and Wilson's Plover. National Audubon Society and partners will increase production of birds, reduce mortality, and concomitantly restore and protect habitats on which injured species rely. We will work on the four key priorites for bird restoration outlined in the PDARP. Priority 1: Restore and conserve bird nesting and foraging habitat. Objectives: At key sites, implement stewardship activities to alleviate dominant threats and improve productivity. Activities: Direct on for storing colonies and solitary nesters Predator control Vegetation management Erosion control Outreach and education to increase community cooperation acceptance Expected Outcomes: Increased productivity of injured birds Priority 2: Establish or re-establish breeding colonies Objectives: Attract colonial nesting species to new or restored islands Activities: Social attraction techniques, including use of decoys and playback of vocalizations Expected Outcomes: Increased number of nesting colonies of injured species Increased probability of rejon-wide population persistence Priority 3: Prevent incidental bird mortality Objectives: Reduce incidental mortality of coasal waterbirds of all species. Activities: Set up recycling for monofilament line. Educate fishers about dangers of entanglement and reduce barriers to recycling. Expected outcomes: Fishers have increased awareness and compliance with monofilament recycling. Bird mortality uppen on bird productivity Expected Outcomes: Improved understanding of Gulf-wide population dynamics Gain knowledge required to prioritize areas for restoration and the effects of predators, habitat use, and sediment type on bird productivity Expected Outcomes: Improved understanding of Gulf-wide population dynamic	Harrison County,Mobile County,Jefferson Parish,Terrebonne Parish,Galveston County,Calhoun County,Cameron County	\$10,000,000
	Mitigation Plan for Leaking Oil and Gas Infrastructure to Compensate for Open Ocean Injuries	This restoration project would protect open ocean as well as nearshore species injured by the Deepwater Horizon oil spill (DWH) from continuing and future oil and gas releases from the hundreds of oil and gas wells and pipelines in the Outer Continental Shelf (OCS) and nearshore areas of the Gulf of Mexico. Some of these installations are leaking periodically or chronically, and others may soon begin to leak. Present and future chronic or episodic leakage from wells and pipelines may affect critical habitats that are already stressed from the larger impacts from the Macondo MC252/Deepwater Horizon (BP) spill, or may even reverse the benefits of restoration projects conducted in the aftermath of that spill. Protection and conservation of habitats and living coastal and marine resources is an essential part of the DWH Natural Resource Damage Assessment (NRDA) Final Restoration Plan for the Gulf of Mexico. One approach to restoration is to actively manage to protect against threats. This project identifies a major threat and a methodology to prioritize mitigation efforts that will most reduce the threat. The project involves analyzing risk from abandoned, orphaned, and currently-active wells and associated pipelines by quantifying the probabilities and causal mechanisms of releases, along with the ongoing and potential future ecological effects of releases in metrics analogous to those used for the DWH injury quantification, allowing benefits of remediation to be measured. Conducting a systematic risk assessment will provide a means to identify wells and pipelines that forms slicks and sheens would be beneficial to early life history stages of fish and invertebrates (e.g., eggs and larvae of tunas, mahi, snappers, sea trouts), among the most vulnerable of open oc ean biota, as well as wildlife (birds, mammals, sea turtles). Assessment of leakage probability for each of the wells and pipelines would be based on expert analyses of available data on well characteristics (e.g., well age, water and well depth, operator		\$700,000
	Flux of Nutrients and Sediments from the outlet of the Mississippi River to nearshore Gulf of Mexico waters	estuarine, and riparian habitats is critical to achieving NRDA restoration objectives. As coastal restoration continues in the Gulf, the need to measure critical water-quality parameters directly at the	Plaquemines Parish	\$1,200,000

Agency/Entity/ Person	Project Title	Project Description/ Summary	Project Location	Estimated/Proposed Project Cost
	Pilot Project Linking Offshore to Onshore Water Quality Monitoring	Coastal Louisiana's ecosystems are affected by various stressors, including wetland loss, riverine nutrient loading, hypoxia, oil pollution and climate change. For example, an estimated quarter of Louisiana's wetlands have been lost due to a variety of natural and anthropogenic factors, including erosion caused by the Deepwater Horizon oil spill (DWH; McClenachan et al. 2013, Turner et al. 2016). Large summertime hypoxic zone in the Louisiana's coastal waters causes large-scale spatial population displacements and reduction in growth and reproduction rates of commercially important fish and shrifting species (Craig et al. 2011, Bustiania's Coastal Waters causes large-scale spatial population displacements and reduction in growth and reproduction rates of commercially important fish and shrifting species (Craig et al. 2011, Bustiania's Coastal Master Plan (CPRA 2017) identified a number of river diversion projects that could have multiple potential restoration benefits, including mitigation of wetland loss, improvement of offshore water quality (including mitigation of hypoxia) through enhanced wetland nutrient retention, and protection of wetlands from oil exposure. However, currently there is no monitoring in place to assess water quality (including mitigation of hypoxia) through enhanced wetland nutrient retention, and protection of wetlands from oil exposure. However, currently there is no monitoring in place to assess water quality changes in the Louisiana hearshore coastal region (barrier islands to shelf). This region is a key intersect for the interactive effects of multiple ecosystem change drivers (e.g., restoration projects, riverine nutrient is project, sing and carding robiting resources and the North-Central Gulf of Mexico. The objective of this project will be norice (SIO3), disolved oxygen, temperature, salinity, chlorophyll a, total suspended solids, turbidity, and pH (see map). The monitoring transect will provide water quality dynamics, 3) changes in extent and severity of hypoxia, and, 4) far	Jefferson Parish	\$3,000,000
	Establish or expand fisheries observer coverage to assess marine mammal bycatch	There are several commercial fisheries operating in the Gulf of Mexico that have been determined by the National Marine Fisheries Service (NMFS) to have frequent or occasional serious injuries or mortalities of marine mammals. Fisheries are identified as Category I or II fisheries, respectively, under the Marine Mammal Protection Act, and include: • Atlantic Ocean, Caribbean, Gulf of Mexico large pelagics longline fishery; • Gulf of Mexico gillnet fishery; • Southeastern U.S. Atlantic, Gulf of Mexico shrimp trawl fishery; • Southeastern U.S. Atlantic, Gulf of Mexico shrip trawl fishery; • Southeastern U.S. Atlantic, Gulf of Mexico stone crab trap/pot fishery; and • Gulf of Mexico menhaden purse seine fishery. Bycatch of marine mammals in Gulf commercial fisheries has the potential to prevent the recovery and restoration of nearshore and offshore populations that have been reduced due to the oil spill - primarily bottlenose dolphins but also other species such as Atlantic spotted dolphins, pantropical spotted dolphins, pilot whales, Risso's dolphins, and pygmy sperm whales. An expansion of current observer coverage levels is necessary to provide better estimates of marine mammals injured or killed incidental to commercial fishing activities. Expanded observer coverage would also provide additional information needed by managers to determine factors associated with bycatch, such as gear type, time of day, bait type, fishing methods, areas fished, etc., and to identify, test, and implement measures to reduce bycatch. Research and field studies are also needed to identify and test alternative observation methods that could be used to supplement or replace traditional human observers. Such methods may include, but are not limited to, the use of: remote observation platforms, underwater cameras, electronic monitoring, and unoccupied aircraft sysytems (UASs).		
	Research and Outreach to Understand and Minimize Human-Dolphin Interactions	Many areas of the Gulf coast are populated with both tourists and bottlenose dolphins. Interactions between people and dolphins are damaging to the dolphins' natural behavior and put both humans and dolphins at risk for illness, injury, and death. When humans interact with (closely approach and feed) bottlenose dolphins, it causes them to become "conditioned". When dolphins are conditioned, they withdraw from their natural behaviors necessary for survival and instead beg from people for food. Panama City, Florida, is an example of one area where commercial tour operators and recreational boaters regularly interact with dolphins. Commission-funded research has found that interactions between people and dolphins have increased in Panama City over the past 15 years despite education, outreach, and pulsed enforcement efforts. Scientific studies are needed to understand the factors causing an increase in human-dolphin interactions in the Gulf and to identify measures that can effectively minimize those interactions. Those studies should focus on areas such as Panama City where dolphins. Those efforts should be directed at tour operators, commercial and recreational fishermen, and recreational boaters, particularly in areas like Panama City with documented high levels of human-dolphin interactions. Economic incentives for responsible tour operations should be encouraged through programs such as Dolphin Smart (http://sanctuaries.noaa.gov/dolphinsmart/). Federal and state enforcement officers should work with resource managers to develop and implement a consistent and effective enforcement strategy targeted at intentional harassment events and repeat offenders.		
	Saturation Diving Capability - U.S. Navy / NOAA Collaboration	Considerable resources will be dedicated to restoration activities in the mesophotic and deep benthic communities affected by DWH. Projects should be planned using technologies that factor in efficiency and capabilities, not only total cost. Saturation diving will allow mesophotic and deep benthic projects to greatly expand their capabilities over unmanned systems, yet at equivalent or lower cost to more-traditional ROV systems. Utilizing Saturation Divers on the bottom will provide unmatched capabilities to meet the goals outlined in Section 5.5.13 of the PDARP, particularly the approach of placing hard ground substrate and transplanting coral for direct restoration actions. Other listed approaches such as community characterization (including genetic studies), improved understanding of foodweb dynamics and trophic connectivity would also be greatly enhanced by the superior collection capabilities offered by Saturation Diving capability using a mobile Saturation Diving system to conduct diving operations at depths up to 300 msw for 30 consecutive days using a 6 man dive team conducting continuous Saturation Diving operations. Efficiency is gained through unlimited bottom time and rapid relocation and deployment to multiple project sites within each 30 day Saturation Dive. Extensive communication capability provides real time video and audio transmission between divers and topside scientists to coordinate on-bottom activities. The Navy's SATFADS system is based at the Navy Experimental Diving Unit (NEDU) in Panama City, FL, near the center of expected activities of NRDA mesophotic and deep benthic activities of saturation Diving-supported projects will significantly reduce the individual cost of those projects the SAT FADS costs. NEDU also houses the Ocean Simulation Facility (OSF), a shore based hyperbaric training and testing facility. The OSF may be used to train Navy divers on the assembly, disassembly and service of instrumentation ararys and coral restoration modules deployed by other NRDA-funded mesophot	N/A	\$29,100,000

Agency/Entity/ Person	Project Title	Project Description/ Summary	Project Location	Estimated/Proposed Project Cost
	Remediation from Organic Loading in Deepwater Marine Sediments	There is a need to address the remediation of marine sediments that have been subjected to excessive loading with organic compounds, particularly in deepwater environments where biodegradation processes are slowed due to low temperature. Organic loading may alter benthic communities by increasing sediment anoxia through microbial biodegradation. Instances of organic loading include the near vicinity to a deepwater seafloor oil spill such as the DWH and around sites where drill cuttings from non-aqueous based drilling mud systems have been discharged, such as decommissioned oil production platforms. Also shallow water, decommissioning of well sites (a kerlici sites with obstacle avoidance capabilities. Given the problem and the inherent difficulties associated with addressing it, we initiated a joint mechanical and biological technology application program to develop a mitigation methodology that could be applied in these situations. A concept that utilizes proven subsea technology and known scientific principles has been developed. The result and major deliverable of this project will be the further development and proof of concept of a deep-sea bioremediation protocol and the design and validation of the equipment to carry out the process. Our approach is to devise a methodology to accelerate the recovery rate of marine sediments from organic loading. To do this we will integrate biological technology for biodegradation process with the consequence of reduced recovery time. The takeoff point for development throughout the Phases is that a "mechanical overturning" of the dama ged soil, along with an injection of oxygenated water and the option of a biological agent at the appropriate time and position will be very effective in accelerating the soil's recovery process. This "mechanical overturning" is achieved by the use of an industry-standard crawing remotely operated vehicle (ROV) as the host. The "soil overturning" part of the system would consist of water jets to undercut the damaged soil below the layer of	Cameron, Vermilion, Iberia, Saint Mary, Terrebonne, Lafourche, Jefferson, Plaquemines, Saint Bernard, Orleans	\$850,000
	Targeted Enhancement of the Chandeleur Island Chain: An ecosystem approach	As a result of the Deepwater Horizon oil spill (hereafter the Spill), marine and estuarine ecosystems from Louisiana to Florida, and potentially beyond, were at risk of exposure to and injury from oil discharged from the wellhead as well as injury from a wide variety of Response actions (e.g., chemical dispersants, booming, berm construction, in-situ burning, organized cleanup activities) (PDARP). Within Louisiana, this and related injury was well documented throughout the Breton National Wildlife Refuge specifically within the Chandeleur Island chain. The refuge comprises one of the state's most ecologically diverse coastal communities (e.g., expansive sea grass beds, isolated beaches, abundant seasonal prey base, wide-ranging bird nesting opport. All not there wildlife species (Appendix A), many of which Trustees documented as impacted in relation to the Spill (PDARP). Examples include: 1.) Critical wintering habitat for various endangered and threatened piping plover subspecies and important wintering and stopover habitat for the threatened related to trace and any other beneficial ecological services. Louisiana Trustees propose implementation of multiple restorative approaches within a targeted section of the Chandeleur Island chain; a strategy that clearly addresses the Trustees' overall goal of replenishing and protecting living and coastal resources impacted by the Spill (PDARP). Under a Memorandum of Understanding, Lou isiana Department of Wildlife and Fisheries (LDWF) and the United States Fish and Wildlife Service (hereafter FWS or the Service) manage several state-owned barrier island aptrotecting habitat or on of the chandeleur gue the coasted, scular and protecting habitats or manged as part of Breton NWR. Proposed Restoration of Open Ocean TIG Building on previous and more recent efforts, Louisiana Trustees propose targeted section approaches support stated restoration goals to address bird injury by facilitating additional producting opportunities (e.g., terns, skimmers, pelicans, reddish egret,	St. Bernard Parish	\$30
	Assessing recovery rates of deepwater organisms in the northern Gulf of Mexico through multigear examinations of species assemblages, community structures, distributions, trophic relationships and interannual variability in abundances.	The Deep Water Horizon (DWH) exploratory well was located in the northern Gulf of Mexico 65 km off the shore of Louisiana in approximately 1,600 m water depth. This region, while relatively close to shore, is not easily sampled due to the water depth and the resultant requirements for the sampling equipment and ships. These difficulties have resulted in infrequent sampling efforts in these deepwater habitats especially in the context of fisheries independent surveys. Thus, when the DWH accident occurred there was a paucity of information relative to the affected communities, particularly in regards to time-series information that would have lent themselves to analysis of impacts to deepwater organisms. In an attempt to characterize the population dynamics and ecology of deepwater ecosystems in the northern Gulf of Mexico, we propose a survey that will deploy a suite of gear types at randomly selected sites between depths of 200 – 2000 m. As this project aims to examine all biological components of these poorly known and infrequently sampled habitats, we propose to deploy multiple gear types to collect information from the surface to the seafloor. We would conduct the survey over 45 days using NMFS RV Southern Journey. Selected gears types will include trawls, longlines, traps, video arrays, water samplers, acoustics and sediment grabs. All captured specimens will be identified to the lowest possible taxa, enumerated and measured. Specimens will be run in eight cardinal directions (i.e. N, NE, E, SE, SW, and NW) from the location of the DWH soil sight in an effort to determine long-term spatial impacts of the event on deepwater ecosystems. To meet this goal, three unimpacted referace sites will be selected from outside of the influence of the DWH will be calculated for each sate, biomass, trophic composition, diversity of invertebrates and fishes, and habitat mapping characterization and quality. An adjust in a definent grave, subject and babitat mapping characterization and quality. An probic integrity will be	N/A	\$18,000,000

Agency/Entity/ Person	Project Title	Project Description/ Summary	Project Location	Estimated/Proposed Project Cost
	Impact of oil and gas on offshore pelagic and benthic ecosystems	Oil and gas released in offshore ecosystems can have multiple impacts on organisms in the water column and on the sea floor. Research in the Gulf since the Deepwater Horizon oil spill has revealed some of the ways that oil and gas can affect the biological communities of offshore waters, and how the carbon from oil and gas (petrocarbon) can penetrate into and travel through the food webs of offshore ecosystems. We propose two related lines of research: 1. A focused series of measurements of oil and gas impacts around natural seeps via water column and benthic sampling coupled with deployment of time-series sediment traps to capture sinking particles and aggregates, including oil-snow. We will use stable and radioisotope measurements to assess the assimilation of petrocarbon by organisms and transfer of petrocarbon through the pelagic and benthic food webs. We will use genomic approaches to characterize microbial communities and the ways they're altered by exposure to oil and gas. These measurements will be complemented by experimental work to resolve the mechanisms of oil and gas movement into the biota, and the role of biological processes in promoting the vertical sedimentation of oil and oil-derived particles. 2. Benthic surveys to track the distribution and fate of sedimented oil, both around natural seeps and in regions affected by the Deepwater Horizon spill. We will carry out photographic surveys to assess benthic megafauna communities through a combination of geochemical characterization (stable and radiocarbon measurements) and laboratory experiments. The ultimate goal of this research program is to provide basic understanding of the ways that oil and gas alter the composition and function of offshore communities of microbes, phytoplankton, zooplankton , and benthic fauna. This study is timely and will provide critical insights into ecosystem responses to inform future responses to offshore dilling accidents.		\$8,000,000
	Reducing Bycatch of Marine Mammals in Commercial and Recreational Fisheries	Marine mammal bycatch refers to any marine mammal adversely affected as a result of being unintentionally entangled, entrapped, ensnared, or caught by nets, lines, traps, or hooks, or otherwise impacted by fishing gear. Bycatch is the greatest direct cause of marine mammal injury and death in the United States and around the world. Bycatch of marine mammals in Gulf of Mexico commercial fisheries has the potential to prevent the recovery and restoration of marine mammals that have been reduced as a result of the Deepwater Horizon oil spill, including bottlenose dolphin (all stocks), Atlantic spotted dolphins, pantropical spotted dolphins, pygmy sperm whales, Risso's dolphins, and short-finned pilot whale. Fisheries of particular concern include the menhaden purse seine, shrimp trawl, shark gillnet, pelagic longline, reef fish, and charter boat/headboat fisheries. Studies are needed in the following areas: • The identification of measures that can be used to reduce bycatch of marine mammals in high priority Gulf of Mexico commercial and recreational fisheries while maintaining the economic viability of those fisheries. Measures to investigate and test could include, but are not limited to, alternative fishing gear and fishing methods, time-area restrictions, and removal of lost or derelict fishing gear (i.e., traps, pots, and gillnets). • Ways to create economic incentives for reducing marine mammal bycatch through, for example, incentive-based fishery bycatch measures. • The ecological effects of fishing on marine mammals, their prey species, and the Gulf of Mexico marine ecosystem.		
	Reducing Red Snapper Discards Using a Collaborative Fishermen's Quota Bank	This project uses an existing Quota Bank to quantify and avoid red snapper bycatch in the commercial grouper-tilefish fishery. The Deepwater Horizon event harmed red snapper, resulting in 55- 220 tons of foregone production through direct kills and in longer-term injuries, from decreased reproduction to tissue lesions. Commercial fishermen are working with managers to protect red snapper while the spill's impacts play out. But it'll be difficult to rebuild this fishery without a complete accounting for bycatch in the quota system. This project provides up-to-date data about red snapper bycatch to incorporate into quota-setting. Together with commercial fishermen, managers can proactively reduce red snapper killed through bycatch so the population can continue to recover from the spill. Red snapper managers lack reliable data on red snapper bycatch in the grouper-tilefish fishery, instead extrapolating from observer and self-reported data. This is problematic in light of commercial grouper-tilefish fishery must be accounted for. By quantifying bycatch and discards, this project ensures these dead snapper count toward the quota and no longer wasted catch. The PDARP specifies that quota banks "can help return injured natural resources and services to baseline and compensate for interim losses by reducing reef fish discards." In 2015, the Gulf of Mexico Reef Fish Shareholders' Alliance launched the first and only Quota Bank in the Gulf. The Quota Bank partners with qualified grouper fishermen in the Eastern Gulf to cover their red snapper bycatch in a newly-opened area. Permit banks in three fishing towns provide quota to cover bycatch and assist young red snapper fishermen. There is a growing nationwide movement of permit banks. The Cape Cod Fisheries Trust, in partnership with UMass Dartmouth, proved their scallopers had minimal flounder bycatch in a newly-opened area. Permit banks in three fishing towns provide quota to cover bycatch and assist young red snapper toto, 00000 to sof red snapper allocation to fishe		\$8,500,000
	Using sperm whales as indicators of deep-water Gulf ecosystem health and recovery	Oregon State University has used Argos (satellite-monitored) radio tags to track endangered Gulf of Mexico sperm whales (Physeter macrocephalus) since 2001 (2001-2005 BOEM-funded baseline studies and 2010-2013 BP/NOAA-funded post-DWH studies). Results from 2011 and 2013 archival tags provided high-resolution whale dive profiles, measures of foraging effort and locations. By inference from these data, prey was patchy and often near the seafloor. Since the splil, there has been a 4,000+ km2 low-use area (LUA) for tagged sperm whales, including the DWH site that cortaminated sediments. One 2013-tagged whale crossed the LUA in 3 days with 95% less foraging effort than its weeks of activity outside the LLDA. We believe this is related to a trophic cascade in which sperm whales to not use the LUA regularly because the squids they commonly eat near the bottom cannot support themselves on reduced numbers of bottom-dwelling species due to the impacts of oiled sediments. We do not believe this response suggests toxicity issues in the water column. New long-duration, dive-monitoring (DM) satellite tags are the same size as tags we used to track sperm whales for >1 year, but transmit near-real-time dive and foraging summaries. DM tag deployments in 2016 on blue and fin whales produced dive and foraging data for up to 110 days and 7,480 dives/tag. We propose deploying these DM tags on sperm whales adjacent to the LUA every 5 years to determine how long it takes for the benthic communities to recover sufficiently for sperm whales to foragine there. The first two taggings will be July-August 2018 and 2028 (and 13 years post-spill and 5 and 10 years since our last [2013] data). This is the very first time that a long-term impact to an endangered whale has been well documented, including pre-impact "control" observations, to identify the duration of habitat loss important for predicting oil-related cumulative impact. We suggest tracking whales exere 5 years to determine evulating, pregnant or lactating females. Photo-identifica		\$775,000

Agency/Entity/ Person	Project Title	Project Description/ Summary	Project Location	Estimated/Proposed Project Cost
	Gulf-wide restoration of fish and invertebrate populations through enhanced monitoring and assessment	The overarching restoration goal of this 15-year project is to facilitate the sustainability and protection of Gulf of Mexico fish and invertebrate populations through improved data collection, stock and ecosystem assessments, and management by filling data gaps that limit our ability for ecosystem restoration. Only a handful of impacted fish and invertebrate populations can be restored by reducing fishing and bycatch mortality. A more comprehensive approach is required to facilitate ecosystem-scale recovery. Accordingly, this project involves a dramatic increase in the quantity and quality of fishery independent data for managed fish and invertebrate populations, their potential prey, and associated habitat quality and abundance throughout the Gulf of Mexico. Through collaborative expansion of the long-running Southeast Area Monitoring and Assessment Program (SEAMAP), a formalized partnership among the five Gulf States, NOAA Fisheries, and the Gulf States Marine Fisheries Commission, existing SEAMAP surveys will be expanded, sampling intensity will be increased, and survey design and sampling methods will be optimized. Concomitantly, the collection and processing of life history data (e.g., age and growth, reproduction, genetics, trophodynamics) will be expanded significantly. In the short term, this project will increase the accuracy and reduce the variability of estimates of key population parameters that are critical for single-species stock assessment. Accordingly, data from this project will contribute to more accurate and timely assessments and implementation of management measures when required, ultimately resulting in restoration of stocks. In the long term, these data will facilitate the transition from single-species management to more holistic ecosystem-level approaches to management, proposed project efforts will include enhanced habitat mapping efforts, expanded monitoring of restoration efforts at varying spatial scales. To address the most critical needs for assessm ent and management, proposed		\$200,000,000
	Designation of DeSoto and Mississippi Canyons as Marine Protected Areas	DeSoto and Mississippi Canyons provide important habitat for Bryde's whales and sperm whales, respectively, as well as for other oceanic marine mammals and deep-sea coral communities. The northern Gulf of Mexico stock of Bryde's whales inhabits DeSoto Canyon and adjacent continental slope waters extending east and south of the Canyon, and Bryde's whales are the only regularly occurring baleen whale in the Gulf (Rosel and Wilcox 2014, Rosel et al. 2016). The northern Gulf of Mexico stock of sperm whales also represent a distinct stock in the Gulf. Sperm whales are the only regularly found throughout offshore waters of the Gulf, but the Mississippi Canyon represents an important feeding area (Jochens et al. 2008). Both species of large whales were impacted by the Deepwater Horizon (DWH) oil spill, with estimates of 17 percent of the Bryde's whale population killed and 6 percent of the sperm whale spoulation killed (DWH MMIQT 2015). Mississippi Canyon was subject to intense and prolonged oiling below and at the surface during the spill (Stout et al. 2015). DeSoto Canyon was less heavily contaminated but also experienced oiling at the surface and seafloor (Brooks et al. 2015). Other marine mammals found regularly or occasionally in these areas include Atlantic spotted dolphins, Risso's dolphins, rough-toothed dolphins, Fraser's dolphins, and striped dolphins (Waring et al. 2013). Less is known about the distribution of other oceanic marine mammals within these areas, such as Clymene's dolphins, Fraser's dolphins, killer whales, false killer whales, melon-headed whales, and pygmy killer whales. The designation of marine protected areas was noted by the DWH Trustees as a mechanism for addressing key threats to mesophotic and deep benthic communities (PDARP/PEIS Section 5.5.13.3). However, no information was provided in the PDARP/PEIS on what specific areas in the Gulf (7):e0132341. DWH Millor MMIQT (Marine Marmal spryde's whales, and other marine mammal species that occur in these areas of the Gulf of Mexico costaner		
	Regional training for standardized marine mammal and sea turtle data collection and reporting	Marine mammals, sea turtles, fish, and invertebrates can be affected by episodic and chronic events stemming from natural cause (e.g. hurricanes), human-related causes (e.g oil spills, ocean noise, fishing, marine debris), and combinations of the two (e.g. sea level rise, ocean acidification, erosion of protective wetlands). In all cases, in order to accurately assess the type and amplitude of any stressor, monitoring and data collection must take place over the long term. However, often the data collected on marine species is highly dependent upon the context in which that data were collected. This often leaves potentially significant data out of critical analyses when data were not collected in way that maximizes use and utility across projects; or results in missed opportunities to collect supplementary data. There are several databases available and used for government, university and private surveys, the most notable being the OBIS system. While data collection is critical for maximum use and access, equally important, is data collection standardization that includes training. This project will assess the past, present and future data collection requirements for marine mammals, sea turtles, sea birds, and whale sharks in the Gulf of Mexico. The main focus will be science- and mitigation-based surveys that are either designed for scientific data collection through surveys for one or more of the select species groups (e.g. NMFS/BOEM stock surveys and University research); or are considered platforms of opportunity for specific industry purposes that could benefit from improved scientific data collection (e.g. seismic mitigation, dredging observation, fisheries observers, Navy observers). The project will create minimum Gulf-wide data collection training prog ram will be developed with user credentials and expectations established over progressive modules. Specific modules for training spill-related personnel will be edveloped. From here, data acquisition "apps" such as SeaScribe will be enhanced to capture t		\$750,000

Agency/Entity/ Person	Project Title	Project Description/ Summary	Project Location	Estimated/Proposed Project Cost
	Mapping species distributions and bycatch hotspots using a comprehensive survey database and geostatistical models	As part of a Florida RESTORE Act Centers of Excellence Program (FLRACEP) project, researchers at the University of Miami (UM) compiled a comprehensive survey database including nearly all fishery dependent and independent sources of information on the distribution, density and size-frequency of fish and other species in the Gulf of Mexico (GOM), along with corresponding environmental data. The UM team, along with collaborators at NOAA Fisheries, applied geostalistical modeling techniques to generate seasonal maps for many species, life stages and functional groups, primarily for use as inputs to ecosystem simulation models and to improve monitoring survey design. The proposed project will build on this work to generate predictive maps that will allow fishers to focus their effort on times and places that have high catch rates of target species and life stages while avoiding areas with high bycatch of undersized individuals, spawning fish, or unwanted or protected species. Hotspots of catch and bycatch may be areas where biological and physical conditions cause a species or fine accomentrated, such as areas with preferred benthic habitat, eddies or frontal zones where prey species are concentrated, spawning aggregation sites, or migration corridors. The project will develop improved metrics of the physical environment including ocean heat content and distance to fronts inferred from stalllite data. Applying geostatistical models to the data from the comprehensive survey database will increase the distributions. We will appt multivariate models, because the distributions of many species are correlated with each other based on similar habitat preferences or predator/prey interactions. This project will primarily focus on species that are of interest to pelagic and bottom inny broadcast-spawning species in the GOM aggregat to spawn, the locations of spawning aggregations are not well known. Thus, we will map the locations of high densities of spawners of specices for which the identification of spawning aggregation		\$1,500,000
	Bycatch Mitigation	This idea is proposed under the Open-Ocean TIG restoration project. It is a project that will support restoration through reducing bycatch and bycatch mortality of billfish and sea turtles. The long term goal of this project is to replenish these marine resources, expand to other marine resources, and at the same time enhance recreational opportunities. To achieve this goal the project aims to: 1. use bycatch mitigation strategies and safe-handling measures of billfish that have been identified (such as circle hooks); 2. use bycatch mitigation measures that either prevent capture or promote escape in commercial fisheries using gillnet, longline, and purse seine gears, and 3. implement safe-handling measures to increase survivability post-capture (such as Turtle excluder devices for turtles). This project is innovative in nature as it aims to use outcomes and information from two existing projects: a. a recent inventory conducted of best available science on bycatch mitigation measures across taxa for gears through the review of gear and fishing practice modifications and post-capture release procedures to determine effectiveness in reducing bycatch and increasing post-capture survivability of marine species; and b. an inventory of existing data collection programs in ICCAT fisheries of the Caribbean/Central America States and to improve data reporting in artisanal fisheries in the region. This information will increase the success of the project, reduce collateral damage from implementation, and build from benefits that may be used in a number of species.		
	Use of drone and geo- referenced full motion video (FMV) to maintain cost-effective long term surveillance of stranding events within coastal marsh and shoreline habitats.	Post-DWH spill, significant efforts were expended to detect and identify injured or dead marine wildlife. Much of the potentially oiled wildlife was located within marsh habitats where access was difficult and routine monitoring nearly non-existent. There was question regarding some records, of marine mammals in particular, as to whether the increase in stranding records was the result of oil spill effects or an increased level of search effort. This project proposes to establish a remote survey methodology along roughly 500km of remote marsh and shoreline habitat that are not routinely surveyed by any systematic means or has a low potential of public encounters where stranding reports would be expected. The project will systematically produce a standardized methodology using fixed-wing and multirotor drones equipped with full motion video (FMV) cameras which allows accurate geographic mapping from video taken at any angles (i.e., the image does not need to be taken directly below the camera to be geo-referenced). Establishing this methodology will accomplish three goals: 1) it will provide baseline information regarding stranding events in the deep marsh regions of LA; 2) it will establish, optimized, standardized methodologies of remote surveying and data delivery that can be incorporated for long term monitoring of marine mammal and bird populations in remote regions; and 3) it will provide a proven method to employ for impact surveillance in any future disasters, natural or man-made.	Plaquemines Parish	\$580,000
	Restoring leatherback sea turtle abundance by reducing negative interactions with fisheries	Fisheries interact with sea turtles at a disproportionate rate in the northern Gulf of Mexico (nGOM) because the nGOM is extremely productive for a variety of commercially important species (e.g., turas, snappers, and others), and recent satellite telemetry research has shown that the nGOM is a high-use foraging area for leatherback sea turtles (Aleksa et al. in prep). In the Atlantic, sea turtles often interact with open ocean fronts; however, it has been recognized that the temperature difference at the front can spatially separate turtle foraging and fishing effort, with turtles concentrated on the warm side and fishing on the cold side, thereby reducing sea turtle bycatch, with no adverse effects on fish catches (NOAA unpublished data). A similar process could be occurring in the nGOM, but we currently do not know how the turtles behave in relation to oceanographic parameters. One critical step towards reducing negative interactions between sea turtles and fisheries is to better describe how their movements and behaviors are coupled to physical and biological oceanographic conditions. Leatherback sea turtles, in particular, have wide-ranging, open ocean habitats, but recent analysis of satellite tracking data suggests that they forage in areas close to the shelf edge and slope, presumably because there are higher concentrations of food in these areas (Fossette et al. 2010; Aleksa et al. in prep). These areas also strongly overlap spatially with pelagic longline fishing effort (Garrison and Stokes 2014). Leatherback sea (Usively consume gelatinous animals (also known as "jellies"), but jellies are notoriously difficult to sample accurately because they are destroyed in plankton nets, and many zooplankton Imaging System (ISIIS), to map the vertical and horizontal distribut ions of gelatinous animals, along with synoptic measurements of physical oceanographic parameters, to define the types of behaviors displayed by the turtles in the different oceanographic habitats. This detailed information on the turtle ha		\$2,400,000

Agency/Entity/ Person	Project Title	Project Description/ Summary	Project Location	Estimated/Proposed Project Cost
	Unmanned Underwater Vehicles - U.S. Navy / NOAA Collaboration	Restoration efforts for mesophotic and deep benthic communities will rely on accurate maps of deep coral sites. Due to the depths involved, acoustic bathymetric mapping from surface vessels is not possible at a resolution sufficient to confirm coral presence. The use of Unmanned Underwater Vehicles (UUVs) is needed to obtain the sub-meter resolution required. Many projects in the mesophotic and deep benthic sector will employ UUVs explicitly for the purpose of high resolution mapping of known and suspected coral sites. Creating a centralized pool of multiple UUV asets with supporting infrastructure and expertise will provide; (1) an economy of scale to reduce costs and (2) standardization of data resolution, mapping and processing protocols, and gear configurations which will allow significantly more effective coordination between projects. The National Unmanned Systems Shared Resource Center (NUSSRC) is located in Panama City, FL. The NUSSRC operates a fleet of 13 vehicles with depth capabilities to 6000m and through Memoranda of Agreement/Understanding (MOAs/MOUs) has unrestricted access to vehicles with depth capabilities to 6000m. Available sensor packages include sidescan sonar (SSS), multibeam sonar (MBES), synthetic aperture sonar (SAS), visual and oceanograhic. Existing contracts and relationships with vendors allow rapid acquisition of sensors and/or vehicles to meet nearly all demands foreseeable in mesophotic and deep benthic community research and restoration. NUSSRC offers a completely turn-key solution to the need for high resolution mapping of deep coral systems; equipment, operators, pre-mission planning, post-mission data processing protocessing and field and Carabilities may not even be known to scientists proposing research activities. For example, cm-scale resolution ASM papping could allow manitoring of coral growth rates on restoration activities usil allow to scientists proposing research activities. For example, cm-scale resolution Asp paping could allow monitoring of coral growth rates		\$9,320,000
	ModPod: A Pilot Study to Enhance Deep Coral and Fish Abundance in the Mesophotic Zone using a Modular Portable Artificial Reef Design	Lutjanidae) and octocorals (Alcyonacea) through placement and recovery of new hard bottom substrate onto the seafloor in the mesophotic reef environment that is 'seeded' with live captured, laboratory grown octocoral fragments and monitored for growth, recruitment, and reproduction. The 5 year pilot study extent will extend over the Pinnacle Trend in the northern Gulf of Mexico. Octocorals of the species known to be damaged by the spill (Swiftia exserta, Hypnogorgia pendula, Thesea nivea) will be captured from areas of high abundance using technical divers, analyzed		\$5,000,000
	Filling in the gap: Habitat utilization, range and movements of the eastern subgroup of Barataria Bay bottlenose dolphins	Sediment diversions along the lower Mississippi River are currently being considered as a method to create new marsh habitat in Barataria Bay, LA. These diversions will input mass amounts of fresh water into a primarily saline environment that host a variety of fauna, including the Barataria Bay bottlenose dolphins (Tursiops truncatus). It is thought there are three distinct sub-population of bottlenose dolphins in Barataria Bay. Previous research on the western and southern sub-populations have illustrated high sight fidelity towards Barataria Bay and exhibit minimal movements outside of the Bay. However there is little data on habitat utilization, range, and movements of the eastern subgroup, which are most likely to be affected by the freshwater diversion. We propose to assess population size, habitat utilization and range of the eastern-most subgroup of the Barataria Bay bottlenose dolphins. These data will be compared to currently existing data on Barataria Bay dolphins to fill in a known data gap for this unique group. Seasonal and temporal habitat utilization, habitat range, and environmental data will be collected by placing longer-term temporary satellite telemetry data loggers such as SPOTs on individual dolphins (nS50). Data loggers will be placed on a select number of dolphins during each summer and winter season over a 2 year period (total of 4 deployments). These loggers will transmit data via satellite link during each surfacing for near real-time tracking and monitoring. Four deployments is proposed to account for equipment malfunction or mortality so there will be working data loggers throughout a 2-year period. To obtain a population density estimates of the eastern subgroup, individual dolphins will be identified using a photo capture-mark-recapture techniques from a vessel-based platform. Capture-mark-recapture operations will be collected at each sighting to assess sighting rates (i.e., wind speed and direction, glare, wave height, etc.) and water quality parameters (i.e., salinity and temp	Plaquemines Parish	\$600,000
	Expanding seabird observer placements in support of the Gulf of Mexico Marine Assessment Program for Protected Species (GoMMAPPS)	Executive summary: A modest funding request of ~\$72K to the Gulf of Mexico Marine Assessment Program for Protected Species (GoMMAPPS) is requested to more than double spatial and temporal coverage in year 1 of this inter-agency program to better inform restoration actions and decisions for at least 25 injured seabirds listed as "offshore" in Table 4.7-3 of the Final Programmatic Damage Assessment and Restoration Plan (PDARP). Supplemental funding would increase total days surveyed from 90 to 190 in the first full program year, and would be leveraged with up to ~\$200K already granted annually for 3 years from Bureau of Ocean Management (BOEM) to the GoMMAPPS component for vessel-based seabird surveys. Proposed work conforms to all protocols and requirements under a GoMMAPPS Seabird Science Plan, and the interagency agreement established between BOEM and U.S. Fish & Wildlife Service (USFWS). Data collected will be used by BOEM to inform NEPA analyses, Exploration Plans (EPs), Development Operations Coordination Document (DOCDs), oil spill risk assessment (OSRA) models, and by the USFWS for Section 7 consultations and planning of O&G activities in the Outer Continental Shelf (OCS) to reduce or mitigate associated impacts to offshore seabirds. Supplemental funding for seabird observers is requested for GoMMAPPS program year 1 only, after which time the principal investigators will re-evaluate (and likely scale back) the scope of seabird observer placement during program years 2 and 3. Background: The Gulf of Mexico (GoM) region is critically important in affording breeding, staging, and wintering habitats for North America's migratory avian resources. Despite the numbers of energy-related platforms and cumulative level of oil and gas activity in the northern GoM region exceeding all other Bureau of Ocean Energy Management regions combined, limited information is still available about the species composition, distribution, and abundance of birds Gulfwide, particularly f or offshore seabirds. Consequently, such infor	N/A	\$72,436

Agency/Entity/ Person	Project Title	Project Description/ Summary	Project Location	Estimated/Proposed Project Cost
	Assessing recovery rates of deepwater organisms in the northern Gulf of Mexico through multigear examinations of species assemblages, community structures, distributions, trophic relationships and interannual variability in abundances.	of deepwater ecosystems in the northern Gulf of Mexico, we propose a survey that will deploy a suite of gear types at randomly selected sites between depths of 200 – 2000 m. As this project aims	N/A	\$18,000,000
	Microscale landers on mesophotic reefs	Documenting fish and invertebrate communities on mespohotic reefs using traditional oceanographic ROV's and research vessels, while successful, is an expensive undertaking. Doing so using deep diving techniques adds a large degree of personnel risk. There may, however, be a faster, cheaper, smaller methodology that may yield comparable results with much lower cost and less risk. Several recent convergences in technology have created the possibility of creating small, easily deployable mini-observatories that would detect telemetered marine life, while recording visual, audio, and physical data over a period of time before being recovered, at a relatively low cost. Vemco Amarix builds an acoustic telemetry receiver with a built in acoustic release (VR2AR). Meanwhile, multiple sources, such as the the Rasberry Pi Foundation, produce minicomputers which would be adaptable to the requirements of an ocean observatory. Mated together (embedding a cased Rasberry Pi, cameras, and sensors into a float around the VR2AR), would create a miniaturized, highly flexible, reusable ocean observatory capable of 500 m deployment, able to be hand launched and recovered from small craft, at a cost of around \$6000 each. By keeping the cost low, it would be possible to deploy landers in an array, greatly increasing the amount of data collected and increasing redundancy. Sport fishing charter boats are now capable of handling most wave conditions at speeds over 60 knots. By utilizing fast, stable charter boats, micro-rovs, and hand-launchable and recoverable micro-observatories, researchers could instrument many more mesophotic reefs at much lower costs. By designing the micro-landers around an open-source architecture system, incorporating a standard power package, open-source software, and easily sourced hardware, individual researchers could add whatever sensors they needed to their landers. Working in conjunction with the University of Florida Department of Computer and Electrical En gineering MIST Center, USGS would design, creat		\$2,250,000
	Gulf-wide Investigation of Juvenile Gulf Sturgeon Dynamics and Estuarine Habitat Use	A multitude of restoration projects have been proposed within the footprint of estuarine critical habitat for the federally protected Gulf Sturgeon (GS), thereby triggering regulatory provisions of the Endangered Species Act. Estuaries serve as winter foraging habitat for juvenile sturgeon, yet relatively little is known about the spatiotemporal patterns of estuarine habitat use, or the degree of preference for mesohabitats such as oyster reefs, seagrass beds, or mud flats. This information is critical for guiding projects through the Federal regulatory process, and for determining effective strategies for estuarine restoration to benefit the GS. Also unknown are patterns of recruitment, growth, and survival of juvenile GS, yet this information is fundamental to quantifying the success of Gulf-wide restoration efforts. Following an approach recently demonstrated in the Apalachicola River system, we propose to conduct a multi-year assessment of 1) the spatiotemporal trends in estuarine habitat use by juvenile GS via sonic telemetry and habitat mapping, and 2) trends in Age-1 juvenile sturgeon recruitment, growth, genetics, and survival using proven fisheries techniques across the following 5 GS populations and estuaries: Pearl, Pascaguola, Escambia, Apalachicola, and Suwannee. Most importantly, this project will provide the data necessary to evaluate the impact of restoration projects proposed within the critical estuarine habitat of S. Also of great importance, this project will establish the necessary baseline for determining whether restoration projects succeed at increasing the production of Gulf Sturgeon, and/or improving the growth rates and survival of juvenile GS in populations affected by the Gulf Oil Spill- the ability to directly measure the effect of restoration projects increasing the project will also reveal the effective number of spawning adults that successfully contribute to the next generation. This metric will help to evaluate the out come of restoration activities like fish passage/barrier r	St. Tammany Parish,Jackson County,Santa Rosa County,Gulf County,Dixie County	\$1,150,000
	2018/19 update of NRDA mesophotic reef ROV studies	In 2010, 2011 and 2014, USGS WARC researchers conducted ROV cruises at a series of mesophotic reefs along the NE Gulf shelf edge, from Louisiana to Florida. Changes in fish and invertebrate communities were documented post-Deep Water Horizon, compared to ROV footage obtained at the same reefs between 1997 and 2003. This data was the basis of the PDARP Mesophotic reef section. In 2011 and 2014, detailed images were made of individual corals denoted with anchored markers. It would be necessary, in order to design restoration efforts for mesophotic reefs, to revisit the same sites in 2018/19, to document changes in fish and invertebrate fauna and density, and compare and contrast to the 2011,2012, and 2014 data. If the reefs are recovering on their own, then active restoration will not have to be undertaken, necessitating only continued monitoring of the system. If, on the the other hand, revisiting the sites shows that some components of the ecosystem are not returning on their own, then restoration targets will be able to be set, and plans for active restoration made.		\$3,825,000

Agency/Entity/ Person	Project Title	Project Description/ Summary	Project Location	Estimated/Proposed Project Cost
	The complete picture using high resolution digital imagery	High resolution digital Imagery has the ability to fill data gaps and research needs in a wide variety of subject areas in a very quick and efficient way. In the past 9 months, 3 surveys have been carried out in the New York offshore planning area, an area covering 43,000 km2. Two of those surveys have complete datasets georeferenced and partially available to view through a publicly available web portal (https://remote.normandeau.com/nys_public_data.php). Information in the public view includes locations of over 15,000 birds, their flight height and direction of travel of over 2000 marine mammals, 600 turtles, 1000 large bony fish, 900 cartilaginous fish, and nearly 7000 fish shoals. All are mapped and information is available to be filtered by species, making it possible to associate species presence with sea depth and other important covariates. Jelly fish are visible in the imagery, and also collected and mapped. Although these to boating traffic. In the fall survey, active gill net, trawler, commercial shell fishing, and recreational vessels were identified and mapped. Although these net available in the public view, they contribute a key piece of the puzzle of what is where and why. These kinds of data are exactly what are needed in the Gulf of Mexico. to form a complete picture of how the Gulf is being used. Data collected now can be used to monitor the future success of failure of the many projects that are currently targeted to improve the overall health of the ecosystem and maintain and turtle densities were under-recorded by between 4x and 10x when data were collected by visual methods using low altitude aircraft or boats. Primary reasons for this were repulsion from the survey vessel (i.e. the animals dived), and opacity of the water column from an oblique view (boat observers can't see down). The behavior of marine mammals is also influenced by vessel traffic. The self the figure survey week of thying birds (https://remote.normandeau.com/nys_overview.php). Vast areas of the Gulf of Mexico. Sectes,		\$5,000,000
	Unified Gulf of Mexico Benthic Habitat Map	Habitat maps of varying quality and coverage exist in different federal, state, industry, and academic repositories, yet habitat mapping coverage in the Gulf of Mexico – particularly of deepwater areas – is far from complete. Traditional acoustic mapping techniques (e.g., multibeam and sidescan sonar, LIDAR, other remote sensing), groundtruthing, and other direct benthic data collection and processing methods have been deployed sporadically and opportunistically in the Gulf of Mexico, due in large part to their high cost. DWH injury assessment and restoration have created a new urgency for, and new partnerships around habitat mapping. This project will bring together an inventory of existing data, and establish a community through which we can share, reprocess, digitize and modernize this information in support of a single baseline map to serve as source information for activities to come (including a collaborative partnership or community of practice for data sharing and prioritization of future habitat mapping efforts).		\$500,000
	Impact of Exotic/Invasive Scale on Estuarine Phragmites Marsh on Delta NWR	The Mississippi River birdsfoot delta provides habitat for a wide array of estuarine and open ocean dependent species of birds, fish, and invertebrates. Hydrologic disruptions and coastal erosion of the estuarine marshes have led to large losses of this important habitat. This loss is expected to increase and accelerate with the recent arrival of an invasive scale insect which attacks roseau cane (Phragmites spp.). Roseau cane is the dominant vegetation type over many tens of thousands of acres on Delta National Wildlife Refuge (refuge) and throughout large portions of coastal Louisiana. These marshes stabilize and protect the muck soils found in many areas and consist of a matrix of both submerged aquatic vegetation and emergent marsh vegetation. These habitats provide spawning and nursery habitat for a number of coastal and open ocean species of fish and invertebrates including several commercially important species such as white and brown shrimp and blue crab. Project is in an area and marsh type directly impacted by the Gulf Spill. This project would build upon a three (3) year study completed in the fall of 2016 which tracked the growth and health of roseau cane in select areas within the refuge. These areas have recently been invaded by the scale insect and represent a unique opportunity to track the fate and potential recovery of roseau cane through both pre- and post-infestation data. Project would provide for 2 aerial overflights to map extent and possible future spread of impacted areas. It would also provide for the collection and analysis of 3 years of vegetation data designed to track the health, growth, fate, and possible early recovery rates of impacted marshes. Initial study was funded by private industry and through in-kind contributions of NOAA and the USFWS. Contributions toward initial study included: Private Industry - \$100,000.00 NOAA - In-kind services of personnel for field investigation, project design, sampling protocols review USFWS - in-kind services of personnel	Plaquemines Parish	\$100,000
	Facilitating Open Ocean project support: Peer review, project evaluation, stakeholder facilitation, and administrative services for bird restoration in Deepwater Horizon Trustee Implementation Groups	Executive summary: Restoration programs exact an adherence to statutory obligations as well as public accountability, transparency, and participation in the process itself. Terra Mar Applied Sciences, LLC, proposes to adopt and apply an administrative model used effectively by the Exxon Valdez Oil Spill Trustee Council to furnish peer-review, project evaluation, and other support services for program components of the Open Ocean (and potentially other) Trustee Implementation Groups (TIGs) that oversee bird restoration after the Deepwater Horizon incident. Scope for expertises, accountability, and transparency, and rely substantially on existing stakeholder networks to enhance synergies for optimizing long-term restoration success. Roles and responsibilities for Terra Mar would include: 1) designing and conducting an independent, expert peer review system for avian monitoring, research, and/or restoration projects on behalf of TIG(s); 2) evaluating the recurring or completed bird restoration projects on behalf of TIG(s); 3) building and facilitating a network of or actitioners to work collaboratively towards the TIGs' identified restoration goals; and 4) organizing and/or hosting workshops, symposia, or conference sessions to report out the TIGs' restoration achievements in publically-accessible venues. All decision-making authority for restoration projects and funding allocations would reside solely with the TIGs. Terra Mar would furnish regular, expert gualator, to TiGs about priority-setting methodology, furnish design input on crafting requests for proposals (RFPs), and help craft criteria for proposal extra and sense of ownership in the restoration outcomes for open ocean bird species. Rationale: Dimensions of the Deepwater Horizon blow out and the subsequent oil spill, both temporally and spatially, were such that birds and their habitats were affected over an unprecedented geographic scale. Consequently, achieving restoration under these particular conditions is fraught with substantial logistical obstacl	n/a	\$1,511,725

Agency/Entity/ Person	Project Title	Project Description/ Summary	Project Location	Estimated/Proposed Project Cost
	Restoration in Place Strategy for the Deep-sea Soft-Bottom Benthos: Long-term Monitoring to Support Restoration Efforts	The Deepwater Horizon (DWH) incident in the northern Gulf of Mexico (GOM) occurred on April 20, 2010 at a water depth of 1525 meters, in Mississippi Canyon Block 252, releasing an estimated 3.19 million barrels of oil over the following 87 days. As part of the Natural Resource Damage Assessment (NRDA) process, a study comprising three field surveys (2010, 2011, and 2014) was conducted to identify effects of the spill on the deep-sea, soft-bottom benthos and sediment quality. Results revealed a zone of severe to moderate impacts on biodiversity linked to the DWH wellhead that persisted through 2014. Thus, an obvious restoration goal for the deep sea is to return biodiversity and other key benthic attributes to normal reference-range conditions. It is hypothesized that burial of the damaged habitat by natural deposition processes will cap the damaged sediment and restore the benthos to background conditions. The obvious question is: how much sediment is needed to cap the DWH contamination, and long will this take? Based on the NRDA studies, 95% of the benthos is within the top 10 cm of sediment. A rene examination of deep-sea sediments in the area of the 1979 lxtoc spill, found 4 cm of fresh sediment on top of the damaged sediment. Using this rate, it is hypothesized that it will take another 65 years to have a total of 10 cm at the lxtoc site, which implies it takes about 100 years for deep-sea as ediments to recover naturally. Thus, the restoration strategy for deep-sea as off-bottom benthos must be a long-term study to monitor the recovery rate and verify that this assumption is correct. Now is the time to begin planning specific projects for the open ocean and deep-sea benthos. because the Damage Assessment and Program Restoration (DARP) report is complete and the Open Ocean Restoration activities are being developed. However, two challenges exist: (1) rates of change in the deep sea are very slow, and (2) we know very little about temporal dynamics, or tear-to-year variability. Thus, the proposed sampling st		\$52,000,000
	Delta National Wildlife Refuge Hydrologic, Shoreline, and Estuarine System Restoration	The Mississippi River birdsfoot delta provides habitat for a wide array of estuarine and open ocean dependent species of birds, fish, and invertebrates. Hydrologic disruptions and coastal erosion of the estuarine marshes have led to large losses of this important habitat. This loss is expected to increase with the recent arrival of an invasive scale insect which attacks roseau cane (Phragmites spp.). The major passes or channels of the delta have infilled with material for a number of reasons and now prevent the seaward flow and deposition of river sediments into receiving ponds and bays. Project would dredge the major passes which bisect the delta, restoring hydrologic flow and sediment transport, and deposit that material in a manner which rebuilds and stabilizes eroding shorelines on the seaward edge of the delta. Project would enhance transport and natural deposition of river sediments while protecting existing shorelines and estuarine marshes. Newly created shoreline/islands provide nesting, loafing, and wintering habitat for a number of colonial nesting seabirds, shorebirds and other estuarine dependent species of birds. Protection of marshes and interior ponds and invertebrates including several commercially important species such as white and brown shrimp and blue crab. Project can be easily scaled up or down during each phase based on available funding and project contract costs. Project would be constructed in phases over the course of 10-15 years and would include areas on both Delta National Wildlife Refuge (USFWS) and Pass-a-Loutre Wildlife Management Area (Louisiana Department of Wildlife and Fisheries). Phase 1 would place material along approximately 4 miles of shoreline. Material would be placed unconfined and allowed to seek natural slope. Each mile of material placed in this configuration would create approximately 50 acres of subaerial habitat for a total construction of approximately 200 acres of subaerial habitat for a total construction of approximately 200 acres of subaerial habitat. In	Plaquemines Parish	\$10,000,000
	Migratory Species Studies	Expand Gulf of Mexico Migratory Species Pathways Mapping and Conservation Project with emphasis on migratory connectivity modeling, threats assessment, and the identification of habitat restoration needs including pelagic habitat. a. Objectives: Understand the most significant migratory pathways of fish, Sea Turtles, Marine Mammals, and birds in the Gulf of Mexico large marine ecosystem, and the habitats that their populations need to continue being viable; identify the most important threats to those pathways and habitats. b. Species group/habitat: Fish and Water Column Invertebrates, Sea Turtles, Marine Mammals. c. Description: Migratory species rely on multiple habitats to complete their life cycles. This project should: i. Assess the threats to species while migrating (along their pathways) in the Gulf of Mexico ii. Develop an optimized habitat portfolio using GIS and migratory connectivity models that identify the essential habitats to maintain migratory species populations throughout their life cycle and to guide habitat restoration and protection. iii. Support technological advancements in the development of biological tracking and oceanographic monitoring networks, such as acoustic monitoring networks, gliders including the development of migratory movement tracking networks and infrastructure across the Gulf. To do that it should fund: current or new establishment of scientific and management networks of practitioners assessing the movements of marine organisms (e.g., iTAG network of acoustic telemetry) and synthesis of a collaborative strategy for a Gulf of Mexico Animal Tracking Network. The project continues work previously completed the great importance of species migration to the Gulf ecosystem as well as the importance of continuing to com pile and analyze migratory pathways as an important decision-making tool for Gulf restoration. This project would accomplish the next phase of this work with particular emphasis on threat assessment and identification of the most critical migratory pathways for		\$1,200,000

Agency/Entity/ Person	Project Title	Project Description/ Summary	Project Location	Estimated/Proposed Project Cost
	Gulf MetaCode (GMeC): Next Gen Census and Long-Term Monitoring of Florida's Gulf Biodiversity	There are roughly 10,600 species of fish and invertebrates known from the Gulf of Mexico, over 9,000 of which are invertebrates. Although initiatives are providing an organized taxonomic and biogeographic framework to increase knowledge on the constituents of the Gulf of Mexico's faunal communities—i.e., what species are there and where they occur—there is not a centralized initiative that will link this framework to applied becological and management research. The link would be expertly identified voucher specimens with associated DNA sequence data, and the most efficacious applied biodiversity and fisheries research would involve using environmental sampling and metabarcoding to rapidly monitor biodiversity. This monitoring would inform policymakers on changes in species composition and relative abundance of the ecosystem through time. The two objectives of this project are: 1) to produce a DNA sequence library to identify species, and 2) to use this resource and new technology to rapidly assessments, and metabarcoding to the applicability of these data has spured large-cale initiatives to census biodiversity (Moorea Biocode Project and the International Barcode of Life Initiative). Building a DNA sequence library would involve using existing natural history collection material [FWRI and the Florida Museum of Natural History (FLMNH)] and comprehensive field sampling to census the Gulf of Mexico's biodiversity. Preliminary data from the east coast of Florida indicate that roughly 80 percent of species cance to identify dusing existing and the associated of biodiversity and fisheries research in perpetuity as a rapid identification to of the Gulf S fauna—prey items, cryptic species and of fish will be filled as well. The census will advance all associated voucher and locality data will be linked to existing cyberinfrastructure including BOLD, OBIS, Genbank, and ID)Bio for dissemination. Furthermore, the library will enhance the second component of the proposed project: monitoring Florida's Gulf contents or plan		\$939,000
	Marsh loss in Barataria Bay due to the Deepwater Horizon Oil Spill	Substantial coastal wetland loss caused by the Deepwater Horizon (DWH) oil spill were not included Natural Resource Damage Assessment. Studies published in 2016 and 2017 proved that DWH oiling dramatically heightened shoreline erosion, erosion magnitude increased with oiling severity, and oil related erosion distinctly differed from storm related shoreline erosion. These first-time findings were provided by a designed operational mapping system which used Synthetic Aperture Radar (SAR) data within a remote sensing and GIS processing structure. That system delivered a holistic representation of spatial and temporal trends of shoreline lateral movement that were not obtainable from ground measurements. A separate study also published in 2016 uncovered a pattern of backshore marsh density decrease that aligned spatially with shorelines that were heavily oiled the previous year. These results document substantial wetland loss due to DWH oil spill and possible latent detrimental response of marsh exposed to moderate oiling. While the mapping demonstration was highly successful, the extent and temporal duration were limited. The goal of this proposed project is to fully document marsh degradation and loss due to DWH oil in Barataria Bay from 2010 to 2016, and to chronic and storm erosion. In order to accomplish that goal, the project region will be extended from the northeast corner to include all of Barataria Bay exposed to DWH oil in 2010. The first project objective is to compile all needed field and image data to carry-out all mapping. SAR images used to conduct the previous studies were collective is to produce high-fidelity 2-m ground resolution SAR images that are then mosaicked to form yearly 2009 to 2016 georeferenced maps of the Bay. The third objective is to produce yearly SAR-based shoreline lateral movement from year to year. The fifth objective is to create yearly maps of marsh density and year-to-year change maps. Produced maps, tables and analyses will substantially increase the direct morphological i	Plaquemines Parish	\$550,000
	Development of Tools to Operate the Mid- Barataria Sediment Diversion For Maximum Sediment Delivery and Minimum Freshwater Input	The mid-Barataria Sediment Diversion will reconnect the Mississippi River to the adjacent estuary. This area of freshwater and brackish marshes has been degrading since the construction of leves along the Mississippi River that has reduced inputs of freshwater and sediment to these wetlands. The combination of subsidence and regional sea-level rise has resulting in the loss of land and habitat. Input of sediment and freshwater from the diversion is anticipated to reduce and in places reverse these losses. The diversion management goals are to maximize sediment movement while minimizing the amount of water diverted. The diversion project is scheduled for completion in 2022, at a cost of \$1.3B. The effectiveness of the diversion is dependent upon many issues and processes. Most importantly, the project must enhance mineral sediment deposition in marshes brought about by increased footing and nutrinet loading. Studies of prior diversions indicate that the impact area of increased water levels may greatly exceed that of deposited sediment. Many marshes consist of high-porosity organic material and additions of mineral-based sediment may infiltrate pore space (thereby increasing bulk density), rather than create an immobile layer on the marsh sufface that contributes to vertical accretion. Freshwater marshes are sensitive to saltwater intrusion, while brackish and saltmarshes in the above described ways, nutrient transport directly to the northern Gulf of Mexico could be reduced and possibly result in a reduction of the areal enitor. The current science available to prolonged periods (a week or more) of continuous flooding, marsh vegetation in unpredictable ways. While diverted river water may impact the estuary and marshes in the above described ways, nutrient transport directly to the northern Gulf of Mexico could be reduced and possibly result in a reduction of the areal extent of the hypoxic zone. The current science available thus suggests that benefits of the mid-Barataria diversion may be optimized by maximiz		\$3

Agency/Entity/ Person	Project Title	Project Description/ Summary	Project Location	Estimated/Proposed Project Cost
	Ecological responses to freshwater diversions in Barataria Bay and surrounding areas	Louisiana is moving forward with the design, engineering, and construction of several large-scale sediment diversions adjacent to the Mississipip River. More information is needed to understand the nature and degree of ecological changes that can occur in receiving estuarine environments and for such predictions. We propose to assess estuarine health at sites near Fort Saint Phillip where passive breaches in the Mississippi River levy have resulted in large influxes of freshwater into the lower sections of Breton Sound. Biological, chemical and physical (habitat) characteristics will be measured in response to the long-term influx of freshwater and sediment from the Mississippi River, as opposed to sites isolated from any direct river water influx. Conditions at these sites will be compared to those adjacent to, and downstream of, the proposed outfall of the mid-Barataria diversion. The intent of our multi-parameter, inter-disciplinary design is twofold (1) to document baseline conditions for the Barataria Bay estuary. Moreover, by way of these observations across the fresh-to salt water gradients, models will be applied to the data for use in predicting the likelihood of changes for other estuarise receiving diverted freshwater. The null hypothesis is that biological, chemical, and physical conditions or wester Mississippi River, wate gradient will be compared using integrated data and ecological modeling. Over a period of 3 years, 12 sites, approximately spit between the eastern and western Mississippi River will be sampled. Monthly data will be collected on nutrients, suspended sediment, and chlorophyll a. with concurrent field readings on dissolved oxygen, pH, salinity, conductivity, and turbidity. Sediment accumulation will be ureas ured and samples analyzed for organic compounds and metals, annually. Each spring and fall (under similar tidal conditions), water current (direction and velocities) will be measured with Accoustic Doppler Current Profilers (ADCPs) at transects to determine hydrologic character	Plaquemines Parish	\$1,360,000
	Predicting Oiled-Marsh Erosion through Integration of Field Observations, Hydrodynamic Modeling and Remote Sensing of Coastal Wetlands	Currently there are no predictive tools that can be used to assess and predict the long-term impact of the oil spill on marsh edge erosion and wetland shoreline stability. One of the reasons for the absence of a predictive model for oiled-marsh erosion is the disparity and disconnect between the physical, biological, and chemical data as well as various studies. From coastal restoration and protection berspective, there is a critical need to improve the fundamental understanding of marsh edge erosion under various physical and ecological conditions such as wave energy, soil strength and vegetation biomass to develop a more robust predictive tool for the Coastal Master Plan. The goal of the proposed project 1) to collect and integrate field observations, numerical modeling results and remote sensing data aimed at developing a reliable model for the prediction of oiled-marsh edge erosion, which will serve as a useful tool for assessing the long-term resilience of coastal marshes in Louisiana and beyond. To achieve this goal, three objectives are formulated for the proposed project: 1) to collect and integrate wetland soil, vegetation, hydrodynamic, marsh edge erosion of oiled wetlands for assessing the long-term impact of the oil spill on coastal wetlands in the norther Mulf of Mexico. We hypothesize that 1) coastal wetlands prive as account of the resistance capacity against wave-induced erosion, 2) the accelerated, permanent marsh fringe zone negatively impacted by the oil spill educe the shear strength of soil and vegetation or the resistance capacity against wave-induced erosion, 2) the accelerated, permanent marsh edge erosion reduces the sediment trapping capability of small marsh silands and increases wetland loss; and 3) the oile-dharnarsh edge resion of oiled wetlands and increases and soil physical and ecological parameters such as organic matter and buk density; 3) conduct detection of remotely sensed shoreline erosion rate and aboveground biomass and soil physical and ecological parameters such as org		\$950,000
	Revision of the seagrass guidelines document: a support tool for restoration of seagrass impacts in the Gulf of Mexico	The 1998 seagrass guidelines document has emerged as a foundation reference guide for use by regulatory agencies and applicants in the Gulf of Mexico (GOM) and worldwide. Frequently, regulatory guidance is quoted directly from the document. As such, it is critically important to the successful management of the GOM seagrass resource that such a decision support tool provides the best science. However, this document is now significantly out of date (approaching 20 years), and a revision is required. Moreover, ~85% of the seagrasses in the conterminous U.S. lie within the waters of the GOM, making the need for updated information in the GOM especially pressing. Since 1998, over 2,000 seagrass-related papers have been published, with 366 reporting directly on seagrass restoration. Much of this work has fundamentally changed our understanding of seagrass biology and ecology and how seagrass restoration is approached. This information needs to be synthesized and unified with the previous guidance to provide an up-to-date and state-of-the-art seagrass restoration guidance document for the GOM. For the revision, emphasis will be placed on "how-to" guidance, including addressing frequently asked questions of policy, planning, methods, monitoring, and evaluation of success. This will be achieved by revising the 1998 document structure as well as through consultation with stakeholders, including practitioners and state and federal regulatory staff throughout the GOM region. Through that consultation, the addition of instructive case studies and call-outs highlighting instances of particular relevance will be provided throughout the text. Similarly, the document outline and content plan will be reviewed by key stakeholders. The core task is straightforward but also requires the most effort—namely reading, interpreting, and synthesizing the literature (both previous and new since 1998) and writing the revised document. Special assistance is requested for the genetics revise. Notably, the lead author for the 1998 landmark p		\$700,000

Agency/Entity/ Person	Project Title	Project Description/ Summary	Project Location	Estimated/Proposed Project Cost
	Assessing the Ecological Connectivity of Gulf Environments	Assess the role of ecological connectivity in the Gulf including between the nearshore and offshore marine environments, for anadromous fish, and among coral reefs. and evaluate the role of nearshore habitats as nursery and foraging areas for offshore fish, water column invertebrates and turtles, of anadromous fish runs in the past and future Gulf ecosystems, and the relationships among coral reefs. a. Objectives: Identify the near-shore, freshwater, and coral reef environments that are most critical to protect and sustain populations of a variety of Gulf species that spend part or all of their life cycle in the open ocean. b. Species group/habitat: Fish, water column invertebrates and sea turtles. C. Description: It is critical to integrate the linkages between the near-shore, freshwater, and offshore environments in the design, development and monitoring of coastal and offshore habitat restoration investments. To do that studies should: i. identify and prioritize protected waters and nearshore environments (e.g., bays, estuaries, etc.) that contribute in maintaining populations of offshore endangered, commercial, and recreationally important species. This project should merge oceanographic and coastal biophysical, use and management information and develop a model of interactions (linkages) and produced scenarios to guide marine use and conservation planning. ii. Evaluate the potential for and impact of restoring anadromous fish runs in Gulf rivers on Cluding the potential for once and produced scenarios to guide marine use and the role of anadromous fish runs and pr opose strategies for reducing or removing those impediments where cost-effective, 3) Propose other actions to restore historic populations of anadromous fish. This project should assess the similarities, connectivity and threats to these communities in the norther Gulf. To do that it is necessary to: compile multiple sets of biophysical data for these areas, assess the ecological relationships among their species. Outcomes of this project should		\$1,300,000
	Dock and Sea Wall Reef Ball® Habitat	Docks and seawall have historically been viewed a significant developmental impacts to the coastal environment. These areas generally have a lower overall species diversity and abundance of finfish, invertebrates, and aquatic plants when compared to surrounding natural areas. The general characteristics of seawalls is a high energy zone where water continually scours the bottom restricting natural community formation, while docks have been shown to dramatically reduce the available sunlight and increase sedimentation. These types of environments are not conducive to increasing natural community structures. The addition of Reef Ball® habitat to approved docks, piers, and seawalls not only provide physical protection in the event of seasonal storms but can increase the recruitment and survivability of juvenile finfish and invertebrate populations. These structures have also been shown to provide ideal settlement substrates bivalves, corals, and macroalgae increasing natural nutrient cycling and reducing turbidity. Cleaner less turbid waters have been correlated to increased species diversity and abundance worldwide and could constitute a significant step in the conversion of sterile mammade structures into a more natural living shoreline. Addition of these habitats could help mitigate shoreline development that would normally not be directly used by native finfish and invertebrates. Starting with Phase I, Reef Innovations would provide a crew to survey public docks and piers determine suitability for the individual areas for enhancement. The criteria for suitability will be developed in conjunction with the regulatory agency ensuring compliance with local, state and federal guidelines. Reef innovations will develop a site plan for each deployment based on the site criteria and deploy the units to maximize structural protection and species recruitment. The addition of the Reef Ball Habitat units will immediately reduce water flows through these areas and provid e estellement areas for the finfish and invertebrate		\$1,000,000
	Channel Marker Reef Ball Micro-Habitats	States, Counties and municipalities have channel markers they are responsible for maintaining under their USCG channel marker permit. Deployment of a Reef Ball® on each channel marker would provide increased micro habitat for finfish and invertebrate recruitment throughout the Gulf of Mexico. Production of Reef Balls is provided by Reef Innovations in Sarasota, FL. or the regional production sites (RPS) proposed for the area. This project can be run through the Reef Ball Foundation which is a 501(c) 3 publicly supported nonprofit and international environmental NGO working to rehabilitate marine reefs. This has proven beneficial where nonprofit organization involvement is desirable. The Reef Ball Foundation's mission is to rehabilitate our world's ocean reef ecosystems and to protect our natural reef systems using Reef Ball artificial reef technologies. A proposal has been submitted for funds to set up "Reef Ball Production Sites" in the Panhandle and Big Bend regions in Florida as well as proposals for sites in Texas and Mississippi. This would reduce the cost of deliver modules to the various projects in the region and reduce the cost per microhabitat unit. For this project, a crew of 3 workers could work their way across the state or region installing the micro habitats over a period of 3 to 10 years, or the units and deployment training could be supplied to the individual county for implementation. Reef Innovations would provide the product and quality control of the project. Local port authority could provide the labor with a crew normally installing markers. Reef Innovations Government Organization Permitting Follow up Survey, Reef Innovations has the right to make a full survey yearly, or an approved researcher appointed by Reef Innovations Government organization will provide survey reports to Reef Ball save a proven track record for providing habitat for juvenie finfish and invertebrate recruitment. These are three protocols for placing the units: 1. Unit incorporation during marker replacement as		\$613,500

Agency/Entity/ Person	Project Title	Project Description/ Summary	Project Location	Estimated/Proposed Project Cost
	Reef Innovations Reef Ball regional Production Sites	Restore Act's has created a wide area multi county combination of projects that are: restoring coastal habitat, creating oysters or restoring oysters, creating new snorkeling reefs, improving coastal living shoreline and adding deep water habitats along the coast of the Gulf of Mexico. Many projects have been proposed to deploy artificial reef modules with various objectives, rather than each community, county or non-profit organization having to work out a purchasing agreement this project would provide local jobs building the Reef Ball modules for deployment. The Reef Ball Regional Production Site is designed, to create local jobs, and reduce the overall cost of production and delivery of reef modules thus becoming more cost efficient. Rather than numerous projects having to handle the purchases of product that is needed, state funds from the 5 States could support production at additional Reef Ball Regional Production site is designed. The reducting the delivery cost even more. Reef Innovations has years of experience setting up worldwide remote production sites. Reef Innovations would be responsible for setting up, and the quality control of Reef Ball production site using local labor. Funds drawn from the grant would be the amount of the sales price of the actual number of modules produced during that week. Reef Innovations would contract from a labor objectives. Verification of deployment site, numbers of units and objectives. 1. All sites using Reef Balls are expected to provide monitoring. A link to Monthly summaries by the organization in charge of the project will be emotioring of the modules to the devial provide for research and evaluation. Technical Feasibility 1. Building Reef Balls close to the deployment site can reduce the unit cost when projects are using large quantities of Reef Balls. 2. This is the most feasibility way to provide Reef Ball modules to various areas around the 5 Suff State. 3. By stockpilling the modules for distribution to approved environmental groups, county Artificial Ree		\$3,340,000
	Pelagic Longline Gear and Vessel Transition Program in the Gulf of Mexico	The Gulf of Mexico is the primary spawning ground of the western Atlantic bluefin tuna population, a stock depleted to just 55 percent of the 1970 level. The oil spill occurred at the peak of the 2010 spawning season in the bluefin's northeastern Gulf spawning hotspot. Scientists estimate that the spill degraded 10 to 50 percent or more of the bluefin's known Gulf of Mexico habitat and further study has since confirmed that the spill damaged Atlantic bluefin tuna health, particularly among the early life history stages. The Gulf of Mexico pelagic longline fishery results in harmful bycatch of bluefin tuna and approximately 80 other species, including billfish, endangered sea turtles, and depleted sharks. Government catch data from 2007-2009 indicates the fishery killed 43,245 non-target animals, including 6,009 lancetfish, 5,844 dolphinfish, 2,747 escolar, 1,745 sharks and rays, 858 wahoo, 794 billfish (marlin, sailfish, spearfish), 612 bluefin, and 169 bigeye tuna, and interacted with 137 leatherback and 17 loggerhead sea turtles. Actual mortality is much greater as only an average of 22% of the hooks set were observed. Based on their shared habitat preferences with bluefin tuna, it is possible that many of these species also suffered similar interactions with and injury from the spill. A voluntary pelagic longline gear and vessel transition program can help mitigate such impacts to the benefit of Gulf fishermen. The program will provide fishermen with selective alternatives to PLL, including green stick gear and swordfish buoy gear, as well as training and financial assistance to help them learn to fish and optimize application of these gears. These efforts would be complemented by a strong monitoring program to record catch, effort, and economic data, an d, ultimately, to measure the benefits of this project over time. This concept enjoys broad support from PLL fishermen, recreational anglers, and environmentalists. Project Cost: The cost of the project depends on how many Gulf of Mexico pelagic longline fis		
	Open water restoration for nesting fisheries, water birds, and foraging waterfowl	Construct a dedicated dredge fill of open water lands on private lands west of Lake Rd with possible terrace inclusion. Plant marsh grasses in new fill area and on terraces. Interior ponding and, to a lesser extent shoreline erosion, are the major causes of wetland loss in the project area. From 1974 to 1990 marsh loss rates averaged approximately 35 acres/year. Those high loss rates are associated with hydrologic alterations which allowed saltwater to penetrate the fresher marshes. In addition, the passage of Hurricane Katrina also contributed to the loss of as much as 3.6 square miles of wetlands within the project area. During the transition to a more brackish plant community coupled with the storm events of 2005, large ponds have formed. A narrow strip of land separates those ponds from Lake Pontchartrain. Although the shoreline erosion rates are relatively low, the shoreline is already breached in several areas, and marsh loss in the interior ponds is expected to increase as the shoreline is breached. The primary goal is to re-create marsh habitat in the open water areas and nourish adjacent deteriorating marsh. This project will afford the communities along the north shore, such as Lacombe, storm surge protection. The project size could be scaled differently if needed. Borrow material might be taken from Lake Pontchartrain. The area can support a large number of wintering waterfowl, including horned grebe and common loon, various gulls, terns, herons, egrets, and rails. The area has been designated as an Important Bird Area by the American Bird Conservancy. Restoring these marshes in private lands within Big Branch Marsh NWR along the north shore will help to protect fish and wildlife trust resources dependent on marsh habitats. Containme nt dikes would be constructed to achieve target elevations. Up to 16 million cubic yards could b used in the area to create marsh habitat to fill a target elevation of 1.4 feet NAVD88.	St. Tammany Parish	\$21,000,000
	Close-kin Mark Recapture as a Tool for Estimation of Spawning Biomass in the Gulf of Mexico Bluefin Tuna Population	The western Atlantic bluefin tuna (WBFT) population sustained injuries from the Deepwater Horizon (DWH) oil spill since the Gulf of Mexico is its only major spawning ground and the spill occurred in one of the spawning hotspots during the peak spawning season. The DWH Damage Assessment estimated that billions of bluefin larvae were killed, in part due to documented cardiotoxicity, with injury up to 4 million kg for large tunas. As part of the restoration plan, adaptive management has been prioritized, including collection of fishery-independent data to better understand status and trends. Close-kin mark recapture (CKMR) is a new method which uses next generation genetic techniques to match parents and offspring to estimate spawning abundance in situations where traditional assessment methodologies are highly uncertain. This is certainly the case for WBFT. The method proceeds as follows: randomly sample juveniles and adults, use next-generation sequencing to obtain a unique genetic signature for each parent and each juvenile, and count the number of matches, or Parent–Offspring Pairs (POPs). Traditional mark-recapture population estimate and estimate survival of parents when their progeny are identified over multiple years. To deal with sampling complexities in cases like WBFT, it is also necessary to look for Half-Sibling Pairs among juvenile samples. A pilot project is underway to collect samples of larval, juvenile, and adult WBFT to determine the best approaches for sample collection and genetic analyses. In this study, we propose to collect the remaining number of POPs. This information will give us an accurate count of the number of individual adult WBFT for the first time, helping scientists and managers to determine how to successfully rebuild this depleted population, which sustained further injury from the DWH spill. The CKMR results will be incorporated in the management strategy evaluation being developed by an international team to design a more effective and efficient harvest strategy that will ben		\$350,000

Agency/Entity/ Person	Project Title	Project Description/ Summary	Project Location	Estimated/Proposed Project Cost
	Little Lagoon Multiple Site Living Shoreline Restoration	Living shoreline quantity and quality in Little Lagoon has been severely impacted by ever increasing population density and property modifications such as bulkheads and piers. Coastal expert Scott Douglas has estimated over 50% of Little Lagoon has a hardened shoreline. Of the remaining 50% of Little Lagoon that remains unhardened, 2/3 can be found within the boundary of Bon Secour National Wildlife Refuge (BSNWR). Ultimately, the Lagoon is showing signs of stress due to the reduction of natural shorelines, inadequate flushing, high bacteria levels in parts of the Lagoon, and increasingly frequent and dense harmful algal blooms (HABs) throughout the Lagoon. Nutrient sources are significant and should be remediated. Flushing is part of the solution but another is nutrient removal via natural vegetation and filter feeders, such as mussels, that can both be found in functioning living shorelines. Shoreline loss/erosion is another chronic issue for properties along the Lagoon. Although efforts to keep oil out of the Lagoon during the Deepwater Horizon (DWH) oil spill were successful, some unintended consequences were noted. Heavy rain fail during the latter part of the multiple pass closure period resulted in high water and infrastructure damage (sea walls/bulkheads, piers, roads, etc.). An opportunity exists to improve water quality in the lagoon, return shorelines to a natural state, repair roads/shorelines and "showcase" methods to improve the health of the Lagoon and remediate problems. Little Lagoon Preservation Society, the City of Gulf Shores, and the BSNWR would like to work in partnership to conduct several shoreline restoration projects: 1) restore .3 miles of shoreline along that waterfront are ample evidence of eroding shoreline. Restoration would include a combination of evaluation, planning and implementation of a living shoreline project. The specifics of the living shoreline project would be finalized during the evaluation and planning process. However, the living shoreline restoration project is li		\$950,000
	Presence, Potential Sources, Behavior and Fate of Endocrine Disrupting Chemicals in Northern Gulf of Mexico Estuarine Systems	This project will conduct the first detailed sediment, surface water, suspended organic matter, and sediment pore water assessment of northern Gulf of Mexico estuarine systems to identify the presence, potential sources, and physicochemical mechanisms controlling the behavior and fate of complex mixtures of known or suspected endocrine disrupting chemicals (EDCs) in these systems. EDCs are natural or synthetic compounds which, even at trace exposure levels, can alter early development in vertebrates and invertebrates and cause serious effects later in life or even in successive generations. Known or suspected EDCs include many compounds used in or produced during oil and gas exploration/production; some of the more recalcitrant compounds associated with raw crude oil are known/suspected EDCs. EDCs can easily pass into ecological systems and are often persistent; moreover, the consequences of exposure are markedly different from how we usually think of exposure to environmental contaminants. At the levels found in natural systems, EDCs do not destroy cells or attack DNA. Rather, they target a developing organism's chemical messengers (hormones) and the messaging network (endocrine system). Organisms living in estuaries are particularly vulnerable to the effects of EDCs, mainly because estuaries are intrat sinks for contaminants transitioning from terrestrial to marine ecosystems. Estuaries are among the most productive biomes on earth; nearly 50% of the word's population lives or works in close proximity to estuaries. Consequently, estuaries attrates although it is known that some EDCs are present in these systems and that some estuarine organisms show signs of EDC word. Moreover, most did not consider mixtures of EDCs likely to be encountered in estuaries, nor were their methods of chemical analysis capable of detecting or quantifying EDCs at trace levels. Also, none considered sediment pore water as a partitioning phase, and none attempted to quantitatively link EDC partitioning behavior os satistaries and fun		\$2,000,000
	Understanding the use of Fish Aggregating Devices to enhance the conservation of tunas and protected species			\$400,000
	Barataria Bay Rim Shoreline Protection	This project is to protect shoreline with 740-Geo-TECH-Jetti's Units. The project is a nominee PPL24 with CWPPRA, to create 232 acres of marsh with dredge material. The South shoreline is open to wide open water and should be protected with a barrier. We propose to install 740 Geo-TECH-Jetti Units above the water line, (as determined by official government determinations) Our Geo-TECH-Jetti units are filled with dredged material sourced from near the installation. Within a prepared area on top of the Geo-tech containers are Root-Zone Humus-filled, (RZHO), biodegradable containers. The RZHO-filled containers are planted with mature native marsh grasses and other select native plants. Our specialized method, proven in several previous deployments, ensures highly energetic and sustained plant growth, while providing shoreline force protection. Our proven methods allow for replacement of rock as stabilization means. Using our proven methods, we ensure rapid reestablishment of habitat. Shellfish, fin-fishes, invertebrates, and other vital coastal organisms are able to reestablish populations. Installing our Geo-TECH-Jetti units, we accomplish rapid rebuilding of the entire food-web, by providing the multiple benefits. (1) We can provide protection from sea-rise. (2) We ensure rapid establishment of native plants along shorelines, making possible rapid habitat establishment. (3) Our methods assure accretion, as the long, well-set units of Geo-TECH-Jetti prevent erosion. (4) The Geo-TECH-Jetties also provide protection from surface and sub-surface oil encroachment on shorelines and into adjacent marshes. (5) Shoreline areas of land, (marshes or barrier island shores), behind the rows of Geo-TECH-Jetti units are filled with dredged material has our process continues, the filled RZH and RZHO are applied to ensure fertility. The Geo-TECH-Jetti is set in place from barges. Trident plans to hire all local personnel for project.	Plaquemines Parish	\$1,556,400

Agency/Entity/ Person	Project Title	Project Description/ Summary	Project Location	Estimated/Proposed Project Cost
	West Whiskey Island Shoeline Protection	Install 1,548 Geo-TECH-Jetti Units above the water line, (as determined by official government determinations) Our Geo-TECH-Jetti units are filled with dredged material sourced from near the installation. Within a prepared area on top of the Geo-tech containers are Root-Zone Humus-filled, (RZHO), biodegradable containers. The RZHO-filled containers are planted with mature native marsh grasses and other select native plants. Our specialized method, proven in several previous deployments, ensures highly energetic and sustained plant growth, while providing shoreline force and sea-rise protection. Once set in place the Geo-TECH-Jetti units are stabilized with XX heavy duty PVC pipe, driven down 7 feet for firm hold, there are stainless steel rings on the bottom of units in three locations for PVC pass through. The PVC stabilization devices are designed so that they can be retrieved at a future time, when it may be determined that plant rooting and accretion has been achieved and our "hold" feature is no longer needed. Our proven methods allow for replacement of rock as stabilization means. Using our proven methods, we ensure rapid rebuilding of the entire food-web, by providing the multiple benefits. (1) We provide protection from sea-rise. (2) We ensure rapid establishment of native plants along shorelines, making possible rapid habitat establishment. (3) Our methods assure accretion, as the long, well-set units of Geo-TECH-Jetti prevent erosion. (4) The Geo-TECH-Jetti es also provide protection from surface and sub-surface oil encroachment on shorelines and into adjacent marshes. (5) Shoreline areas of land, (marshes or barrier island shores), behind the rows of Geo-TECH-Jetti units are filled with dredged material has our process continues, the filled RZH and RZHO are applied to ensure fartility. The Geo-TECH-Jetti is place from barges. Our Geo-TECH-Jetti Placement System makes it possible for us to position units efficiently, one in front of the other, and over lapping with space between them allowing existing		
	Goose Bay Shore lin protection	Restore the west bank above 'The Pen' south of Hwy 90 with Bayou Backer. All areas which are not suited to rock or hard heavy methods are now approachable. Ten to fourteen foot by six inch wide strips of 40 mil plastic are pulled from a roll, folded in half and shoved into the mud bottom 1.5 to 2.5 feet deep in to the mud. This leaves two 6 inch wide by 3 to 4 foot long 'blades' sticking up from the bottom and forms a 'plug'. The plugs are spaced 2 feet apart in swaths 16' to 24' wide eight to twenty feet from shore running the full distance. The plugs provide up to 60% wave energy damping, catch sediments and aquatic plants. The plants enhance shore protection and build up habitat. Cost, simplicity and effectiveness are the primary advantage for using Bayou Backer. I have an LSU wave tank study, a couple of test sites and a new State Coastal Use Permit for Little Vermilion Bay terraces.	Jefferson	\$675,000
	Goose Bayou	Restore the west bank above 'The Pen' south of Hwy 90 with Bayou Backer. All areas which are not suited to rock or any hard, heavy and costly methods are now approachable. Long strips of 40 mil plastic are shoved into the mud bottom 1.5 to 2 feet deep. This leaves two 6 inch wide by 3 to 4 foot long 'blades sticking up from the bottom. Placed 2 foot apart the collective 'plugs' damp waves, catch sediments and aquatic plants. These plants can begin to take root and build up habitat. Cost, simplicity and effectiveness are the primary advantage for using Bayou Backer. Please go yo my website for pictures and history! Thanks. Joe		\$650,000
	Bay Dogris Marsh Creation	Historic wetland loss in the area occurs in the form of interior marsh loss and shoreline erosion along Turtle Bay and Little Lake. The interior loss is caused by subsidence, sediment deprivation, and construction of access and pipeline canals. The Little Lake Coast 2050 mapping unit land loss rate for the period of 1983 to 1990 was 1.6% per year. The proposed project would create approximately 213 acres and nourish approximately 441 acres of marsh using sediment dredged from Little Lake. The dredged material would be fully contained. Containment dikes will be degraded as necessary to reestablish hydrologic connectivity with adjacent wetlands. In case the area does not re-vegetate on its own, the maintenance cost estimate will include funds to plant 25% of the created marsh at Year 3. The anticipated land loss rate reduction through the area of direct benefits of the project totals over 50% over the life of the project. The project would help to stabilize the very fragmented and vulnerable land mass that separates Barataria Bay from Little Lake. The communities of Lafitte and Barataria lie to the north of this important landmass, which provides a buffer to these communities against the impacts of surge from tropical weather events. Vital oil & gas infrastructure would also benefit from the reduced land loss in the area.	Jefferson Parish	\$18,300,000
	Barataria Bay Rim Marsh Creation	Historic wetland loss in the area occurs in the form of shoreline erosion along Barataria Bay and interior marsh loss. The interior loss is caused by subsidence, sediment deprivation, and construction of access and pipeline canals. Based on analysis conducted by USGS, loss rates in the area are estimated to be -0.615% per year for the period 1984 to 2011. Shoreline erosion along the northeast shore of Barataria Bay, in the area proposed to be addressed by this project, is approximately 3 to 4 feet per year. While this rate may not seem excessive, this reach of shoreline is very narrow and loss of this shoreline would connect Barataria Bay to a large lagoon, greatly altering the hydrology of the marsh. The proposed project would create approximately 232 acres and nourish approximately 322 acres of marsh using sediment dredged from Barataria Bay. The dredged material would be fully contained. Containment dikes will be degraded as necessary to reestablish hydrologic connectivity with adjacent wetlands. In case the area does not re-vegetate on its own, the maintenance cost estimate will include funds to plant 25% of the created marsh at Year 3. The anticipated land loss rate reduction through the area of direct benefits of the project totals over 50% over the life of the project. The project would help to stabilize the very fragmented and vulnerable northern rim of Barataria Bay. The communities of Lafitte and Barataria lie to the north of this important landmass, which provides a buffer to these communities against the impacts of surge from tropical weather events. Vital oil & gas infrastructure would also benefit from the reduced land loss in the area.	Plaquemines Parish	\$14,200,000
	Grand Pierre Island Restoration	This area is undergoing shoreline erosion, interior wetland loss, overwash, and breakup. The Gulf shoreline erosion rate has doubled from 1988 to 2006. Project area marshes also are being eroded at -11.8 ft/yr between 2003 to 2006 as well as being converted to open water from internal breakup. This project is the missing link in restoring the 14 mile barrier island complex. This project was initially brought forward as a potential project for CWPPRA PPL24. The project would restore 127 acres of beaches and dunes and create/nourish 229 acres of marsh. The project would use existing near-shore borrow areas, with a projected need of 1.45 million cubic yards. The purpose of the Project is to restore the missing link in the barrier island complex by restoring 127 acres of beaches and dunes and nourishing/creating 229 acres of marsh. The completion of this project would complete the restoration of nearly 14 miles of barrier islands in the Gulf which protect the rest of the Barataria Basin as a first line of defense for storm surge. The project will reduce the impacts of storm events on the Barataria Basin. Grand Pierre Island also provides important habitat for nesting shorebirds as well as migratory birds.	Plaquemines Parish	\$18,600,000
	Caminada Headlands Back Barrier Marsh Creation - 2	The Caminada headland has experienced some of the highest shoreline retreat rates in Louisiana, measuring between 55 and 65 feet per year from 1998 to 2010 (historically, up to 100 feet per year). At the same time, the area is also experiencing extremely high loss rates of interior marshes. As the barrier headland continues to retreat, overwashed sediment will be lost into newly formed open water and these land loss rates will be exacerbated. The project would create 257 acres and nourish 256 acres of emergent marsh using sediment form an offshore borrow site. This material would be placed behind approximately 4 miles of Caminada beach as the front containment, while using as much of the existing pipe canal levees and healthy mangrove marsh as feasible for containment. In areas where the use of the existing marsh is not possible, other tactics may be employed, such as the use of hay bales or a sheet pile. Where open water exists over longer distances along the proposed containment, borrow from the outside of the cell may be used. Total constructed containment (including earthen, hay bales, and sheet pile) will total 7,411 feet. Vegetative planting will occur on 50% of the project area. The marsh created will serve as a platform for the overwashed beach sediment to fall back against, rather than losing the sediment to open water.	Lafourche Parish	\$20,900,000

Agency/Entity/ Person	Project Title	Project Description/ Summary	Project Location	Estimated/Proposed Project Cost
	Caminada Headlands Back Barrier Marsh Creation - 1 (BA-171)	The Caminada Headland has experienced some of the highest shoreline retreat rates in Louisiana. Historically the shoreline has migrated landward at about 40 feet per year. Between 2006 and 2011, shoreline migration increased dramatically, exceeding 80 feet per year in near Bay Champagne and 110 feet per year in the Bayou Moreau area. The increased losses occurred in the wake of Hurricanes Katrina and Rita in 2005 as the breaches remained open for an extended length of time. The losses were exacerbated by Tropical Storm Fay and Huricanes Gustav and Ike in 2008. Significant prolonged breaches greatly increase the net export of sediment from the headland. In addition to the shoreline migration, the area is also experiencing high loss rates of interior marshes. As the beach and dune continue to migrate landward, overwashed sediment will be lost into newly formed open water and land loss rates will be exacerbated. The continued deterioration of Caminada headland threatens thousands of acres of wetland habitat as well as critical infrastructure, including Port Fourchon, LA Highway 1, and the lower Lafourche levee system. The goals of this project are to: 1) Create and/or nourish 430 acres of back barrier marsh, by pumping sediment from an offshore borrow site; 2) Create a platform upon which the beach and dune can migrate, reducing the likelihood of breaching, improving the longevity of the barrier shoreline, and protecting wetlands and infrastructure to the north and west. The proposed project is expected to slow the current trend of degradation in the headland. This project would create 300 acres of back barrier inter-tidal marsh and nourish 130 acres of emergent marsh behind 3.5 miles of the Caminada beach using material dredged from the Gulf of Mexico. The marsh creation and nourishment cells are designed to minimize impacts on existing marsh and mangroves. Assuming some natural vegetative recruitment, vegetative plantings are planned at 50% density, with half pla nned at project year one and half planned at proj	Lafourche Parish	\$31,000,000
	Elmer's Island Restoration	As part of an erosional headland, Elmer's Island is dominated by marine processes including overwash. The island has narrowed and decreased in elevation escalating the rate of overwash and breaching near the confluence with the headland as well as along Caminada Pass. As the island has become more vulnerable from overwash and breaching, island habitat has been lost and protection of mainland marsh and infrastructure has diminished. Sand fencing efforts are helping portions of the island maintain hummocky dunes. Extension of the spit into Camanida Pass and periodic closures of Bayou Thunder von Tranc at the Gulf (and siltation throughout) is altering the hydrologic connection of the lagoon and marshes north of Elmer's island. The spit along the pass is breached. Although sediment transport will continue across the breach supporting extension of the spit towards Caminada Bay, the breach is likely to persist and worsen without corrective actions. The 1985 to 2009 Port Fourchon subunit loss rate is -0.49% per year. The proposed project goals are: 1) habitat, 2) hydrology, and 3) protection. The proposed features include approximately 26 acres of spot dune repair at sites where overwash and breaching is reoccurring; breach closure, and 300 acres of back barrier marsh creation. Sediment for marsh creation would be mined offshore of the headland at a distance to avoid inducing shoreline erosion. Sand is necessary for the spot dune repair and the breach closure. Mining the newly developing portions of the spit may be targeted. If so, spit habitat losses are expected to be temporary as re-growth is expected over time. Maintenance dredging of Bayou Thunder (if adequate sand content) and offshore mining (if sand is available without infrastructure constraints) also would be considered as alternative sources for dune construction material. Mining of the spit may temporarily re-establish historic hydrology as could dredging the bayou. The spot dune repair and bre ach closure would be planted with dune vegetation and the mar	Jefferson Parish	\$26,200,000
	A way to clean some of oil out of the gulf	fisherman catch tar ball in there nets .they rake this tar balls back into water .So instead of them raking the tar ball back into water give them some kind of storage container to put the tar balls in .to give them an incentive to do this pay them by the pound or container .This how we feel some of oil can be removed from gulf .		
	Fifi Island Rock and Restoration Project	The project is located adjacent to Bayou Rigaud, on the northern side of Grand Isle in Jefferson Parish, Louisiana. The long-term goal for the restoration of Fifi Island is to restore maritime forest and wetlands as features of the island. Given the extensive erosion caused by hurricanes, storm surges, frontal passages, and other natural sources the actual land mass of Fifi Island has significantly decreased over many years. In order to restore Fifi Island, the Grand Isle Independent Levee District (GIILD) has developed a Master Plan, which includes the installation of rock dike on the southern side of Fifi Island to completely encompass the island, and later fill the encompassed area, utilizing dredged material from Bayou Rigaud and Barataria Bay, in a manner to create wetlands and a maritime forest as features of the island. The full rock dike project includes approximately 5,975 lineal feet of rock dike to be constructed to +8 feet, in addition to 1,400 lineal feet of existing rock dike to be improved to +8 feet. In 2014, the GIILD, Jefferson Parish and the State of Louisiana allocated \$6.0 M for Phase 1 of the rock armament on the south side of FiFi Island. This Phase is now under construction and consists of the construction of approximately 3,400 lineal feet of new rock dike beginning at the western terminus of the existing rock dike and extending in a westerly direction along the permitted alignment. The second phase of this project is permitted and awaiting funding to proceed to construction. When completed FiFi Island will be armored on all 4 sides with rocks revetment and will be built up to +8.0' elevation on the South side and 3.5' elevation on the North side using "beneficial use" dredge material or dedicated dredging from Bayou Rigaud and the Barataria Bay Waterway. This project has a high level of local support from stakeholders such as the Town of Grand Isle, Grand Isle Port Commission, Jefferson Parish Marine Fisheries Advisory Board, Jefferson P arish Coastal Stakeholders Group and residents o	Jefferson Parish	\$35,000,000
	West Grand Terre Beach Norishment and Stabilization	The objectives of the proposed West Grand Terre Beach Nourishment and Stabilization project are to restore and enhance dune and back barrier marsh habitat to provide storm surge and wave attenuation, thereby addressing the issues of gulf shoreline erosion, diminished storm surge protection, and subsidence of back barrier marshes. This project is estimated to build 12,700 feet of beach and dune with an area of 235 acres. In addition, up to 66 acres of back barrier marsh will be restored and a rock revetment will be constructed to protect the restored marsh. The project will increase the width of the island and maintain shoreline integrity through the introduction of sediment in order to increase island longevity. The project will promote community resilience and reduce risk to infrastructure by providing storm surge and wave attenuation and will protect and restore nesting and migratory bird habitat, including wintering habitat of the endangered piping plover (Charadrius melodus, Haig and Oring 1985). Restoration of West Grand Terre will also protect Fort Livingston, which was constructed in 1841 and is listed on the National Register of Historic Places. West Grand Terre is also recognized as a State Commemorative Area and will protect Grand Isle, the only inhabited barrier island in Louisiana.	Jefferson Parish	\$65,000,694
	Mississippi River Long Distance Sediment Pipeline Phase II	This project is a westward extension of a successful project to construct a long-distance pipeline corridor for conveying Mississippi River sediments for land building (marsh and ridge) to strategic areas of the central Barataria Basin. The LDSP project from the Mississippi River to Lafourche parish north of Little Lake was included in the Future Without Action for Louisiana's Coastal Master Plan as it was an existing CIAP project. However, funding constraints limited construction to only the eastern segment. Phase I of the project, to construct the corridor from the Mississippi River westward to the Barataria Waterway, is currently under construction with funding being contributed from the State of Louisiana and three coastal parishes, Jefferson, Lafourche and Plaquemines. Funding of the LDSP project would advance hydrologic restoration in the central Barataria basin, as it would help to replace the historic function of the Barataria landbridge and the Barataria landbridge, which was severed by construction of the Barataria Bay Waterway. This project is major component of restoration of the Barataria landbridge, which separated the freshwater dominated uper portion of the Barataria Basin from the saline and brackish marshes in the lower basin. The primary goal of this project is to restore marsh, the amount of which will be defined during the engineering and design process. The currently envisioned 12 to 20 mile pipeline route/corridor begins in the Myrtle Grove-Alliance area (Plaquemines Parish) and extend across Jefferson Parish to the west and northwest of Litt Ie Lake (in Lafourche Parish) is currently under construction. Phase I from the Bissispip River to the Barataria Bay Waterway is currently under construction. Phase I would complete the pipeline corridor to 20 mile pipeline route/corridor begins in the Myrtle Grove-Alliance area (Plaquemines Parish) and extend across Jefferson Parish to the west and northwest of Litt Ie Lake (in Lafourche Parish) and would be sufficient to support a 30 inch slurry pi	Lafourche Parish	\$84,000,000

cy/Entity/ on	Project Title	Project Description/ Summary	Project Location	Estimated/Proposed Project Cost
	Bayside Segmented Breakwaters at Grand Isle, LA	The purpose of this project is to reduce erosion on the bay side of Grand Isle, the only inhabited Barrier Island in Louisiana. Sixteen (16) 350-foot breakwaters (approximately 1.1 miles) are proposed for construction on the back-bay side of Grand Isle on state water bottoms . The sixteen (16) breakwaters are proposed between existing breakwaters to the east and west that were previously constructed. In 2014, nine (9) breakwaters were constructed to the immediate west of the proposed project with \$3.3 million of Jefferson Parish's direct Coastal Impact Assistance (CIAP) allocation. In 1994, the U.S. Corps of Engineers constructed 13 breakwaters to the immediate west of the CIAP-funded breakwaters, and in 1995, the state funded construction of 8 breakwaters to the immediate east of the proposed project. Grand Isle beaches were heavily oiled with MC252 from the Deepwater Horizon oil spill over a period of several years, and this shoreline protection project would help mitigate those natural resource damages. The proposed project is designed, permitted, and shovel-ready, and the project's construction should be completed under NRDA's Early Restoration program, completing the protection of Grand isle from back-bay erosion. The proposed project will protect the bayside shoreline of Grand Isle; 304 acres of marsh, serving as habitat for migratory birds; the La. Dept. of Wildlife and Fisheries Research Laboratory and the Sea Grant Oyster Hatchery, the port of Grand Isle and the entire community of Grand Isle.	Jefferson Parish	\$5,000,000
	Improving Gulf fisheries.	Improving fisheries by growing plankton. How to do that? Bringing up deep waters that are inherently rich in nutrients, which in turn will feed phytoplankton at the bottom of the food chain at the surface. Surface waters are low in dissolved silica (~1uM), having been used up by the phytoplankton, and then rises below the photic zone (>200uM). Phosphates are low (<0.1uM) in surface waters, and rise to ~1.5uM depending upon which body of water: Pacific, Atlantic, Gulf. This excludes phosphate run-off near coast. Nitrates are similarly low at the surface (<2uM), and rise to 15-20uM below the photic zone. The chemical equation for the ocean (phytoplankton mostly) is 106C02 + 16HNO3 + H3PO4 + 122H2O + trace elements and vitamins> C106-H263-O110-N16-P + 13802 ("The Oceanic Phosphorus Cycle", by Adina Paytan, and Karen McLaughlin in 2007) Phosphate is rate limiting ingredient, then nitrogen. Dissolved silica doesn't show here but is quite important for siliceous diatoms If ocean water from let's say around 1-2km is pumped up, it would feed phytoplankton and thereby aid all fisheries (fish, and all plankton eaters, corrals, shellfish) I propose that oil rigs in abatement (after oil production, but before they are destroyed, work with Bureau of Safety and Environmental Enforcement), those in 1km or deeper water, be used. Power for the rig will come from Gulf currents (~30cm/s in top 300m) be used to power air compressors. High pressure hoses will be needed to pipe the compressed air down to 1-2km. Pressure needed is ~100atm/km and is quite reasonable. Put the equivalent to the surface. Smaller bubbles on the end of the air hose. Attached the air hose to one of the mooring lines for the oil rig. This will 1) aerate/oxygenate the anoxic deep water; 2) entrain deep water to the surface. Smaller bubbles entrain more water and oxygenate better. One side effect will be the increased dimethyl sulfide produced by more phytoplankton (upon their eventual death) which is a cloud condensation nuclei (CCN). There is a possibilit		
	Buyout of Longliners' Use of the Gulf of Mexico During the Bluefin Tuna Spawning Season	I suggest that in distributing funds (\$2.4 billion) received from the settlement of British Petroleum's Deepwater Horizon oil blowout, consideration be given to recovery of the marine organism whose population, while already dangerously close to extinction, was the most directly and severely affected by the disaster – the bluefin tuna. I believe the best way to do this is to close the entire Gulf of Mexico to commercial fishing for highly migratory species (HMS) during the period when adult western North Atlantic bluefin are using the area for spawning (late April through early June of each year) and to pay commercial vessels not to fish in the closed area each year for 10 years until a full recovery of the population to a healthy level can be demonstrated. The amount to be disbursed to each vessel with a demonstrated history of recent landings of HMS species during April through June at ports in the Gulf of Mexico (including Miami) could be based on average net revenue of the fleet during the closure period plus an annual inflation adjustment. The annual allocation of funds (following each year's closed season) could be made as a lump sum to the Blue Water Fishermen's Association, which represents all the involved fishing vessel operators. Violators could be sanctioned by suspension of their HMS permits for an appropriate period of time. North Atlantic bluefin tuna spawn only in the Mediterranean Sea and in the Gulf of Mexico. They are two separate and distinct population spawns each May in the north central Gulf of Mexico. Many of lits eggs and larvae would thus have been carried by the Loop Current directly into the Deepwater Horizon's plume of toxic petroleum and toxic dispersants where they would die. Because of verse the recent succession of poor year class formation thus allowing the population recover and providing much greater value in increased catch through Hum 200 (500 the details, see my website, www.BigMarineFish.com/bluefin.html). As a result, on May 24, 2010, the Center for Biological Diversity		\$10,000,000
	Gulf Accesses-Land Formation	Are there to many gulf accesses or openings? Over many years accesses were made to the gulf that might slow down the land build up processes. Should several of these openings be closed off allowing sediment to be kept from being distributed into the Gulf! How was the land exteriors islands formed 50 or 100 years age? Did several openings exist? Also, are fresh water diversions operated properly? Are salinity levels monitored? The diversions should be opened and closed with spring flooding of the Mississippi River with fluctuation of flow rates. Creation of more recycled oyster shell reef will help trap sediment and create land with the ebb and flow of tides and fresh water diversions. Monitored salinity levels will keep existing oyster reef alive. In other words, the system must be closely balanced. Could portable bulkheads with tidal openings be build and encircled certain land areas, as sediment is trapped and land is build the bulkheads lifted and moved. Recyled oyster shells then could be placed close to shore up new land formation and prevent new land from eroding away again!		

Agency/Entity/ Person	Project Title	Project Description/ Summary	Project Location	Estimated/Proposed Project Cost
	"BP" The Blue Print for Restoring the Gulf's Fisheries	This program will allow Fishers and NMFS to test and address some of the possible management strategies that the fishing industry has recommended to Gulf of Mexico Fishery Management Council since the Oil Spill. It will contain the basic blue print of those recommendations. It will help to address the needs of the commercial reef fish fishermen in the Gulf of Mexico with their by catch of regulatory discards. This will benefit the fishery by having those fish available to the market place instead of being thrown back into the Gulf Waters. This provides benefit to the fisherman, the consumer of the resource, the coastal communities and the living marine resource. This program will allow the fisherman a way to participate at a cost that may not be available to them now.Plus it would help distribute the fishery resource among the coastal states and the profit from the product to the local community. This program will lease fish from Red Snapper and Grouper Allocation holders and make them available at a reduced price to those that presently have a commercial reef fish permit and do not presently hold adequate allocation to address their by catch. There will be the necessary safe guards build into the lease so that those purchasing the leased fish will have to fish them. The second phase will have a working group meet to discuss the success they have had with a fish tagging system and various ways to administer the program in a such a way that there may be additional benefits to such a program. Their are methods the states could use to administer the program so that there are no added cost for the states should such a program be done as management in the future. This would be done at a extra cost to the program would help to address the receated community and will benefit the coastal communities through to also address the needs of the charter for hire and special tournament needs for the private angler and the private angler that has not been able to fish due to close seasons and disasters. This program would be d		\$8,000,000
	Chenier Ronquille Island Shoreline Protection & Sea Rise	We have designed and patented a system that will help control effects of sea rise. Our system will provide shoreline protection, will enhance building of habitat, and will assure land building. Designed to replace rock jetty, our new concept (Geo-TECH-Jetti) is installed above the water line, considering projected sea rise (as determined by official government determinations) Our Geo-TECH-Jetti units are filled with dredged material sourced from near the installation. Within a prepared area on top of the Geo-tech containers are Root-Zone Humus-filled, (RZHO), biodegradable containers. The RZHO-filled containers are planted with mature native marsh grasses and other select native plants. Our specialized method, proven in several previous deployments, ensures highly energetic and sustained plant growth, while providing shoreline force and sea-rise protection. Once set in place the Geo-TECH-Jetti units are stabilized with XX heavy duty PVC pipe, driven down 7 feet for firm hold, there are stainless steel rings on the bottom of units in three locations for PVC pass through. The PVC stabilization devices are designed so that they can be retrieved at a future time, when it may be determined that plant rooting and accretion has been achieved and our "hold" feature is no longer needed. Our proven methods allow for replacement of rock as stabilization means. Using our proven methods, we ensure rapid reestablishment of habitat. Shellfish, fin-fishes, invertebrates, and other vital coastal organisms are able to reestablish populations. Installing our Geo-TECH-Jetti units are face and sub-surface oil encroachment on shorelines and into adjacent marshes. (5) Shoreline areas of land, (marshes or barrier island shores), behind the rows of Geo-TECH-Jetti Placement System makes it possible for us to position units efficiently, one in front of the other, and over lapping with space between them allowing existing habitat to continue functions as installed with dredged material has our procese continues, the filled in some areas w	Plaquemines	\$7,822,392
	Process model for intertidal and salt marsh contaminant prediction	Background The introduction, deposition, and remobilization of contaminants in salt marshes are diven by hydrodynamics. There are multiple scales for these processes, which complicates attempts to elucidate the fundamental processes behind a given set of observations. There are at least time levels of interaction between chemical and physical rechardings from the Canibbean Sea. The introduction of basin-scale contaminants is the subject of late because of potential for seepage from deep-water oil platforms. This recognition has been made available through web-based applications. In addition to the tidal and cold-front impacts on shoreline circulation and geochemistry, it is important to consider the infrequent occurrence of tropical cyclones, which cause greater changes over short times. The impacts of tropical cyclones are more errait. Coastal basis and lakes contain stom layers that can remobilize soil-bound pollulants. Stomes are a major factor in the long-term management of coastal features like barrier tislands in the Gulf of Mexico, and these coastal features share common growth cycles that will impact future pollution pollutant transport processes. Work has been com pleted on the interrelationship between the linner shelf and coastal weltands, and these coastal features what can ermobilize abol-bound and preliminary quantitative tools are being developed to represent the morphological changes. It is, however, necessary to relate these physical changes to the exorgent. The recently formed Gulf of Mexico Research huber the timer elastom time evolution of the Mississippi-Atchatalay as boreline/marsh system if potential aron recently formed Gulf of Mexico Research support memory. They recently formed Gulf of Mexico Research support memory for the head to the dississippi fiver erais to watting approach to this solute in interaction the evolution. Any pieces of the norther Mexile of Mexico ecological puzzle already exist. There are also multiple effots undenvavy to merge these into a comprehensive apprach to t	St. Bernard	\$350,000

Agency/Entity/ Person	Project Title	Project Description/ Summary	Project Location	Estimated/Proposed Project Cost
	Erosion Prevention, Marsh Creation and Land-Building	Shoreline and Marsh erosion prevention and land building, with new designed geotextile containment units (GEO-TECH- Jetti), with planted native plants and grass in RZHO. GEO-TECH Units are spiked with XX Heavy Duty PVC Pipe for stabilization. This is help Shoreline Erosion Control, Stabilization, Accretion, and Habitat Assurance and "coast building." This new concept will co-inside with the two other projects submitted. Confirmation #'s WPXWHOC2 and 2KE7KQ8Q Would like to summit Power Point Presentation, please send email address.	Terrebonne,Plaquemin es,St Bernard,Harrison,Jack son,Mobile,Escambia	
	Ecosystem Based Restoration Project Management and Decision Support System	As multiple restoration projects are implemented in the northern Gulf of Mexico, there is a need to understand and quantify impacts on the ecosystem. Furthermore, there is risk that interactions across projects may have "unintended consequences". For example, changes in water quality such as salinity and sediment load may adversely impact desired habitat conditions (e.g., oyster reefs and marsh restoration. This could result from freshwater diversions and changes in circulation with barrier island construction. Consequently, a method that informs ecosystem based management is needed. This proposal is to develop and deploy a placed-based decision support system (DSS) for scientific assessments of synergistic interactions of multiple restoration projects. The DSS will be built using existing technologies and data for conducting scenario analyses and simulations. Existing models and ongoing ecosystem assessments will used to develop a place-based DSS. Projects and their alternative will be assessed using Multi-Criteria Decision Analysis (MCDA). MCDA provides a systematic tool for identifying a preferred course of action when considering multiple forms of dissimilar information and differing value judgments among stakeholders. The DSS will allow managers to evaluate impacts of multiple projects on the overall quality of the ecosystem in the northern Gulf of Mexico and provide science based assessments for adaptive management as restoration projects develop over time. Enhanced assessment techniques will be used to evaluate the stability and sustainability of projects during construction and post construction. The project will be a collaborative effort with engineers and scientists from Mississippi State University (MSU) and the University of Southern Mississippi River. More detailed proposal is available upon request.		
	Breakwater Park West End	The proposed Breakwater Park at the historic West End of New Orleans will consist of large greenspaces on the shores of Lake Pontchartrain. The park has undergone the planning process through the Louisiana Regional Planning Commission. Funding needs consist of fill, vegetation, shoreline stabilization, bikeways, beach fill, parking, restrooms, small outdoor pavillion, boardwalk, electrical & plumbing, lighting, sidewalks, parasailing launch area, catamaran launch area, etc. Located in the largest population center directly affected by the oil spill, this project seeks to return the public to the shores of Lake Pontchartrain as well as improve the health of the entire Lake Pontchartrain Basin ecosystem via shoreline breeding habitats and marine bird habitats.	Orleans	\$50,000,000
	West End Park Lagoon Habitat	Located in historic West End Park in New Orleans, the East Lagoon is in need of shoreline stabilization, stocking and culvert repair to re-establish water transit between itself and Lake Pontchartrain.	Orleans	\$200,000
	Linear Wetlands Park	Located along Breakwater Drive on the south shore of Lake Pontchartrain in the historic maritime district of West End in New Orleans, the non-profit organization - The Friends of West End - seeks to construct a linear wetlands park in conjunction with the Municipal Yacht Harbor Management Corporation and the Lake Pontchartrain Basin Foundation. Consisting of dredge and spoil material used to construct a marsh ecosystem that would benefit the health of Lake Pontchartrain and downstream waterways by creating a new shoreline breeding habitat. Further, the project would include a boardwalk and educational kiosks seeking to educate the New Orleans public on the need for a healthy Lake Pontchartrain. This project has been approved via a master planning process coordinated by the Regional Planning Commission.	Orleans	\$15,000,000
	A comprehensive examination of bottlenose dolphin (Tursiops truncatus) stock structure and habitat characteristics in the north central Gulf of Mexico	The Mississippi Sound supports one of the largest estuarine bottlenose dolphin populations in the world; however, the lack of a current stock assessment and subsequent poorly understood stock structure and habitat use within the region make this area ripe for study. Furthermore, the longest running unusual mortality event (UME) in the history of the northerm Gulf of Mexico has resulted in more than 750 bottlenose dolphin strandings with over 250 occurring along the Mississippi coast. Gauging the effects of the UME and potential causative factors associated with unprecedented mortality requires an accurate understanding of stock structure and environmental factors controlling movement within the region. This purpose of this project is to conduct long-term, comprehensive monitoring of population dynamics and habitat characteristics of bottlenose dolphins in the north central Gulf of Mexico. Transects spanning the entire Mississippi Sound will be surveyed multiple times each season to generate population estimates based on distance sampling theory. Additionally, photo identification survey routes will be traveled within the region as it will elucidate home ranges, site fidelity, and seasonal movement patterns of individual dolphins. Intensive water quality sampling at regular intervals at established locations throughout the Mississippi Sound will be company line transect and photo identification studies to gauge the effects of environmental factors (e.g., temperature, salinity, dissolved oxygen, etc.) on the species. Additionally, potential prey items will be sampled in selected areas within the region to better understand feeding ecology of bottlenose dolphin stocks. Bottlenose dolphins are apex predators that can reliably indicate overall ecosystem health. Thus, monito ring bottlenose dolphin habitat use in response to environmental data collected by IMMS over the last ten years, and will be critical for understanding the effects of recent disturbances and promoting recovery and enhanced management of this sent		\$10,000,000
	Bayou Sale Shoreline Protection (TV-20)	This project is listed under the CWPPRA program as project number TV-20, http://lacoast.gov/reports/managers.asp?projectNumber=TV-20 Eroding shoreline at an estimated rate of 13.5 ft/year has been caused by the open water fetch and resulting wave energy from East Cote Blanche Bay. The resulting shoreline has resulted in a substantial loss of live oak forest, emergent wetlands and critical habitat used by a multitude of fish and wildlife species including the endangered black bear. The goal of this project is to reduce and/or reverse shoreline erosion and create marsh between the breakwater and existing shoreline. The project was originally envisioned as a rubble mound dike, up to seven miles in total length. However, the presence of known oil and gas infrastructure and a large number of magnetic anomalies makes rock construction unfeasible. The team has identified a possible solution, using a product such as the OysterBreak (http://www.wayfarertech.com/oysterbreak/oyster-reef-building). Such a structure could be constructed with shallow draft equipment such as conventional barges or specialty vessels available in the area, thereby eliminating the need to dredge access channels. This option would allow the floating construction equipment to safely pass over known pipelines and unidentified magnetic anomalies. It is understood that no oysters would grow on the structure; the OysterBreak would function as a concrete armor unit breakwater. In summary, this proposal consists of up to approximately seven miles of the OysterBreak Shoreline Protection System, with gaps as appropriate to allow fisheries access, and to avoid known pipelines and unidentified magnetic anomalies.	St. Mary	\$18,000,000

Agency/Entity/ Person	Project Title	Project Description/ Summary	Project Location	Estimated/Proposed Project Cost
	Rabbit Island restoration	The purpose of the Rabbit Island West Cove Calcasieu Lake Beneficial Use Restoration Project is to provide improved habitat for nesting birds in the West Cove of Calcasieu Lake in Calcasieu Parish, Louisiana through the beneficial use of dredged material. Rabbit Island has historically been a rookery for a large number of pelicans and colonial birds and serves as the westernmost rookery in the state of Louisiana. This restoration will ensure Rabbit Islands remains a viable rookery for the brown pelican as well as other nesting birds. It has been observed that nests on Rabbit Island frequently fail from flooding by tides and waves. Higher tidal amplitudes from larger volumes of water coming up the Calcasieu Ship Channel are a primary cause for the more frequent flooding on Rabbit Island. Part of the flooding is also due to larger wind-generated waves caused by increased fetch as more marsh is lost along the fringe of West Cove. The low elevation and lack of shrubbery on the island causes pelicans to nest on the ground and periodic high water drowns the nests, resulting in failed breeding attempts. The amplified tides are the primary cause for the more frequent flooding on Rabbit Island. The rosion has also been expedited by previous hurricane storm surges, subsidence, sea-level rise, wave processes, and low topography at or below sea level. These impacts have diminished the Island's historic topography of the island will be elevated and contoured to include those features critical to successful nesting of pelican and colonial birds. This habitat will add an important dimens ion to the resources of the law will help to broaden the range of nesting areas will will be ruscensful nesting of pelican and the policani, the ruscens to poly the set of Louisiana, adding significant habitat for the pelican and other colonial birds. In adport, the meast of Louisiana, adding significant habitat for the topography such be premier rookery for the brown pelican in the state of Louisiana, adding significant habitat for the pelic	Cameron	\$7,000,000
	the Marinovich Proposal	WHY Pertaining to the adult shrimp coming out of the gulf. Protect the adult shrimp coming out of gulf to spawn so they will be will able to reproduce without be caught up by trawl. change (tweak) the shrimp laws close the season from last week in march do not open until last week in June Re-closed in August not reopened end of three week into September. This may fix a FAILING INDUSTRY and bring back multitudes of jobs (INCREASE shrimp population CUT DOWN ON DRAG TIME for fisherman which will make trip shorter and less fuel (More shrimp for fish to eat for red snapper ,speckled trout )		
	Coastal Ecosystem health: American Oystercatcher as an indicator of exposure and effects of pollutants on breeding birds on the Gulf Coast	The Gulf Coast of Mexico is one of the most important regions in North America for bird-watching and outdoor activities. Bird conservation along the Gulf Coast is of primary importance because it contributes to the conservation of natural resources but also because it provides economic incentives to the coastal communities by increasing tourism, including bird-watchers and nature lovers to the region. Thus, maintaining healthy bird populations along the coast is important from an economic and ecological standpoint. Fish-eating birds are at the top of the food chain and often accumulate more contaminants than other species at lower trophic levels. American oystercatchers feed on bivalves which are also consumed by humans. This study could be used to assess general ecosystem health and potential impacts of contaminants in bivalves on human health. This research project will address the impacts of environmental contaminants on aquatic birds breeding along the Gulf Coast, using the American Oystercatcher (Haematopus palliatus palliatus) as an indicator species. Coastal wetland areas, estuaries, and islands along the Gulf of many feeding ground for many North American birds. Most of the species nesting on these areas are waterbirds which nest in colonies and feed on aquatic vegetation, invertebrate organisms, and fish. Exposure to environmental contaminants in these species can occur through the diet, but also directly through dermal absorption, preening, and inhalation. To our knowledge, up until now, there has not been a complete assessment of the potential impacts that environmental contaminants in their othave on many aquatic birds, including species of special concern and in need of protection. The results of this research can also be used to determine the health of coastal areas and their potential associated impacts on other species of concern, i.e. fish, shellfish, and humans.		\$4,800,000
	Conservation and evaluation of limiting factors for American Oystercatchers along the Gulf Coast	The American Oystercatcher (Haematopus palliatus) is the most widely distributed of the four oystercatcher species found in the Western Hemisphere with a range stretching from the northern U.S. Atlantic Coast to the tip of South America. The total population is estimated to be 43,000 with the subspecies found in the U.S. (H.p. palliatus) making up 20,000 of that total. The U.S. population is estimated to be 11,000. American Oystercatchers are restricted to the narrow band of the coastal zone throughout their range where they feed mainly on oysters and other bivalves. The threats to their survival are many and include a low overall population size, low reproductive success, and delayed breeding (3+ years of age). Productivity rates from the Atlantic Coast range from .30 to .50. Nests are subject to a whole host of mammalian, avian, and even reptilian egg and chick predators and are also subject to overwash from high tides and tropical storm events. Chicks can starve to death during high tide events when the adults are unable to find enough food. Because oystercatchers nest in the coastal zone, disturbance from human recreation is common and exacerbates other natural threats. Sea level rise is major threat to oystercatcher survival. The U.S. Shorebird Conservation Plan lists the American Oystercatcher as a species of high concern, it is a National Fish and Wildlife Foundation (NFWF) priority species, and it is included on the list of Texas Parks and Wildlife Department's priority species. The majority of projects associated with the American Oystercatcher have been along the Atlantic seaboard with limited focus on Gulf Coast oppulations. In 2011, the Gulf Coast Bird Observatory embarked on a multi-year study to fill information gaps on Gulf Coast oystercatchers. We have learned much from our work so far but there are still many unknowns. We have only begun to scratch the surface of understanding of oystercatcher conservation however as there remain many unanswered qu estions. Our primary focus would be to determi		\$5,800,000
	Chef Menteur to Rigolets Restoration & Protection	The Conservation Fund (TCF), and its project partner Ecosystem Investment Partners, are pursuing funding to complete the full restoration of this 16,500 +/- acres of coastal marsh intermixed with marine/ estuarine habitats. Upon restoration, TCF expects the tract could be donated to a State, or Federal agency, or another non-profit, for public use and long-term stewardship. This tract represents approximately half of the land bridge area which is the interface between the marine environment within the Lake Borgne/ Gulf of Mexico, and the estuarine system within Lake Pontchartrain. This coastal wetland complex supports a significant local fishing industry, as well as hunting and other recreation based tourism. With significant frontage (approximately 14 miles) along Lake Borgne/ Gulf of Mexico, this tract provides important aquatic habitat, as well as critical migratory bird habitat on the front line of the Gulf of Mexico. Louisiana's 2012 Comprehensive Master Plan for a Sustainable Coast calls for 8,510 acres of marsh creation to occur on this site. This complex contains a variety of coastal wetland components, including salt and brackish marshes, lagoons, canals, cheniers (former beach fronts) and natural bayous. The marshes along Lakes Pontchartrain and Borgne serve as estuarine nurseries for various fish species, crabs and shrimp. These diverse habitats meet the needs of up to 340 bird species during various seasons of the year. Peak waterfowl populations of up to 25,000 use these wetland areas during the fall, winter, and early spring months. In addition, wading birds, shorebirds, brown & white pelicans, raptors, a variety of mammals, along with numerous reptiles and amphibians are found within the habitats provided.	Orleans	\$100,000,000

Agency/Entity/ Person	Project Title	Project Description/ Summary	Project Location	Estimated/Proposed Project Cost
	Stabilized Soil Shorelines along Barrier Islands	Barrier Islands are an important feature necessary to protect the coastline from further erosion. It is a great idea to reconstruct these barrier islands using native materials, but if the material doesn't stay in-place after a hurricane storm surge passes it has served no purpose except to delay coastal erosion. However, if native materials were stabilized with reagents along the perimeter edges of the restored barrier islands, the barrier islands stand a much better chance to not erode away. Stabilized edges along the perimeter of restored barrier islands will be strong enough to withstand storm surges and keep the native non-stabilized material in-tact. The stabilized perimeter can also serve as access to remove any oil or tar balls that resurface from the spill. Stabilized soil or spoils have a much lower unit weight than regular clay, and will not soften even in immersed conditions. Let's protect our work with stabilized shorelines to avoid expensive rework that will occur after the storm.	Plaquemines	\$15,000,000
	BP Deepwater Horizon Oil Spill Restoration Evaluation and Monitoring Program	The Natural Resource Damage Assessment regulations make clear that final Restoration Plans should include a monitoring component so that the effectiveness of restoration measures can be evaluated. Given that BP is providing \$1 billion for early restoration projects before completion of a Deepwater Horizon Restoration Plan, some of these funds should be used to establish a restoration evaluation and monitoring program. There is precedent for funding monitoring activities before an oil spill restoration plan is final. Before a restoration plan was complete, the Exxon Valdez Oil Spill Trustee Council invested funds in tracking injury and recovery at the species level, as well as research and monitoring at the ecosystem scale, to identify restoration opportunities, understand factors limiting recovery, and evaluate the effectiveness of restoration measures. An early and steady flow of information on the recovery status of specific natural resources and ecosystem services generated through this program would help managers make responsive management decisions. Without this information, less effectiveness of early restoration projects; 2) track the recovery of specific injured natural resources or lost or reduced services; and 3) report to the public on the status of injured resources, lost services, and progress toward restoration. Establishing a restoration evaluation and monitoring program. Together, NOAA and USFWS have the experience and existing infrastructure to coordinate monitoring across state-federal boundaries. Both agencies would serve as joint custodians of this program will require coordination among trustee agencies and possibly some new data gathering. Each year NOAA and USFWS would produce a report on the results of restoration measures, recovery of injured species, and newly discovered injuries.		
	WorldWide Consortium For Any DANGEROUS MANUFACTURING PROCESSES	1% FROM EACH COMPANY TO FUND RESEARCH AND TO BE ABLE TO STOP CONTAIN OR DIFFUSE DANGEROUS SITUATIONS THAT CAN BECOME HARMFUL TO THE PLANET AND ITS BEINGS ie. Valdez Oil Spill, Fukashima, BP, Chernoble, 3 mile island For the future of this planets sake.		
	Increase amount of assessments for potentially impacted finfish species	Proposed Restoration Project: Conduct more frequent stock assessment updates for verifished or userifished Gulf finfish species and first-time stock assessments for lesser known, unassessed finfish species that were potentially impacted by the Deepwater Horizon (DWH) oil disaster. The information will be used to inform adaptive management of fisheries and promote a result, potentially injuried regregations, and sharks require closer monitoring for the next several years in order to help managers better track copulations rature and trends and set catch quotas consistent with recovery from the DWH disaster. Benefit and Rationale. Finitish northule to regional seafood sales totaling \$17 billion and support a thriving recreational fishing industry, which generates nearly \$10 billion in economic activity and a larve, or it could have reduced the regar- class strength, which generates nearly \$10 billion in economic activity and arave, or it could have reduced the spawning population is through assessments is critical for effective management of fisheries and maintaining the health of the ecosystem and the fishing-industria billion in test own and larve, or it could have reduced the spawning population issef through lethal or subbietal impacts. Subletial exposure to all and dispersants could, for instance, compromise the immune system of affected fish, and signs of compromised immunity in the South asset and allow mere set should be the set of the set of the set of the population status of fishing heads. Sub-test descriptions and abnormal markings on fish (e.g., effsteries Science Center within NOAA Fishentes. All three councils rely heavily on SEDAA sasessments for generating science-based management advice for NOAA Fishentes. However, due to the large volume of managed species in the South Asla indic, Gulf of Maxico, and Caribbaa as assessed through the southeast frace in population status and the population status and the population is througe the population size projections in yeave that can reduce the u		\$150,000,000

Agency/Entity/ Person	Project Title	Project Description/ Summary	Project Location	Estimated/Proposed Project Cost
	Gulf of Mexico Fishery Management Restoration Priorities	At the October 29 - November 1, 2012 Gulf Council Meeting in Gulfport Mississippi, the Gulf of Mexico Fishery Management Council (hereafter: Council) discussed data needs to priorities for restoration activities in response to the Deepwater Horizon oil spill. The Council discussed potential impacts to important stocks, critical habitat, and humans due to lost fishing opportunities etc. The Council requests that upon settlement or through early restoration the following activities are given the highest priority: • Increase and fund frequency and number of stock assessments. • Enhance and fund fishery independent surveys, both federal and state. • Work with MRIP to decrease the frequency to two week waves for high profile species. • Develop and fund a more robust observer program. • Enhance/create and fund oyster restoration projects and coastal reef fish habitat. • Development of and funding for data collections programs for the headboat and for-hire sector and a charterboat electronic data collection system. • Research and fund projects on barotrauma tools for reductions in bycatch mortality. Each of these activities are critical to improving conservation and management efforts of federally managed fish species and associated habitat necessary to provide maximum benefit to the nation as required by the Magnuson-Stevens Fishery Conservation and Management Act.		
	GSMFC Cooperative Regional Monitoring Project	The bB defiling tip Desynster Hotizon soulcidel approximately 50 miles exothered to the accordinate engined approach to motioning the status and health of the Messissippi Alasma. Bit characteristic and the set of the Galf of Mession. The Galf States Marine Flasheries Commission (SGMFC) is unquely poised to provide usuch an approach. Estatished by both state and federal statuse in July 1949, the GSMFC is an output of the Net State (Texas, Louisian, Alessissipi). Alasma, and Floridal by both cost are the Galf of Mession. These as its bringing adoption to the vost atter (Texas, Louisian, Alexissipi). Alasma, and Floridal by both states are the Galf of Mession. The same texa inclusal processes, the: and to develop a occontration of the Galf and the descussion of various challenges and programs of name resources management, industry, research, etc. and to develop a occontration gene and anong store and fearing patheses to sate issues for the betterment of the resource for all who are Scherney. The Galf States Mession and Management Alexis, and the sate patheses to sate issues to the bases for the betterment of the resource framma and patheses to a both as a store and the Galf Mession. The Galf States Mession and Management Alexis, The Sate States Mession and Management Alexis, and the sate store and the Galf Mession. The Galf Mession, The Galf M		\$27,578,000
	marine sea oil spill cleanup	through cleanup marine oil spills, like the one in nigeria niger delta bonga oil spills, chevron nigeria oil spills, niger delta nigeria oil spills, using modern technology, if giving me the opportunity, i will done the beat of it.	USA	\$800,000,000

Agency/Entity/ Person	Project Title	Project Description/ Summary	Project Location	Estimated/Proposed Project Cost
	Upgrades to the Electronic Logbook Program for the Offshore and Inshore Commercial Shrimp Fishery for a 5- Year Period	Project: Upgrade the Gulf of Mexico shrimp fishery electronic logbook (ELB) program in order to improve the precision of shrimp fishing temporal-spatial effort and estimation of red snapper and sea turtle bycatch in the shrimp fishery. Specifically, this project will purchase new ELB units and make program enhancements necessary to expand ELB coverage up to 100 percent of the offshore shrimp fisher and higher percentage of the inshore shrimp fisher are period of 5 years. Link to Deepwater Horizon Oil Spill Injury: In 2010, the estuarine and offshore waters upon which shrimp species depend were olled, offshore and nearshore shrimp fisheries were closed and visibly olled sea turtles were collected alive and dead from northern Gulf. Sharp declines in shrimp catch in SE Louisiana in 2011 may be related to habitat damage or adult or post-laval inortality caused by exposure to Deepwater Horizon oil or chemical dispersants used to break up oil. In addition, red snapper with lesions and other signs of a compromised immune system have been documented in the oil spill impact area, though cause and effect are not yet established. Benefit and Rationale: Inshore and offshore shrimp fisheries in the Gulf of Mexico are known to interact with sea turtles and juvenile red snapper. These two species' populations may have been detirimentally affected by the DWH oil spill in 2010. Sea turtle stranded, since the BP oil disaster. More than 460 sea turtles were found visibly oiled during oil spill response efforts and an unknown number died as a direct result of the disaster. ELB analysis provides fine-scale spatial data that can help identify sea turtle/shrimp fishery. Bycatch mortality estimates are important for determining whether management measures like complete fishery dosures. Shrimp fishing effort data recorded by ELBs are also a proxy for estimating red snapper bycatch mortaliti jury. The long-term effects of oil and chemical dispersants on shrimp species or their habitat remain unknown. Tracking the location and catch per		\$6,650,000
	Lead By Example Use Non-Petroleum Motor Fuels to Prevent Future Oil Spills	All By Example – Use Revery ship, boat, truck, car and aircraft engaged in the response to this oil spill and all restoration activities to date have used vehicles powered by a liquid petroleum-based motor fuel. This fact is not only ironic, but symbolic of the fundamental challenge faced by Florida citizens who would prefer to not be a party to future oil spills. This restoration effort can, and should, demonstrate how the lis to Prevent Flutur Spills be prevent Flutur Spills be prevent Fluture oils, spills and releases of petroleum-hydrocatared, if not completely eliminate, by the use of commercially available hauter and use a liquid petroleum- based motor fuel to power all of their motor vehicles. Non-petroleum motor fuels, such as methane and electricity, are cheaper, cleaner and widely available, but are not easily used to power motor vehicles or boats. This means that restoration activities will contribute to the risk of a future oil spill and will do nothing to mitigate the risk of future leases for the supply chain and use in the vehicle; risk of petroleum releases are eliminated, both during routine operations and in the event of an accident. I propose to develop a program to advise recipiants of monies under this program that use of natural gas and electric motor fuels in most types of vehicles is both technically feasible and, in many applications, commercially available from local vendors. Use of these fuels, however, requires education and behavior change. To change behavior 1 propose that specifications for funded projects that use of boats, cars, trucks and heavy equipment include the requirement that those vehicles be powered by a non-petroleum motor fuel when technically fills essible and, in many applicationally available for locen sufficience fuels, and wehicles powere boats; only perception. Natural gas relatar and percent durid gas in that restoration work. Many types of land vehicles powered by electricity or natural gas and electric motor fuels can be suppled to land or marine		
	Gulf of Mexico Ecosystem Assessment: The Role of and Possible Oil Spill Impacts to Menhaden as a Keystone Species			

Agency/Entity/ Person	Project Title	Project Description/ Summary	Project Location	Estimated/Proposed Project Cost
	ENHANCING OYSTER REEF RESTORATION IN COASTAL ALABAMA: OYSTER FARMING AS A RESTORATION MULTIPLIER	The core partners listed have formed a coalition to assist with and supplement any cyster restoration projects planned throughout the coastal waters of Alabama. Increasing the interline of a factors of restoration of points throughout the coastal waters of Alabama. Increasing the interline is the creation of environmentally, contained in the coastal vision of Alabama. Increasing the likelihood of success of restoration of environmentally, contained is the creation of environmentally. Contained is the creation of environmentally, contained is and and plant and colling visitor is an area high school. Additionally, the cyster farming jobs will relieve fishing pressure on natural reefs. Public cyster reef restoration program within a cyster reefs are initially seeded with hatcheny reard oxyster harve and then supplemental restoration program. Withins 5 years, up to 10 billion cyster restoration sites in the region. This supplemental restoration program. Withins 5 years, up to 10 billion cyster restoration divers that divers the steries and index cyster reefs are initially seeded with hatcheny reard cyster harve and then supplemented with jurnelie cysters as teach restoration and cyster sets are initially seeded with hatcheny reard cyster harve and then supplemental restoration dolars. The enhancement of natural cyster reefs are initially seeded with hatcheny reard cyster harve and then supplemental with uproved water quality. Increased biddwersity and reastor offs and cysters become established and necases the time for cysters to see a return on investment of restoration dolars. The enhancement of natural cyster reefs areas and set and under a set and the reastoration cyster reefs and set and under caster and set and under a set and the cyster restoration of the caster of the cysters is a solar dolar with the restoration of the cyster restoration of the caster of the cysters is a solar dolar set as an and cyster subcater and cyster subcater and cyster subcater and set and under any set restoration of the cyster of	Mobile,Baldwin,Jeffers on	\$13,000,000
	Development and Distribution of Gear Technology to Improve Fuel Economy and Reduce Bycatch in the Gulf Shrimp Fishery	The offshore shrimp trawl fishery accounts for a significant portion of landings in the Gulf of Mexico. Due to a multitude of events (i.e. hurricanes, oil spill, imports), the fishery has seen a substantial decline in fishing effort while operating costs have continuously risen. With increasing fuel prices, fuel saving technologies are a logical avenue to assist in reducing operating expenses. A paucity of information exists documenting the effect of gear technologies on fuel consumption. Cambered trawl doors are currently being utilized by some fishermen in the southeastern United States. These trawl doors have evolved significantly over the past decades, but until recently have not received much attention in the southern shrimp fishery. Evaluations of these doors have yielded promising potential to reduce fuel consumption in the shrimp fishery. Several door sizes have been evaluated, but cambered trawl doors, 50% smaller than the traditional wood or aluminum doors, are documented to have fuel savings of 25-30% during actual fishing conditions. Additionally, bycatch reduction remains a high priority issue in the southeast. Reducing incidental bycatch has been shown to improve catch quality and reduce fuel consumption. We propose to conduct a series of experiments aimed at documenting the fuel savings achieved by cambered trawl doors and continue to improve the bycatch reduction capability already in use in the fishery. More specifically we aim to: 1) Evaluate cambered door gear technology within the southeastern shrimp trawl fishery; 2) Continue to elicit industry participation in evaluating more complex bycatch reduction devices (BRDs); and 3) Conduct result demonstration and dissemination activities of the newly documented gear (doors & BRDs) to shrimp fishermen throughout the southeast to increase the acceptance and use of these gears. Through years of experience, we have found that informal meetings are an optimal forum for information dissemination; providing less volatility from industry and allowing for		\$1,500,000

Agency/Entity/ Person	Project Title	Project Description/ Summary	Project Location	Estimated/Propose Project Cost
	Multi-Function Vessel Aquatic Weed Harvester, Marine Trash Skimmer, Oil/Muck Dredge	Detailed Features - Proposed Multi-Function Vessel The multi-function vessel design for applications in the Gulf Coast Wetlands will be basically that of Alpha Boats Unlimited (ABU) Aquatic Weed Harvester(s) and/or Trash Skimmer(s)-(refer to ABU's website: http://www.alphaboats.com)modified to contain the following features: 1. The HULL will be a "Mono Hull", rather than the traditional win pontoon units previously designed and built for Aquatic Weed Harvesters & Trash Skimmers. Considering the added weight of larger engines, added fue capacity & specially designed operating features necessary to deal with a wide variety of debris & materials anticipated to be found in the wetlands, they will be larger, more effective and able to be deployed in shallow wetland waters?. That the than using paddle wheels for propulsion and steering, this unit would be equipped with a set of light weight individual tubber "twin tracks" (much like those used on "tanks"), each equipped with fights and each positioned along and outside of each side of the Mono Hull. We feel that traditional paddle wheels in could cause "blowholes") are too restrictive to be as versatile as we wish, for this concept. Each "track" could be individually (and independently) raised and lowered (hydraulically) to enable these shallow-draft vessels to continue operating in "much flats" when floating or when the hull bottoms out as the ide "goes out". The modifications to ABU's standard Aquatic Weed Harvester (and Trash Skimmer) would be sistems), sufficient hydraulic pumping systems (to operate in all seasons & under all weather conditions), etc., plus fabricating the Mono Hull protons of stainless steel (instead of a conventional steel hull with zinc anodes as an option) to deal with the salinity of the tidal water. Obviously, when the tide goes out, the tracks, which would be individually reversible and have variable speed in hot directions, would take over both precise steering and propulsion when the hull bottoms out. 3. The "multi-function" unit wil	To be determined by BP	\$1,500,000
	Marsh/Shoreline Remediation & Restoration	Our solution for remediation, restoration and recovery is a holistic offering. In the plan, we include berm stabilization and sustainable, natural land building. Marshlands remediation and stabilizing are part of our plan. Our solutions include "dead zone" control. Our plan addresses pressing needs of: Fishing Industry (generally and specifically) Ecological Systems Marine Habitats and we include a variety of services to other stakeholders. Our plan works sustainably because we cooperate with nature, applying services, techniques, product, and Gulf Coast experience. Materials: USACE approved "biodegradable units" (24' x 28') filled with RZHO blends which absorb and adsorb hydrocarbons. In the approved containers, RZHO microbial values continually protect plant life, joining forces with existing in-situ decomposers. The "biodegradable units" are plugged with native marsh grasses and trees. The RZHO protects the sensitive pneumatophores of black mangrove to allow survival, should they be subject to contamination. Methodology: Units are strategically placed along shorelines at the water line, stabilized to endure tidal dynamics. The high performance grasses and trees are able to stand strong, owing to the physical design of the containers and the container content. In some areas of deployment, we use biodegradable stakes which maintain strength and hold for several months, allowing strong rooting and grow-in for the plants. With a 100% of proven growth.	Lafourche,Plaquemine s,Hancock,Jackson	
	Project Space Mop	There are still vast underwater plumes of oil in the gulf to this day, killing everything in their path as they migrate around. These plumes are vast in size, and should not be underestimated as to their continuing devastating effect on gulf wild-life eco-systems. The remaining oil in the gulf needs to be completely accurately mapped using NASA satellite imaging and environmental deflecting technology. With accurate maps in hand, then crews need to be dispatched to go underwater with long siphons and siphon up the oil plumes to waiting tankers that will take the oil ashore for reprocessing. This reclaimed oil can be used to help fill the national strategic oil reserve and help to drive the price of fuel down a bit. Once the oil is all "mopped up" then biologists can go into the areas that were saturated and assess the true environmental damage and remedies.		\$200,000,000

Agency/Entity/ Person	Project Title	Project Description/ Summary	Project Location	Estimated/Proposed Project Cost
	Louisiana Wetlands Redux	Coastal Erosion Abatement and Wetland Remediation Gary Holland Gary Holland Louisiana Wetlands Redux Project The post-Civil War era brought about the creation of The U.S. Army Corps of Engineers and their initial efforts to gain control of The Mississippi River. Through the building of massive years getters, the Mississippi River no longer overflowed it's barks during the seasonal Spring river floods and was contained within the Builty- ophispher tanked and leeper drafts. Corps Engineer, Robert Eads, responded to the necessity of deeper water and clear passages within the design of a jetty system at the River's mount into deeper waters, requiring deeper and deeper drafts. Corps of Louisiana's natural land building, losing rich sead strading, losing rich sead the natural ymantlanding delta. The Suid of Mexico. This engineered system literally turned of The suppose to Louisiana's natural land building, losing rich sead the and uturaly maintained the now finitisting delta. The sead deeper data sead the attraction to the Nev Oftenanes basin for development. This deposed entire habitas, ecosystems, and a growing human population to an increasing danger by the uncontested onslaught of Guil waters. The results of this manipulation of Nev flood control along with the advent of pumps to draft and on gray flood and was contended to the Nev Oftenanes that carried field oil and natural gas to refineres and short results of this manipulation to set in advert conditions. The result was the accelerated death and loss of marsh grayses. Waver Oystems and all marsh finand file oil and naturality established to flood waters. The results and the accelerated death and loss of marsh grayses. Waver Oystems and all marsh finand line and line advertion demanded increasing of wetland and the context of the set optication in the set set of safety from flood safety free optication in set and allowed for the initiation of safety atter invasion into the set and the set with a safety atter invasion into the set and the set and the set and th	St. Bernard	\$750,000
	Quantitative Fish and habitat assessment and monitoring, using scientific acoustics	A suite of tools that can be used from virtually any vessel of opportunity for collection of acoustic data and analysis software for assessment of substrate and habitat characteristics - as well as fish abundance and distribution in deeper waters. The BioSonics DT-X Digital Scientific Echosounder system is used for quantitative assessment of substrate class, submersed aquatic vegetation (SAV; location, density, canopy height), and fish biomass (distribution and quantity). The calibrated, portable system can be deployed from virtually any vessel and data can be analyzed by trained personnel to provide unbiased, quantitative assessment of biological and physical environmental variables. BioSonics provides hardware, software, training, support, and technical services. Clients include NOAA/NMFS, Bureau of Reclamation, Tribes, Universities, and private consultants. Additional information available on web site.		\$45,000
	GULF OF MEXICO HATCHERY AND FISHERIES RESTORATION CONSORTIUM	Problem: The Deepwater Horizon Oil Release (DWH) caused environmental and economic damage to fisheries in the northern Gulf of Mexico. America must employ novel and effective approaches to restore both economic and environmental wellbeing of the affected fisheries. In addition, habitat destruction caused by hurricanes and other man-made causes (over-fishing, erosion and spills) have led to significant decrease in Gulf fish populations during the last decade. Solution: Marine aquaculture of key species can be employed to restore fisheries through restocking and to restore found to restore national and international institutions, public and private, with significant hatchery technologies. Implementation Team: Gulf of Mexico Hatchery and Fisheries Restoration Consortium Gulf Coast Research Laboratory/University of Southern Mississippi (GCRL; lead institution) - University of Texas Marine Science Institute (UTMSI) - Louisiana University Marine Consortium (LUMCON) - Auburn University (AU) - Mote Marine Laboratory (MML) - University of Maryland- Baltimore (UMB) These institutions are leaders in marine aquaculture and stock enconnic approaches to implement, and transfer the technology to raise significant numbers of fish for fishery restoration and to stimulate private sector small business development. In addition to the implementation team, the consortium has established scientific, governmental agency and commercial advisory teams. Implementation Plan: The technology for aquaculture and fishery restoration of marine fish varies among species. This necessitates the collaborative involvement of these 6 leading institutions that have conducted research on over 10 of the most economically and ecologically important Gulf fish species. Among the species are those for which the technology to implement stocking, technologies for use by Gulf States fishery agencies and private industry. Similar efforts in the Mediterranean Sea led to a \$1 Billion industry in 10 years. The 2007 NOAA aquaculture prestoration advanced techn		\$60,000,000

Agency/Entity/ Person	Project Title		Project Location	Estimated/Proposed Project Cost
	Treat Subsurface Contamination	In wetlands, oil exists below the surface of the sediments. Inject MicroSorb microbes into subsurface to degrade oil. Below beaches, oil is floating on the groundwater. With horizontal drilling, injection wells and recovery wells can be placed. Inject MicroSorb microbes with seawater into the injection wells. Mobilize the oil and recover oil in recovery wells. Separate oil and use recovered water to mix with microbes and inject into injection wells. If there are still oiled oyster beds, install parallel aeration systems on each side of the bed. Inject MicroSorb microbes onto the beds. The aeration systems will supply oxygen to the microbes and improve the growth of oysters. The microbes will destroy remaining oil. In deep water where there are plumes on the seabed, install an aeration system and apply MicroSorb microbes. MicroSorb Environmental Products, Inc. is in part owned by Oppenheimer Biotechnology, Inc. The Oppenheimer Formula was the best microbial product in the BP Biochem Strike Team Report on NCPPL products conducted by Dr. Portier of LSU. The Oppenheimer Formula is capable of destroying PAHs as well as light ends in crude oil. I have a patent pending on subsurface aeration systems. Oil in sediments, on oyster beds and in subsurface plumes can be treated and destroyed more quickly than nature can provide. If you would like more information, please contact me. William E. Baird, PE MicroSorb Environmental Products, Inc. 104 Longwater Drive, Norwell, MA wbaird65@aol.com		
	Shoreline, Marsh Restoration and Recovery	Install RZHO filled TECH Units with grass and trees Includes all labor, equipment, insurance and management. Completed Projects: Project location: Pass a Loutre Louisiana - Technical design advisory and provider of RootZone Humus blend RZHO for GS Bags (special container fill & consultation as to scientific accuracy of specific oleophilic microbes and ecological correctness/safety of container contents and container materials) (latitude: 29.069608, longitude: -89.230950). Mississippi coastal restoration projects which include shore areas from Pass Christian, MS to Ocean Springs beach and inland coastal areas. Projects in Hancock, Harrison, and Jackson Counties of Mississippi. Chief Scientist John Wear, Trident Environmental Services & Technologies, Inc., serves as lead consultant, designer, advisor for the Mississippi projects and developer of methods which ensure bioremediation and vertical accretion for marshlands plant growth, with strong root development and nature-cooperative land building that includes tidal and river flow sediment capture.		
	Chenier Ronquille Barrier Island Restoration Project		Plaquemines	\$35,000,000
	Pelagic Longline Fishing Vessel and Permit Buyback in the Gulf of Mexico	The Gulf of Mexico is the only known spawning area for the western population of Atlantic bluefin tuna and the Deep Water Horizon spill occurred at the peak of the spawning season covering approximately 20% of the historic spawning area. The Gulf is home to dozens of other marine fish and wildlife that were impacted by the spill. All of these species are impacted by the pelagic longline (GOM PLL) fishery which encounters approximately 80 non-target marine species, including endangered sea turtles, and depleted sharks, bluefin tuna, and billfish. Government catch data from 2007-2009 indicates the fishery killed 43,245 non-target animals, including 6,009 lancetfish, 5,844 dolphinfish, 2,747 escolar, 1,745 sharks and rays, 858 wahoo, 794 billfish (marlin, sailfish, spearfish), 612 bluefin, and 169 bigeye tuna, and interacted with 137 leatherback and 17 loggerhead sea turtles. Actual mortality is much greater as only an average of 22% of the hooks set were observed, e.g., an estimated 423 bluefin are killed annually. A voluntary vessel and permit buyback program for the GOM PLL fleet would, depending on participation, significantly reduce the mortality caused by the fishery and help mitigate spill damage to bluefin and other finfish. To spur participation, establishment of a gear transition program would provide remaining PLL fishermen with funding and training to switch from PLL to green stick and swordfish buoy gear which would allow fishermen to continue targeting yellowfin tuna and swordfish, while significantly reducing bycatch mortality of other species. Finally, new rules to prohibit the use of PLL fishing gear in the Gulf would ensure that surface longlining does not return and negate the biological benefits achieved through a buyback and gear transition. The cost of a complete buyout of the fishery's 84 vessels and permits will depend on the structure of the buyout program. The environmental benefits of eliminating all PLL fishing in the GOM are more stra ightforward to calculate. According to government d		
	Increase the pace, quality and permanence of voluntary land and water conservation through the Partnership for Gulf Coast Land Conservation	The Partnership for Gulf Coast Land Conservation project The Partnership for Gulf Coast Land Conservation (PGCLC) is a new coalition of local, regional state and national land conservation organizations devoted to advancing land and water conservation in the Gulf of Mexico region. This initiative is organized under the auspices of the non-profit Land Trust Alliance (Alliance) and is patterned after other successful land trust coalitions across the country. Today our membership consists of 25 national, regional and local land trusts operating in the Gulf States. The Partnership's mission is to work together across the five Gulf of Mexico states to increase the pace, quality and permanence of voluntary land and water conservation in the coastal region. Land trusts are community-based non-profit organizations that work with landowners to permanently conserve forests, rivers, farms, ranches and other natural areas critical to a sustainable environment and healthy, thriving communities. Through this project, the Partnership proposes to: 1. Increase the effectiveness and efficiency of land trusts in the Gulf Region. 2. Develop and promote a public policy agenda which will reduce the barriers to private sector conservation measures in the region. Collaborative projects may be built around water quality, critical habitat, or other criteria. 4. Participate in landscape-scale conservation planning in collaboration with other conservation partners (resource agencies and other non-government organizations) that prioritizes habitat for endangered and threatened species, improvements to water quality, connectivity to other protected lands, trust resources and important cultural and recreational features. 5. Participate in and coordinate our efforts with other ong oing conservation planning and implementation activities through entities such as the Gulf of Mexico Foundation and others.		\$1,000,000
	Pelican Island Restoration Project	This project will restore the key Brown Pelican and other waterbird nesting islands in Barataria Bay, Louisiana, that were worst affected by the oil spill. The project will use heavy machinery to place rock riprap around the eroding islands, and to fill this with dredge material to secure the islands and expand the amount of bird nesting habitat. The project will be implemented in partnership with the locally-based Barataria Terrebonne National Estuary Program. A virtually identical project carried out to restore the nearby Queen Bess Island in the early 1990s was hugely successful and that island has since withstood hurricane Katrina and still has all the key bird nesting habitat intact (see: http://lacoast.gov/reports/pr/ba19prg2.pdf).	Plaquemines	\$2,500,000

Agency/Entity/ Person	Project Title	Project Description/ Summary	Project Location	Estimated/Proposed Project Cost
	Delacroix Island Protection and Restoration: A Hurricane Protection and Community Resilience Project	Proposed by Land Trust for Southeast Louisiana to Louisiana NEDA November 17, 2011 Delacroix Is and uncomported town in SL Bernard Parish, Louisiana, United States, Land Trust for Southeast Louisiana propases to use NRDA restandin funds to: 1 acquire (Intruc) field simple purchase) enart/1300 acres of marsh beginning at the confluence of the western bank of Bayou Terra Buffs and the southern bank of Bayou Gentilly 2, perform baseline assessments, develop and implement an Ecological Restoration Plane NETSTOREAU OVEFVEW OF DELACROX AND PROJECT NEED In the 1780s, Spanish Canary Islanders, or Isloños, settled in the arae after being given land grants form Spain. After setting the relative OF DELACROX AND PROJECT NEED In the 1780s, Spanish Canary Islanders, or Isloños, settled in the arae after being given land grants form Spain. After setting the relative OF DELACROX AND PROJECT NEED In the 1780s, Spanish Canary Islanders, or Isloños, Stocksey, Louisiana and Sholl Beach, Louisiana rear Lake Borgne were thriving communities. Seafood harvested by these fishemen in the 1800s and 1900s supplied NeW Orlean restaurants with a seemingly invehaustible supply of shrimp, fish hand orba. Previously connected to the outside world by boat, in the 1930s a road was constructed to 'the island' (in reality an inland area surrounded by marsh and bayous). Since the 20th century. Delacrok has been regionally famous for fishing and trapping, Like wuch of the area's fishery along with commercial and recreational fishing fleets, seafood and fuel dooks. By 2010, much of this fishing town had been reconstructed, with most new constructed dispersants were used in an attempt to protect hundreds of miles of beaches, wellands, and estuaries from wells. Jouisian and strapping after tar balls are of any of those families that had for generations reaped the bourties of seafood in the waters of Southeast Louisiana, and the Guff sinning and torism intrustries. Sintera and tiss core and the sinter as well and the sinte anot source and any o	St. Bernard	\$1,200,000
	Louisiana Reef Restoration	Approximately 85% of the world's natural oyster reefs have been lost, while the remaining natural reefs are considered the most imperiled marine habitat on earth. Although oyster reefs, in the Gulf of Mexico are characterized as being in "fair" condition (50-89% lost), the loss of ecosystem services has nonetheless been significant. Complete elimination of oyster reefs, or reduction of height and structural integrity of remaining oyster reefs, has contributed to increased wave energy and shoreline loss in many of Louisiana's productive bays. Additionally, the loss of structurally complex oyster reefs has significantly reduced available habitat used for foraging and refuge of a number of recreationally and commercially important fish and invertebrate species. This project will create approximately 74.8 miles (more accurate that the estimate of 91 miles given on this site) of substrate upon which oyster lava can attach, grow, and reproduce. The three locations of these reefs are the Bloxi Marshes in St. Bernard Parish, sites at the northern and southern end of Barataria Bay, and two locations in Terrebonne Bay. In Louisiana, TNC has installed nearly three miles of artificial oyster reef and is currently building just over an additional mile along coastal shoreline as part of three proof-of-concept projects. These projects, located in Vermilion and Barataria Bays and the Biloxi Marshes, began in 2010 with the goals of demonstrating oyster reef viability, coastlineprotection/factretion, fisheries response, and cost effectiveness. These projects are rigorously monitored with a standard protocol that allows for cross-project comparison. Constructed reefs are growing oysters and reducing wave energy reaching the shoreline; initial observations indicate that sediment is beginning to accrete between the reefs and shoreline. The requested funding would allow for the construction of 74.8 additional miles of oyster reef shuch would enhance estuarine productivity and protect hundreds of acres of coastal marshes. Given that	Terrebonne,Lafourche, Jefferson,Plaquemines ,St Bernard	\$77,000,000

Agency/Entity/ Person	Project Title	Project Description/ Summary	Project Location	Estimated/Proposed Project Cost
	GULF OF MEXICO HATCHERY AND FISHERIES RESTORATION CONSORTIUM	GULF OF MEXICO HATCHERY AND FISHERIES RESTORATION CONSORTIUM Problem: The Deepwater Horizon Oil Release (DWH) caused environmental and economic damage to fisheries in the northern Gulf of Mexico. America must employ novel and effective approaches to restore both economic and environmental well being of the affected fisheries. In addition, habitat destruction caused by hurricanes and other man-made causes (over-fishing, erosion and spills) have led to significant decrease in Gulf fish populations during the last decade. Solution: Marine aquaculture of key species can be employed to restore fisheries through restox(sing and to restore economic vitality through technology transfer and stimulation of small businesses resulting in job creation. This effort should be highly collaborative involving institutions in all five Gulf States as well as other national and international institutions, public and private, with significant hatchery technologies. Implementation Team: Gulf of Mexico Hatchery and Fisheries Restoration Consortium Gulf Coast Research Laboratory/University of Southern Mississippi (GCRL; lead institution) - University of Texas Marine Science Institute (UTMSI) - Louisiana University Marine Consortium (UMCON); - Aubum University (AU) - Mote Marine Laboratory (MML) - University of Maryland- Baltimore (UMB) These institutions are leaders in marine aquaculture and stock enhancement research, implementation, and technology transfer for the northern GOM. The consortium is built on established relationships and will employ the highest quality science and economic approaches to implement, and transfer the technology to raise significant numbers of fish for fishery restoration and to the implementation team, the consortium has established scientific, governmental agency and commercial advisory teams. Implementation Plan: The technology for aquaculture and fishery restoration of marine fis h varies among species. This necessitates the collaborative involvement of these 6 leading institutions that have conducted		\$60,000,000
	Addressing Marine Debris to Expedite Recovery along the Gulf Coast	The significant and long-term negative impacts along the Gulf Coast resulting from the Deepwater Horizon oil spill will require a suite of restoration projects. In addition to physical marsh restoration and other activities to restore resources, the entire Gulf region will significantly benefit from a targeted, sustained outreach and education campaign to improve the health of impacted resources. This type of restoration project, conducted as part of NRDA in the past, will reduce future injury to protected species - both marine mammals and sea turtles - and their habitats through the reduction of existing marine debris as well as the prevention of future introduction of hazards. By preventing preventable future injuries, this project will enhance the capacity for species and habitat recovery and the time of impact to recovery will be shortened. Enhancing nearshore and shoreline habitats through reducing impacts of marine debris will aid in the long-term, sustainable recovery of the Gulf Coast at an accelerated rate. Specifically, this project will effectively coordinate and execute a two-year, intense outreach and education campaign that will result in lasting changes after the project will engage all five states, maintain and improve partnerships with state and local organizations, and strengthen public engagement across the Gulf. This project t is specifically targeted to involve and educate Gulf Coast communities how marine mammals, sea turtles, and habitat will all directly benefit from debris prevention and removal. The project will also look to identify targeted areas for debris removal that will have the most impact to improve the ecological health of the Gulf. Key contacts associated with this project already have strong professional working relationships across th e region. As has been successfully demonstrated in previous projects in the Gulf Mexico, Sea Grant extension agents have a unique capacity to strengthen community involvement - including select communities where English is not the first langu		\$10,000,000
	LL&E South LaFourche Marsh Restoration and Levee Protection Porject	North Carolina based Restoration Systems (RS) proposed a very promising project to the South Lafourche Levee District that can feasibly be implemented for Natural Resource Damage Assessment compliance in 180 days from Notice to Proceed. The project described is the LL&E South Lafourche Marsh Restoration and Levee Protection Project. RS describes is a ¿Full- Delivery.¿ bonded restoration and mitigation banking company. The company has 22,000 acres of restored, preserved and enhanced wetlands and ecosystems at 40 locations in seven states. In Plaquemines Parish, RS is permitting the Jesuit Bend Wetland Mitigation and Coastal Protection Mitigation Bank. That project is identified in the Master List of restoration projects under consideration for Trustee finding pursuant to the BP oil spill Early Restoration Agreement. RS has the the right to acquire permanent conservation servitudes on the project areas upon completion of the five year-monitoring phase, or before if required. The company has agreed to allow Restoration Systems to make this proposal contingent on contract completion which is expected within the next month. Habitat improvement activities will be bonded and monitored for success over a five-year period or longer if required by the Trustees. RS has completed nearly 35 successful projects bonded for success in a similar manner. The company will utilize only A+ Rated surety companies which require substantial capital and assurance of implementation according to contract. The project is on the wet-side of the east and west banks of the Parish levees protecting the South Lafourche community and surrounding area. This area, easily visible on attached satellite photographs, has converted from marsh and cypress swamp over the last century to shallow, open water areas. Phase One has approximately 650 acres of marsh restoration and Phase Three has approximately 560 acres of marsh restoration and Phase Three has approximately 560 acres of marsh restoration and Phase Three has approximately 560 acres of marsh re	Lafourche	
	Deep Seafloor Habitat Restoration	Oil products from MC252 have covered a vast area of the deep seafloor, which may have sterilized the benthic habitat. Normal sedimentation rate in this area is appx. 1 cm/yr. Assuming burrowing organisms occupy the vertical space of -60 cm into the sediments, full habitat recovery might require 60 years of sediment deposition to isolate the oiled layer from the biota. A habitat restoration project of 25 km2 is proposed to provide vertical attachment surfaces above the oiled seafloor for occupation by endemic biota. The recommended substrate consists of a 4 m length of black iron pipe 3-inch diameter with 3- 1/2-inch holes spaced 70 cm apart starting at the top of the pipe. The bottom of the pipe is flared and embedded 10-inches into a conical-shaped, concrete drive-point 6-inch diameter X 24-inch length. At a density of 1 pipe/1,000 m2, 25,000 pipes are fabricated, loaded onto a barge and dropped into the Gulf using GPS coordinates for the project location grid. The force of gravity drives the descending pipe into the seafloor (>1,000 m BSL), allowing appx 3 m of pipe to extend above the oiled layer. Monitoring of the deep seafloor habitat grid (plus 60,000 acres adjacent) is performed for 10 years by a scientific team using ROVs (e.g., detached motorized submersibles or gliders) deployed from a research vessel. Telemetry data from the ROV is analyzed for species colonization of the pipe surface and the benthos, and pipe integrity (useful life estimated at 50 yrs). cost/pipe= \$25 \$625,000 delivery dockside \$3 \$75,000 Vessel transport DWH \$5 \$125,000 Total cost/pipe \$33 \$825,000 Scientific Team 1y \$300,000 Deep Submersible ROV \$500,000 Ship Time 60 days/yr \$300,000 1 yr monitoring cost \$1,100,000 1st yr total \$1,925,000 9 yr monitoring cost \$9,900,000 1 0 yr Total Project Cost \$11,825,000 Cost/m2= \$473,000 Cost/m2= \$0.47		\$11,825,000

Agency/Entity/ Person	Project Title	Project Description/ Summary	Project Location	Estimated/Proposed Project Cost
	Restore historic Gulf Sturgeon spawning grounds	Remove the sills on Bogue Chitto River at the Pearl River Lock and dam canal and on Pearl River at Pools Bluff. If there is too much political pressure to not remove them, install fish ladders capable and practicle for adult Gulf Sturgeon to move upstream of the sills to return to historic spawning grounds. There were over 28 individuals killed as a result of the Temple Inland release. Temple Inland or any purchaser of the mill including International Paper should fund the entire project.	St. Tammany,Washington	\$3,000,000
	Enhancements to marine private recreational fishing surveys	Make enhancements to the marine private recreational fishing survey to improve timeliness and spatial resolution of catch and fishing effort data for better management. Link to Injury: Private recreational anglers lost access to a considerable portion of federal and state waters in the northern Gulf that were closed to fishing during the BP oil disaster. Therefore, the angling public must be compensated for lost access to fishing as a service. Benefit and Rationale: Improving the private recreational survey in the Gulf of Mexico will help keep fishery resources healthy and available to anglers. Specifically, improving the timeliness and spatial resolution of catch and effort data can help fishery managers keep total catch within prescribed fishing limits and prevent recreational anglers from exceeding their quotas and incurring penalties. These improvements would benefit the public by lowering the likelihood of overfishing and accountability measures, which, if triggered, could result in shorter fishing seasons in the future.		
	Proposed Emergency Seagrass Restoration	Per descriptive information in documents entitled "A Concise Environmental Assessment (EA) for Emergency Restoration of Seagrass Impacts from the Deepwater Horizon Oil Spill Response", the following ideas can address and deal with the "Overview of OPA - Emergency Restoration Requirements" (para. 2.3.1 - Items # (3) and (5). I am suggesting that Aquatic Weed Harvester equipment be considered to methodically remove aquatic weeds & vegetation (i.e seagrass) that has been impacted by the oil spill and continues to contain oil residues. This process is not to "dig out" the weeds, but to harvest those weeds that continue to maintain oil residuesesentially, HARVESTING those designated weeds without impacting their root systems, thus allowing them to continue to thrive and grow, but without the oil residues on the newly growing vegetation. Aquatic weed harvesting is a known technology and can be accomplished at a reasonable cost. Item 3.2.1 - Description of Proposed Action. The Aquatic Weed Harvesters are basically shallow draft (under 12 inches), twin-pontoon (catamaran type) boats are propelled by twin hydraulically driven/reversible/variable speed paddle wheels. The weeds to be harvested are cut by reciprocating sickle knives (they can cut up to 12 ft wide and to variable depths of 6 ft.), and the weeds then land on and come up open mesh wide conveyors, then load into the vessels storage areas, where they can be further accumulated via storage bed conveyors. Once fully loaded, the Harvester can back up to shore areas, where they can be matched up & aligned w/ conveyorized Shore Conveyors that move the harvested weeds to dump trucks, etc. for off site removal. The entire operation will "avoid causing the same kind of damage to the seagrassses that response boats caused" Item 3.2.2 Site Identification and Characterization This Item indicates "depth contours of less than one meter depth", certainly with in the operating capability of the Weed Harvesters. T		\$500,000
	Aerating the Dead Zone	Begin near the mouth of the Mississippi River and install compressors to pump air into a network of pipelines to oxygenate the water from every oil platform in the area. Keep expanding outward into the Dead Zone and only run the operation during the rainy season. Adding oxygen, like all the delta catfish farmers do, will counter the effects of the depleted oxygen. The aerated surface turbulence will also help to rapidly evaporate hydrocarbons from any future oil spills. Eliminating the Dead Zone would be a much larger benefit to the USA than many of the other research and shoreline restoration plans submitted so far. The oil industry have thousands of miles of pipelines for their 4,000 oil platforms. If each platform had a few air compressors and an air hose pipeline with diffusor heads in a network spreading out two square miles you would have 8,000 square miles of quality water during the months of June, July and August. The Dead Zone estimate for this year is only 7,000 square miles. Compressors could be powered by something renewable or by the gas burn-off on the towers. Figure out how to do one and then it is a simple replicating process. The infrastructure would last for many years and the Dead Zone would rapidly disappear as nature rejuvenates itself into a highly productive, job creating, sustainable region. This may be a larger infrastructure project than you are ready to tackle but I am sure the US Army Corps of Engineers would be up to the task and complete it very fast. They can figure out how much it would cost. I believe the offshore oil industry might contribute also to prove they are good stewards of the environment. Maybe next year we can start harvesting from the former dead zone.		
	Blowout Preventer Backup Safety System (2nd project-Oil Containment Barrier Boom I & II)	Copies of Utility patents pending available.		\$1,000,000
	The Gulf Restoration Fund	The Gulf Restoration Fund supports organizations and individuals working on the restoration of the coastal and marine ecosystems of the Gulf of Mexico. The Gulf of Mexico is the ninth largest body of water in the world and home to over 15,000 different species of plants and animals. While the damages and impact of the BP Deepwater Horizon explosion and subsequent spill are still being assessed, this fund focuses on the other 80% of the Gulf that has been destroyed by decades of coastal development projects, agricultural runoff, overfishing and pollution.		
	Algal Community Chracterization and Photosynthetic Performance to Evluate Deepwater Horizon Recovery	Currently DH oil is trapped at the 500m contour, with sloshing bringing oil over the 300m contour. It is likely that the magnitude of this oil movement will increase as it becomes lighter, resulting in greater movement into shallower waters. Critical habitats occur in the 50-150 m contour, particularly micro- and macro-algae. These plants serve as a food resource that is passed trophically to higher consumers, provides refugia for various life stages of fish and shellfishes, and also is critical for sediment stabilization and nutrient recycling. Changes in composition of these primary producers can impact food web function. We propose the analysis of macroalgae and microalgae in terms of standing stock (species) as well as photosynthetic performance. We propose collection of sites along the 40-110 m depth contour at six banks (Flower Gardens west, Sonnier, Rezak, Stetson, Alderdice, Rankin) having long term macroalgal distributional studies (TAMU-CC, USL-Lafayette). We will augment this work examing microalgal distribution (diatoms) for taxonomic diversity from these same locations, and compare to epiphytes of herbarium specimens of macroalgae collected from these same sites. Photophysiology will be assessed by pigment assessment (HPLC), PAM fluorecence theoretical yield, as well as elemental composition of plants (ICP-MS). This data will allow direct correlation of impacts to potential alterations in physiology (short term response) and changes in community composition (long term effects). It is our opinion that the movement of oil onto shallow areas of the continental shelf will occur- the more important issue is to understand the timing and impact of this movement. Coupling taxonomy and physiological experimentation will provide rapid methods of assessment of this eventuality.		\$375,000

Agency/Entity/	Project	Project Description/	Project	Estimated/Proposed
Person	Title	Summary	Location	Project Cost
	The Development of The Advanced Real Time GNSS and Physical Atmosphere and Ocean Observing System within the Gulf of Mexico	The Development of The Advanced Real Time GNSS and Physical Atmosphere and Ocean Observing System within the GuT Mexico Contral Blacker Institute for Surveying and Science Texas Advamp University Corporation for Annormal of Mexico. The primary instrument of a each cluster will be a geoded capability Colon Margino Science (Second Development) and a strange information of the second for System (Second Development) and a strange information of the second for System (Second Development) and strange information (Second Development) and Science Texas Advanced Information Capability of Mexico. The province information Capability of the Propose of the GuT (Second Development) and Science Texas Advanced Information Capability of the Propio. The development of this instrumentation on offshore indensity Science (Second Development) and Science Science (Second Development) and Science Science (Second Development) and Science Science (Second Development of the Science Science). The advance Science Scienc		\$16,000,000

Agency/Entity/ Person	Project Title	Project Description/ Summary	Project Location	Estimated/Proposed Project Cost
	Restoring critical habitats in the Gulf of Mexico Marine Protected Area Network	In April 2011, the Rookery Bay National Estuarine Research Reserve (RBNERR) hosted a two-day workshop in Naples, Florida, with funding support from NOAA's Marine Protected Area (MPA) Center, that brought representatives from four key agencies managing MPAs in the Gulf together to discuss collaborative efforts. NOAA's NERRs and NMS, and DOI's NPS and NWRs were represented. Outcomes of the workshop included a commitment from the Gulf MPA partners to work together to build a framework for regional response to catastrophic events such as the Deepwater Horizon spill, share information and technology relating to climate science, and to seek regional opportunities to advance common stewardship goals of MPAs such as habitat restoration. A regional approach to restoring critical marine and coastal habitats within the Gulf of Mexico MPA Network has significant benefits: -Gulf MPAs already have long-term monitoring and GIS capabilities that can effectively track changing environmental conditions correlating with restoration success, such as water qualityGulf MPAs have on-the-ground programs in place designed to provide protection and increase awarenwess of the need to conserve resources, such as law enforcent, education, outreach and training, visitor use management, and active community-based volunteer programsGulf MPAs have a diverse range of critical marine and coastal habitats within their designated boundaries (e.g corals, seagrasses, oyster reefs, mangroves, saltmarshes) including offshore submerged resources, that link directly to the life cycles and migratory patterns observed in economically important marine species including various species of sportfish, shrimp, and crabs. Envisioned is a three-year regional collaborative restoration project that builds on the strengths of the newly established Gulf of Mexico MPA Network noted above. RBNERR, with support from NOAA, is currently working on developing the initial framework and communications/training supp ort for the Gulf Network. The proposed regional habit		\$50,000
	Enhancements to marine charter for-hire fishing surveys	Make enhancements to the charter for-hire telephone fishing effort survey for improving fisheries management. Link to Injury: Members of the public who hire charter boats to fish offshore lost access to a considerable portion of federal and state waters in the northern Gulf of Mexico that were closed to fishing during the BP oil disaster. Charter boats provide access to offshore fishery resources for members of the public who do not own vessels themselves. Benefit and Rationale: A telephone survey is the primary method used by fishery managers to collect charter for-hire fishing effort, which helps track quota usage. Making enhancements to the survey, such as increasing frequency and sample size, would result in more effective monitoring of fishing effort, improved management and possibly longer fishing seasons. Better data from enhanced telephone surveys would help fishery managers be more responsive and adaptive in their management of fishery species exposed to oil. Other: This project could be compensatory in nature if a reduction in fishing that anglers experienced in 2010 due to oil-related fishery closures is offset in the future by extending fishing seasons made possible through better (more accurate and precise) data on fishing effort. For example, an enhanced charter for-hire telephone survey in summer 2010 increased the precision of catch and effort estimates that allowed, in part, the red snapper fishery to reopen in the fall of 2010 after a summer closure.		\$5,000,000
	Mechanically Produced Thermocline (Hurricane Barrier)	The Gulf of Mexico is expected to be Oxygen depleted for the next ten years due to the accelerated bacterial activity feeding on the oil in the deep. We propose a system to oxygenate the surface waters and increasing the available food at the bottom of the food chain by promoting phytoplankton growth. The Mechanically Produced Thermocline Based Ocean Temperature Regulatory System is a system to pump cold water from a depth sufficient enough to produce a thermocline on the surface of the oceae. The difference in temperature and salinity between the surface in most tropical and subtropical seas is sufficient to create a thermocline. The system to create the thermocline consists of a floating pump surrounded by a separation barrier, with a feed tube attached to the bottom of the pump. The pump in the system that we have designed is powered by ocean currents, but the concept is not limited to the use of our pump. The pump we have designed is a floating vessel with turbines set into each of its two sides. The turbines are directly geared to an impeller. The impeller pumps water from the top of the column of water in the feed tube is open at the bottom. The water that is replacing the water that is being pumped is coming up from depths up to 2000-3000 ft. The water that is pumped off of the top of the column of water overflows the pump and hangs down into the deep water. The feed tube is a flexible membrane that is seamed into the shape of a tube which is open on each end. The feed tube is kept in a vertical position by lines which are attached to the bottom of the pump, ang down into the pump, hang down the length of the tube is attached to the ubel of the tube is water reastly of the ube is water reastly of the separation barrier extends out to an impletion to an impeller the substance. The separation barrier extends out to an inflated ring, which is attached to the bottom of the pump and hangs down into the deep water. The feed tube is kept open with rings which are attached to the inside of the tube is suppended		\$82,500,000
	Blue Crab Trap Removal	Crab traps are a significant problem in the Gulf of Mexico, having negative impacts on habitat and species. Derelict gear such as blue crab traps can cause a number of problems since throughout the Gulf of Mexico, more than 250,000 traps are thought to be added to the derelict population each year (Guillory 2001). The most significant is that they continue to catch and kill a variety of species, in a process called ghost fishing. Traps can also damage habitat, interact with threatened and protected species, and introduce debris into the food web. They also hinder commercial operations such as shrimp fishing and can result in damage to boats and injuries to people. Derelict gear can persist for decades once it is lost. These traps can be physically removed during winter months due to the shallow water depths at that time of year. This is a "shovel-ready" project that would involve both state partners as well as local fishermen who would be contracted to conduct the removal. Based on estimated annual trap losses, including increased loss rates due to hurricanes and storms, it is estimated that this project could retrieve 500,000 derelict crab pots if fully funded. States have derelict trap programs that are habitually compromised by inconsistent budgets and participation rates. There are no NEPA concerns, with the only legal requirement being coordination with State agencies for short-term closures to facilitate removal activities. Removal will positively impact species by minimizing bycatch, including more than 20 species of fish and 6 species of invertebrates. The number of derelict trap is on a percentage basis for each Gulf state range widely: 30%-50% in Florida; 20%-50% in Alabama; 20%-30% in Mississippi; and up to 100% in Louisiana (Guillory 2001). Rolling fishe ry closures, coordinated closely with the most appropriate agency in each state, will allow for the physical collection of derelict or lost blue crab traps. States independently manage their own existing trap removal efforts, and this restoration pr		\$10,000,000

Agency/Entity/ Person	Project Title	Project Description/ Summary	Project Location	Estimated/Proposed Project Cost
	Marshalling the Mussel for Shoreline Stabilization	Louisiana's coastal land loss is significant and well-documented. Hard structure has been used for decades to deter ension with limited success and high cost. In particular, hard structures designed to recruit and grow oysters are oppular and currently being tested in several locations for improved shoreline resiliency. While oysters are often cited as key species and critical bio-engineers for shallow water coastal ecosystems, they may not be the best choice since (1) building thard-structure for oyster restrument is ocally. (2) there are limited locations with suitable water access and vaseal access, and (3) the oyster's primary value to many is from its harvest value, which in values effect reation voluble to use a different native biadue ecosystem engineer which does not require hard structure, and is not harvestojed for its economic value. Such to building hard structure for oyster refere for shorehold as outsets is found. As with all mussel species, ribbed mussel attructure, by spasi threads to beards and came he found attractured as outsets in toruct. As with all mussel species, ribbed mussels attructure, set is local. As with all mussels attracture is optical, and the advantage of mussels is clear in that hard structures is not required for their populations to thrive, significantly decreasing the cost associated with shoreline restoration and protection, and reducing the need to locate materials suitable for providing are fibase (i.e., linestone rock, cement structures, which are advantage of mussel attractures (agt. 50 million, havest of these applicated at the country. Lastly, culture methods are well expected at the found of a farmet hard structures. Suitable constitutions and hard structures are as a species of economic interest, title and may associated with shoreline restoration of these bivalves in a species of economic harvest value, policial debates as to the protection from harvest (agt. 50 million harvest values), culture methods are well engineer tractors and at the counts and aspecies of e		\$155,592
	Door Point and Pelican Point Living Shoreline Stabilization Project	This project provides for the fabrication and installation of bio-induced oyster reefs to stabilize Door Point and Pelican Point shoreline and help restore and sustain valuable and sensitive estuarine ecosystems. Shoreline stabilization will be accomplished through the attenuation of wave energy utilizing vertical profile oyster reefs and shoreline armoring utilizing aggregate cultch. The vertical profile units function as a substrate for oyster spat attachment and allow growth of an intertidal oyster reef that expands linearly and vertically. This reef dampens and dissipates wave action thereby retarding erosion and undercutting of the marsh platform. Vertical reef units also enhance species habitat diversity and provides oyster larvae for recruitment to adjacent oyster grounds. ReefBlk vertical reef technology is successfully in use in St Bernard Parish and along other estuarine shorelines in Louisiana, Texas, Alabama and Florida. The use of cultch substrate provides immediate shoreline armoring and similarly induces oyster growth which serves to create long-term armoring through shoreline oyster shell accretion and deposition within the project area. This form of natural armoring occurs throughout the Biloxi Marsh area.	St Bernard	\$3,500,000
	Cranetown Bay Living Shoreline Stabilization	The project includes installation of approximately ReefBlk units and the application of #57 concrete aggregate as cultch 4-8" thick to a distance between 50-150 feet from the shoreline. The orientation will create a lagoon-like area of calmer water favorable for creation of marine nursery habitat. Coastal Environments, Inc and partners propose to fabricate and install bio-induced oyster reefs to stabilize Drum Island shoreline and help restore and sustain valuable and sensitive estuarine ecosystems. Shoreline stabilization will be accomplished through both the attenuation of wave energy utilizing ReefBlk vertical profile oyster reefs and shoreline armoring utilizing aggregate cultch. The vertical profile ReefBlk units function as a substrate for oyster spat attachment and allow growth of an intertidal oyster reef that expands linearly and vertically. This reef dampens and dissipates wave action thereby retarding erosion and undercutting of the marsh platform. ReefBlk also enhances species habitat diversity and provides oyster larvae for recruitment to adjacent oyster grounds, thus increasing an area's economic value as related to commercial and recreational fishing, oyster harvesting and ecotourism. ReefBlk technology is successfully in use along estuarine shorelines in Texas, Louisiana, Alabama and Florida. The use of cultch substrate provides immediate shoreline armoring and similarly induces oyster growth which serves to create long-term armoring through shoreline oyster shell accretion and deposition within the project area. This form of natural armoring occurs throughout the Biloxi Marsh area. This project will stabilize up to 1100' of highly eroding shoreline by strategic alignment of ReefBlk units will create a lagoon-like habitat in a portio n of the protected area to facilitate overall marine nursery activity.	St Bernard	\$2,000,000
	Cranetown Bay Living Shoreline Stabilization Project	Coastal Environments, Inc and partners propose to fabricate and install bio-induced oyster reefs to stabilize Cranetown Bay shoreline and help restore and sustain valuable and sensitive estuarine ecosystems. Shoreline stabilization will be accomplished through both the attenuation of wave energy utilizing ReefBlk vertical profile oyster reefs and shoreline armoring utilizing aggregate cultch. The vertical profile ReefBlk units function as a substrate for oyster spat attachment and allow growth of an intertidal oyster reef that expands linearly and vertically. This reef dampens and dissipates wave action thereby retarding erosion and undercutting of the marsh platform. ReefBlk technology is successfully in use along estuarine shorelines in Texas, Louisiana, Alabama and Florida. The use of cultch substrate provides immediate shoreline armoring and similarly induces oyster growth which serves to create long-term armoring through shoreline oyster shell accretion and deposition within the project area. This form of natural armoring occurs throughout the Biloxi Marsh area. This project will stabilize eroding shoreline by strategic alignment of ReefBlk units and the application of #57 concrete aggregate as cultch 4-8" thick to a distance between 50-150' from the shoreline. Given appropriate bottom conditions, alignment of the ReefBlk units will create a lagoon-like habitat in a portion of the protected area to facilitate overall marine nursery activity. The project can be developed and implemented in shovel-ready fashion. CEI's experiencee obtaining permits for The Nature Conservancy's Lake Eloi ReefBlk project and establishing landowner protocols combined with easily expandable current ReefBlk operations in Hopedale, La, ensures rapid approval and implementation of the project. The fabrication and staging for this project will occur in St Bernard Parish creating jobs to offset the negative impacts of the Deepwater Horizon Spill to the fisheries ind ustry of the region.	St Bernard	\$2,500,000

Agency/Entity/ Person	Project Title	Project Description/ Summary	Project Location	Estimated/Proposec Project Cost
	Drum Bay/Fishing Smack Bay Living Shoreline	Coastal Environments, Inc and partners propose to fabricate and install bio-induced oyster reefs to stabilize shoreline and help restore and sustain valuable and sensitive estuarine ecosystems. Shoreline stabilization will be accomplished through both the attenuation of wave energy utilizing ReefBlk vertical profile oyster reefs and shoreline armoring utilizing aggregate cultch. The project is an important aspect of maintaining the area's salinity regime for oyster production and preserving the storm buffering capacity of the Biloxi Marsh. The vertical profile ReefBlk units function as a substrate for oyster spat attachment and allow growth of an intertidal oyster reef that expands linearly and vertically. This reef dampens and dissipates wave action thereby retarding erosion and undercutting of the marsh platform. ReefBlk technology is successfully in use along estuarine shorelines in Texas, Louisiana, Alabama and Florida. The use of cultch substrate provides immediate shoreline armoring and similarly induces oyster growth which serves to create long-term armoring through shoreline oyster shell accretion and deposition within the project area. This form of natural armoring occurs throughout the Biloxi Marsh area. This project will stabilize highly eroding shoreline by strategic alignment of ReefBlk units and the application of #57 concrete aggregate as cultch 4-8" thick to a distance between 50-100 from the shoreline at strategic locations. Given appropriate bottom conditions, alignment of the ReefBlk units will create a lagoon-like habitat in a portion of the project area to facilitate overall marine nursery activity.		\$9,000,000
	Evaluating the effectiveness of restoration projects as waterbird habitat along the Gulf Coast	Many construction and restoration projects have been conducted on the Gulf of Mexico to create and restore areas for use by wading birds and shorebirds. However, many of these projects have not been adequately evaluated to determine the actual success relative to providing appropriate habitat for different bird species. The time that projects are useful as habitats is also not well known. Differences in physical and other characteristics of different projects may lead to differential use by birds and affect their useful life. It would be useful to determine what the effectiveness of different restoration projects are for different bird species so as to better construct or restore for conditions that are the most favorable in creating nesting habitat. For example, are some projects only used for resting and loafing versus nesting? Is the density of particular nesting species different on different projects because of the different characteristics created in different islands? The Gulf Coast Bird Observatory proposal presented here would be to develop and implement a standardized Gulf Coast-wide protocol to evaluate all restoration efforts to date to define the best restoration practices that can then be applied to new restoration efforts relative to establishing bird habitat.	multiple	\$2,000,000
	Bird Friendly City Initiative	Establish a grant program that would provide funds or awards to towns along the gulf coast that establish bird friendly initiatives. A non-profit could be tasked with defining what qualifies as bird friendly and establish the program. I believe beach towns along the gulf coast would be willing to establish bird friendly measures if there was some funding involved. Such measures could include fencing dunes areas for least tern nesting sites, establish dog leash laws, establishing clear beach access points to beach that avoids dunes and nesting habitat, leaving the wrack alone, etc.		
	Sodium Percarbonate dead zone oxygen replacement	Dispense Sodium Percarbonate tablets into the area that will become the season's dead zone just as the rainy season washes the nutrients into the area. Each tablet would represent a missing plant on the seabed and supply dissolved oxygen for a month. Similar to salting the highway in winter this inexpensive "oxygen pill" might keep the fisheries and related industries open. Stop dropping these pills when the annual algae bloom finishes it's cycle. Drop drop fiz fiz oh what a cheap relief it is. http://www.runyoutech.com/percarbonate_spec.htm		\$10,000,000
	SAV-E: SAV Establishment plan.	SAV (Submersed aquatic vegetation) are #1 for fisheries habitat. While a focus in fisheries resources has been on marshes and marsh edge as valuable habitat, abundance of nekton is even higher in SAV (Rozas and Minello). This resource does not receive planning, restoration, or grant support mainly because it has not been inventoried in the the muddy waters of the northern Gulf coast (Merino et al.). Whereas other states that have inventoried sea grasses, recognize and support their fishery resource through state management plans, the northern Gulf state most affected by the oil spill has not. Louisiana, having the majority of the nations deltas, has the greatest potential for SAV that would aid in water quality and fisheries habitat. These functions are well recognized and supported in the the Chesapeake Bay area. These functions help offset those caused by oil spills, both the DWH and future events. 1.) Survey the resource 2.) Convene a panel of experts to establish a plan, based on the areas and opportunities of need 3.) Provide guidance for community-based restoration on execution 4.) Get the state and restoration in the northern gulf to implement the plan along with other restoration programs, such as the CWPPRA, LCA, and CIAP.		
	Saving the Gulf Coast one bale at a time.	We are a Louisiana Non-Profit 501(c)(3) Corporation (pending) devoted to preservation and reclamation of the Gulf Coast. We have developed and perfected the use of locally grown hay and wheat straw to mitigate, prevent, and ultimately reverse coastal erosion. Our process not only stops erosion, it also restores nesting and colonization sites for the countless species of birds that are native to the Louisiana Gulf Coast, including the Brown Pelican. When fully deployed, our process will clean and restore existing habitats while literally creating new wildlife havens to be enjoyed by future generations. Our process uses round hay bales produced by American farmers and delivered by American truckers. The environmental benefits of using hay instead of toxic chemical dispersants are plainly obvious. Hay is the only truly "green" solution available to preserve, restore and reclaim our Gulf coast. Hay has incredible natural absorption capacity and has proven ability to stop and even reverse coastal soil erosion. We propose to purchase large quantities of hay and wheat straw from regional farmers, paying them a favorable price-per-ton for delivery to established distribution points along the Gulf Coast. 1000 pound plus round hay bales will serve as barriers along the coastal areas and wetlands around the gulf region. Our market research shows a fully adequate supply of hay is readily available. In particular, there is 200,000 to 400,000 acres of winter wheat planted in Louisiana alone each year. We would like to create a market for the farmers by baling the straw that is leftover after the wheat is harvested. This leftover straw is usually just burned in the field. LSU and the Wildlife and Fisheries Department have expressed interest in coming in behind our barriers to plant marsh grasses and mangrove trees. They feel that they will get an additional 2-3 years of protection from our plan. In time the wicking of the hay will collect and create sediments and for m a natural barrier. This plan is just a larger scale of wh	LA	\$250,000
	vessels of opportunity	Hire local fishing boats to collect long-term data on the environmental impacts of the spill. Find out if the tar on the bottom is being digested by natural organisms and identify which ones. Figure out the rate that the tar and oil is biodegrading. Do definitive research on whether dispersants are safe for the environment or do they do more damage than the original spill? Do experiments on different types of bio-remediation on the beaches and in the wetlands to see whether they are effective. If they work use them on a large scale.		
	Ocean floor Recovery Project	Build large vacuum cleaners to pipe up the oil that is laying just below the ocean floor. The oil can be pumped and filtered into tankers. It's right there. Scoop it up it up. It's money in the bank. I don't want a dime. I would just like to give money made to 5 charity's and the people who clean up the gulf.		
	Low-cost, 10km-range Oil Spill Sensor and Spread- predictive Sensor Deployment	This project will establish a low-cost, remote oil spread monitoring system with the following features: - Oil Sensor Design: There is an urgent need for inexpensive, weather-robust oil spill sensors that can wirelessly report oil data. Existing oil spill sensing technologies have the following drawbacks: (1) Inaccuracy: Infrared thermal sensing and ultrasonic wave / pulse cannot accurately detect oil existence and oil thickness levels because the temperature, weather, and water current can greatly change their readings. (2) High-cost: SAR imaging and laser fluorosensors use heavy, expensive, large-size devices, and thus are not suitable to large area monitoring. (3) Power inefficiency: Although some wireless sensors can use low-cost light array sensors to detect oil thickness, their chip designs have not emphasized low-power circuit layout. More importantly, it does not have long-distance wireless transmission capability due to its use of common, low-sensitivity antenna (to be discussed in next item). In this research, we will design a low-power, low-cost, weather-robust oil spill sensor and its corresponding sensors. Due to the large area monitoring of sea surface, the existing wireless sensors cannot be used here due to their short RF communication range (typically less than 100 m). The windy sea weather and harsh water current could make any two neighboring sensor separate from each other for a distance of >100 meters (even though the proposed sensors are adhesive to the oil). In this project, we will use our unique ferrite miniature antenna technology to achieve a 10-km RF communication distance and 1-km neighbor communication range. If an oil sensor cannot use its neighbors to relay the sensing data, it can directly send signals to a wireless base station. Those flo atable base stations are pre-deployed sporadically on the sea surface. A sensor can communicate with its neighbors or 10-km away base stations Oil spread boundary estimation: It is important to build an accurate oil spread trend estimation		\$350,000

Agency/Entity/ Person	Project Title	Project Description/ Summary	Project Location	Estimated/Proposed Project Cost
	Coastal Land and Marsh Protection	This is a general recommendation, not tied to a specific project: Instead of habitat restoration, focus instead on purchasing lands in fee title or in easement to protect these fragile and ecologically important areas that are threatened by future development while they still exist. As you know, land development usually causes condiitons that are irreversible. By protecting these areas in perpetuity, we would permanently protect these areas and the ecological services they provide for a multitude of coastal terrestrial and aquatic species. By doing so, we not only protect habitat for many species, but also prevent future damage to human structures as a result of climate change (severe weather events such as hurricanes, sea level rise, etc.). It is my personal opinion that protecting as much currently undeveloped land as is possible from future land development, especially in coastal areas that typical exhibit a more rapid growth rate than in other areas, is the singlemost important thing we should be doing with available funding. To me it is a more valuable use of dollars than habitat restoration, which is very costly and may or may not be successful.		
	Habitat Mapping for Improved Stock Assessments and Developing an Integrated Habitat Restoration Approach for Marine Habitats	Habitat mapping will facilitate comparisons of species distributions and abundances across like habitats, allowing scientists to better stratify fishery-independent sampling by habitat type and improve the quality of information used to assess the health of fish populations. Habitat mapping is critical following the BP Deepwater Horizon disaster because fishery scientists will need the maximum amount of spatial precision to detect changes in abundance of fish exposed to or injured by oil or chemical dispersants. This information would also reduce the scientific uncertainty used to define catch limits and would improve managers' ability to aid the recovery of injured fish species through suitable measures. A better understanding of habitat types and distributions generated through habitat mapping would also help the Deepwater Horizon BP Trustee Council identify habitats for restoration that would provide services of the same type and quality and of comparable value to those lost. Results of habitat mapping could be used in an Integrated Habitat Restoration Approach, which is a comprehensive plan based on restoration of key habitats that, together, will benefit the range of different resources injured by the release of Deepwater Horizon BP oil or related response effort. This project will also lay the foundation for broader research and management applications of habitat mapping, and has the potential to be integrated with additional information systems. For example, coordination with oceanographic data (Gulf Coastal and Ocean Observing System) or the development a fishing vessel data collection system habitat maps could be incorporated into real-time management and research tools. The cost of this project is scalable, depending on the size of area and degree of resolution selected for mapping. Prioritizing habitat mapping activities can be done in consultation with the Southeast Fisheries Science Center whose stock assessment scientists would be among the primary users of this information. Time to implementation		
	N&P pollution control, and restoring clean water	We have a "SLOW", dissolving-in-water 1 kilo log, which can be dropped by helicopter or by hand into any water area. The Log contains a patented formula of Fertilizer, which allows the DIATOMS to bloom and become the dominant algae and clean up the water. 1 log will clean approx 1 million gallons.		
	Increased Catch and Effort Reporting for the Gulf of Mexico's Marine Recreational Fishery Based on 1-month waves	Recreational anglers lost access to a considerable portion of federal and state waters in the northern Gulf that were closed to fishing during the BP oil disaster. Fishery closures amount to lost ecosystem services or human uses of resources that the Natural Resource Trustees are required to estimate and offset through appropriate compensatory restoration projects. One strategy for compensating the angling public for lost fishing access is making investments in fishery management tools that help keep fishery resources healthy and available to anglers. One such tool is the Marine Recreational Fisheries Statistics Survey (MRFSS), which collects data on recreational fisheries data used to estimate total catch. The public can be compensated for lost access to fishing grounds during the 2010 Deepwater Horizon BP oil spill by establishing a one month survey reporting waves versus the current two month reporting waves of MRFSS. A more timely reporting system would benefit the public by lowering the likelihood of overfishing and accountability measures (i.e., penalties), which if triggered, could result in a shorter fishing season. Increased data collection and reporting periods will lead to more precise and timely catch estimates. MRFSS in the Gulf of Mexico does not produce timely fishery catch and effort estimates required by managers. The MRFSS catch and effort estimates are based on a two month data collection waves with estimates produced up to 45 days after the end of a wave. For reporting to be on one month waves, with sufficient precision for management, an increase in sampling will need to occur. MRIP proposes to meet this goal; however a concurrent increased funding allotment has not been secured. Survey costs, on average, will need to double from the current level of funding. The National Research Council's 2006 Review of Recreational Fisheries Survey Methods, recommended for one month reporting of catch and effort estimates be implemented. The Marine Recrea tional Information Program (MRIP) is redesigning		\$10,000,000
	Brush Island Bird Rookery Conservation Project	Brush Island is recognized by the Louisiana Department of Wildlife and Fisheries as a rookery for a variety of bird species. Pelicans, sea gulls, terns, American Oyster Catchers and Piping Plover among other species inhabit the island. The island provides a combination of oyster ridges and marsh/shell island platform conducive for nesting of these species. However, the island shoreline has deteriorated significantly as a result of high energy storm and normal wave erosion. The project will create a shoreline protection barrier beginning on the northwestern corner of the island and extending approximately one-quarter mile down the southeastern shoreline utilizing vertical oyster reefs (ReefBlk) and oyster cultch. ReefBlk units will be deployed and #57 concrete aggregate will be spread in strategic locations to a thickness of 4-8 inches extending from the shoreline at mean high tide into the water for a distance of 50-150'. The vertical profile ReefBlk units function as a substrate for oyster spat attachment and allow growth of an intertidal oyster reef that expands linearly and vertically. This reef dampens and dissipates wave action thereby retarding erosion and undercut of the marsh platform. ReefBlk also enhances species habitat diversity and provides oyster larvae for recruitment to adjacent oyster grounds, thus increasing an area's economic value as related to commercial and recreational fishing, oyster harvesting and ecotourism. ReefBlk technology is successfully in use along estuarine shoreline oyster shoreline oyster shoreline armoring and similarly induces oyster growth which serves to create long-term armoring through shoreline oyster shoreline and was cleaned under STRs issued by Unified Command and it s successors. This project will be a part of the overall scope of education and research contemplated for the Oyster Research Center at Hopedale which is also listed under NOAA NRDA projects.	St Bernard	\$750,000
	Deepwater Pass Living Shoreline Stabilization	Project Description: 30° 0'38.74"N, 89°12'51.92"W 30° 0'43.79"N, 89°12'59.14"W Coastal Environments, Inc and partners propose to fabricate and install bio-induced oyster reefs to stabilize the shoreline and help restore and sustain valuable and sensitive estuarine ecosystems. The project will prevent breaching of the narrow marsh/shell shoreline and resultant exposure of the interior bay to high energy open water conditions. Such a breach would accelerate island deterioration. This project will stabilize up to approximately 800' of shoreline by restoring intertidal oyster reef habitat using a cost-efficient and effective vertical breakwater technology called ReefBlk combined with cultch spreading. The ReefBlk units function as a substrate for oyster spat attachment and allow growth of an intertidal oyster reef that provides both shoreline protection and habitat for estuarine organisms. As oyster growth progresses and the reef unit becomes more dense, the bio-engineered attructure dampens and dissipates wave energy to protect the estuarine marsh from erosion. These proven living shoreline and erosion control methods are currently inducing the growth of bio-engineered and self-sustainable living oyster reefs that expand both linearly and vertically to buffer wave action and retard erosion along estuarine shorelines in Texas, Louisiana, Alabama and Florida. High vertical profile oyster grounds, thus increasing an area's economic value as related to commercial and recreational fishing, oyster harvesting and ecotourism. The proposed use of cultch to armor the shoreline through oyster shell accretion and deposition within the ReefBlk area will add to the proven benefits of ReefBlk. The project includes installation of approximately 800' of ReefBlk units aligned parallel to the shore and the application of #57 concrete aggregate as cultch 4-8" thick to a distance between 50-100' from the shoreline. The project area is recognized as a historic rookery by the Louisiana Department of Wildlife and Fisheries. SCAT reported		\$700,000

Agency/Entity/ Person	Project Title	Project Description/ Summary	Project Location	Estimated/Proposed Project Cost
	Grand Pass Living Shoreline Stabilization Project	30° 6'10.14"N, 89° 14'56.01"W 30° 6'17.84"N, 89° 14'57.60"W Coastal Environments, Inc and partners propose to fabricate and install bio-induced oyster reefs to stabilize shorelines and help restore and sustain valuable and sensitive estuarine ecosystems in the Biloxi Marsh. This project will stabilize the shoreline by restoring intertidal oyster reef habitat using a cost-efficient and effective vertical breakwater technology called ReefBlk. The ReefBlk units function as a substrate for oyster spat attachment and allow growth of an intertidal oyster reef that provides both shoreline protection and habitat for estuarine organisms. As oyster growth progresses and the reef unit becomes more dense, the bioengineered structure dampens and dissipates wave energy and protects the estuarine marsh from erosion. These proven living shoreline and erosion control methods are currently inducing the growth of bio-engineered and self-sustainable living oyster reefs also enhance species habitat diversity and vertically to buffer wave action and retard erosion along estuarine shorelines in Texas, Louisiana, Alabama and Florida. High vertical profile oyster reefs also enhance species habitat diversity and provide oyster larvae for recruitment to adjacent pubic oyster grounds, thus increasing an area's economic value as related to commercial and recreational fishing, oyster harvesting and ecotourism. The proposed use of cultch to armor the shoreline through oyster shell accretion and deposition within the ReefBlk area will add to the proven benefits of ReefBlk. The project will stabilize approximately 800' of shoreline. The ReefBlk units function as substrate for oyster spat attachment and allow growth of an intertidal reef. The project mach has subjected between 50-75 from the shoreline. The ReefBlk units and cultch function as substrate for oyster spat attachment and allow growth of an intertidal reef. The project reach, but including the project reach, there was contiguous shoreline oiling for over six miles in this area. This	St Bernard	\$650,000
	Comfort Island Living Shoreline Stabiliation Project	29 49' 25.45, 89 15' 4.19 to 29 49' 26.74, 89 14' 47.65 Coastal Environments, Inc and partners propose to fabricate and install bio-induced oyster reefs to stabilize Comfort Island shoreline and help restore and sustain valuable and sensitive estuarine ecosystems. Shoreline stabilization will be accomplished through both the attenuation of wave energy utilizing ReefBlk vertical profile oyster reefs and shoreline armoring utilizing aggregate cultch. The vertical profile ReefBlk units function as a substrate for oyster spat attachment and allow growth of an intertidal oyster reef that expands linearly and vertically. This reef dampens and dissipates wave action thereby retarding erosion and undercutting of the marsh platform. ReefBlk also enhances species habitat diversity and provides oyster larvae for recruitment to adjacent oyster grounds, thus increasing an area's economic value as related to commercial and recreational fishing, oyster harvesting and ecotourism. ReefBlk technology is successfully in use along estuarine shorelines in Texas, Louisiana, Alabama and Florida. The use of cultch substrate provides immediate shoreline armoring and similarly induces oyster growth which serves to create long-term armoring through shoreline oyster shell accretion and deposition within the project area. This form of natural armoring occurs through out the Biloxi Marsh area. This project will stabilize up to 1450' of highly eroding shoreline by strategic alignment of ReefBlk units and the application of #57 concrete aggregate as cultch 4-8" thick to a distance between 50-100 from the shoreline. This project can be shovel ready shorely shortly after the funding award. Staging can be achieved by expanding current ReefBlk operations at Hopedale,La, and previous ReefBlk permitting and attendant land owner protocols in the area will facilitate and speed permit acquisition. The shoreline in the project area was cleaned under STR 3-17 for pooled oil, patties and oiled debri s in the middle and upper tidal zones. Comfort Island i	St Bernard	
	Lake Fortuna/Machais Living Shoreline Stabilization Project	Coastal Environments, Inc and partners propose to fabricate and install bio-induced oyster reefs to stabilize shoreline situated in Lakes Fortuna and Marchais and to help restore and sustain valuable and sensitive estuarine ecosystems. Shoreline stabilization will be accomplished through both the attenuation of wave energy utilizing ReefBlk vertical profile oyster reefs and shoreline armoring utilizing aggregate cultch. The vertical profile ReefBlk units function as a substrate for oyster spat attachment and allow growth of an intertidal oyster reef that expands linearly and vertically. This reef dampens and dissipates wave action thereby retarding erosion and undercut of the marsh platform. ReefBlk also enhances species habitat diversity and provides oyster larvae for recruitment to adjacent oyster grownds and leases, thus increasing an area's economic value as related to commercial and recreational fishing, oyster harvesting and ecotourism. ReefBlk technology is successfully in use along estuarine shorelines in Texas, Louisiana, Alabama and Florida. The use of cultch substrate provides immediate shoreline armoring and similarly induces oyster growth which serves to create long-term armoring through shoreline oyster shell accretion and deposition within the project area. This form of natural armoring occurs throughout the project area. This project will stabilize up to 2.81 miles of eroding shoreline by strategic alignment of ReefBlk units and the application of #57 concrete aggregate as cultch 4-8" thick to a distance between 50-100 from the shoreline. Cultch would used strategically to forestall erosion at the most critical points within the project footprint, estimated at 15-40% of the total project shoreline. Given appropriate bottom conditions, alignment of the ReefBlk units will create a lagoon-like habitat in particular locations. This project will work in concert with a currently funded ReefBlk project in Lake Marchais to prevent the eros ional loss of marsh islands that obstruct the northward encroach	St Bernard,St. Bernard	\$4,800,000
	Live Oak Bay Living Shoreline Stabilization and Oyster Enhancement Project	The project will stabilize a marsh/shell ridge that forms a protective reach for the northern Drum Bay shoreline and is under severe erosional threat of segmentation. It is an important geologic framework element for the conservation of the Conkey Cove remnant ridge complex. The complex is among the most important of the barrier island chain in St Bernard Parish. Contiguous light to moderate oiling stretched for over seven miles along the complex's shoreline. The project will stabilize approximately 1900' of shoreline by creating intertidal oyster reef habitat using ReefBlk units and the application of #57 concrete aggregate as cultch 4-8" thick to a distance between 50-150' from the shoreline. The ReefBlk units and cultch function as substrate for oyster spat attachment and allow growth of an intertidal reef. This project can be considered 75% shovel ready. Staging and logistics for the project can be implemented immediately upon grant and permit approval by expanding the current ReefBlk operation at Hopedale, Louisiana now servicing The Nature Conservancy project for Lake Eloi. A standard template for opster swill fabricate and install bio-induced oyster reefs to stabilize shorelines and help restore and sustain valuable and sensitive estuarine ecosystems in the Biloxi Marsh. This project will stabilize the shoreline by restoring intertidal oyster reef habitat using a cost-efficient and effective vertical breakwater technology called ReefBlk. The ReefBlk units function as a substrate for oyster spat attachment and allow growth of an intertidal oyster reef habitat using oyster neefs that expand both linearly and vertically to buffer wave action and read erosion control methods are currently inducing the growth of an intertidal oyster reef habitat using or octs-efficient and effective vertical breakwater technology called ReefBlk. The ReefBlk units function as a substrate for oyster spat attachment and allow growth of an intertidal oyster reef habitat using orot ets the estuarine marsh from erosion. These prove	St Bernard	\$800,000

Agency/Entity/ Person	Project Title	Project Description/ Summary	Project Location	Estimated/Proposed Project Cost
	Keelboat Island Living Shoreline Stabilization Project	ReefBlk living shoreline and erosion control methods are currently inducing the growth of bioengineered and self-sustainable living oyster reefs that expand both linearly and vertically to buffer wave action and retard erosion along estuarine shorelines in Texas, Louisiana, Alabama and Florida. High vertical profile oyster reefs also enhance species habitat diversity and provide oyster larvae for recruitment to adjacent pubic oyster grounds, thus increasing an area's economic value as related to commercial and recreational fishing, oyster harvesting and ecotourism. The proposed use of cultch to armor the shoreline through oyster shell accretion and deposition within the ReefBlk area will add to the proven benefits of ReefBlk. The project includes installation of approximately 750' of ReefBlk units and the application of #57 concrete aggregate as cultch 4-8" thick to a distance between 50-75 from the shoreline. The orientation will create a lagoon-like area of calmer water favorable for creation of marine nursery habitat. The project area has experienced shoreline erosion and was impacted significantly by oil from the BP spill. The area was included in an STR for cleanup of Keelboat Island that generated over 140,000 lbs. of oil and oiled debris. Keelboat is recognized as a historic rookery by the Louisiana Department of Wildlife and Fisheries. This project will be a part of the overall scope of education and research contemplated for the Oyster Research Center at Hopedale which is also listed under NOAA NRDA projects.	St. Bernard	\$700,000
	Gulf of Mexico Community-based Restoration Partnership	The Gulf of Mexico Community-based Restoration Partnership (GCRP) is a regional multi-year partnership that was established in 2001 between the NOAA Community-based Restoration Program (CRP), the EPA Gulf of Mexico Program Gulf Ecological Management Sites (GEMS) Program, and the Gulf of Mexico Foundation. The purpose of the partnership is to strengthen conservation efforts by supporting on-the-ground projects to restore coastal marine habitats, benefit living marine resources, and foster local stewardship of the sites. This successful collaboration will help to expand restoration of habitats that are critical to the sustainability ofnatural resources in the Gulf of Mexico, and to continue to expand public education and outreach efforts to broaden participation in restoration activities, further developing a conservation ethic at the community level. To date, the GCRP has funded 76 community-based restoration projects. These projects occurred in a number of habitat types. In total more than \$3 million has been funded by the Gulf of Mexico Foundation towards these restoration projects, of which an additional \$5.5 million has been funded by the Gulf of Mexico Foundation towards these restoration projects, of which an additional \$5.5 million has been leveraged in matching contributions from project partners. This match includes nearly 50,000 contributed volunteer hours. In total, more than 15,000 acres of coastal habitat have been restored as part of these partnership projects. A multi-agency steering committee works effectively to guide the partnership in soliciting and developing projects, reviewing and selecting projects including school children and other community volunteers, universities, nonprofit groups, business and industry, and coastal planning organizations, such as NEPs and NERRs. Collaboration between the partners, many of which have their own public outreach programs to link with the GCRP, will result in long-term stewardship of the restored resources and help generate a community conservation ethic.	Multiple	\$1,500,000
	Joyce Wildlife Management Area	Historical modification: The building of a railway and a parallel highway bisected wetlands eliminating the east to west flow of water through the Joyce Wildlife Management area and surrounding wetlands. Additionally, the dredging of a slough canal adjacent to the management area blocked input of freshwater from the upland watershed with the placement of the spoil on the south side. Explicit goals and objectives: Benefits and or goals include: reconnection of freshwater flow to the Joyce WMA and surrounding wetlands; remove nutrients from wastewater treatment plants upstream; and improve current delivery system to include water control structures for flood/drawdown plusing. Type of restriction impeding or preventing historical hydrological flows: Road Railroad Design strategy to address issue: Water control structures (i.e., gates and weirs) Top three ecological benefits: Improved habitat longevity and sustainability Adaptation or accommodation of sea level rise Improved ground water and surface water quality		\$250,000
	Lake Eloi and Lake Athanasio Living Shoreline Stabilization Project	Coastal Environments, Inc and partners propose to fabricate and install bio-induced oyster reefs to stabilize Lake Eloi shoreline and help restore and sustain valuable and sensitive estuarine ecosystems. Shoreline stabilization will be accomplished through both the attenuation of wave energy utilizing ReefBlk vertical profile oyster reefs and shoreline armoring utilizing aggregate cultch. The vertical profile ReefBlk units function as a substrate for oyster spat attachment and allow growth of an intertidal oyster reef that expands linearly and vertically. This reef dampens and dissipates wave action thereby retarding erosion and undercut of the marsh platform. ReefBlk also enhances species habitat diversity and provides oyster larvae for recruitment to adjacent oyster grounds, thus increasing an area's economic value as related to commercial and recreational fishing, oyster harvesting and ecotourism. ReefBlk tenhology is successfully in use along estuarine shorelines in Texas, Louisiana, Alabama and Florida. The use of cultch substrate provides immediate shoreline armoring and similarly induces oyster growth which serves to create long-term armoring through sub-tidal and shoreline oyster shell accretion and deposition within the project area. This form of natural armoring occurs throughout the Biloxi Marsh area. The project will stabilize approximately 3.43 miles of eroding shoreline by strategic alignment of ReefBlk units and the application of #57 concrete aggregate as cultch 4-8" thick to a distance between 50-100 from the shoreline. Given appropriate bottom conditions, alignment of the ReefBlk units will create a lagoon-like habitat in a portion of the project shoreline. Project implementation is recommended as a critical measure to preve nt the northern encroachment of open water conditions deep into the heart of the Biloxi Marsh should the project shoreline. Project has already been approved for the installation of ReefBlk. Staging and logistics can be implemented immediately upon grant receipt by expandi	St Bernard	\$5,250,000
	Louisiana Gulf Coast Oyster Shell Recycling	The objective of this project is to develop a cost effective program on the Louisiana Gulf Coast to recycle oyster shell from consumers (restaurants, shucking houses, oyster fisherman, individuals who purchase oysters by the sack, etc.) that can then be used to restore and enhance shellfish habitat destroyed or damaged as a result of the Deepwater BP Oil Spill. An effective program will require educating consumers on the importance of recycling and encouraging their participation in a program that recycles oyster shell for use in replenishing natural oyster beds and stabilizing shorelines. Suitable substrate is critical to developing a viable reef, and the substrate material (cultuch) preferred by oyster larvae is oyster shell. Since the early 1900 <sub>2</sub> s, agencies of the various Gulf states have been depositing cultch material, mainly native shell, on public oyster grounds than is returned for habitat development and enhancement, the Gulf of Mexico is experiencing a shell deficit. This project is designed to reduce that deficit by recycling shell that would otherwise end up in landfills. The additional recycled shell will then be available for current or sturre oyster reef and shoreline restoration projects. Developing a cost-effective program to recycle shell for use in reef-building will be crucial to coastal restoration projects in the Gulf of Mexico. Similar programs have already produced positive results in Chesapeake Bay as well as in coastal areas of North Carolina, South Carolina, New Hampshire, and Texas. The project proposed here will use information from those state programs to develop an effective program for recovering oyster shell produced by Louisiana Gulf Coast consumers.	Saint Tammany, Orleans, Saint Bernard, Palquemines, Jefferson, Saint Charles, Lafourche, Terrebonne, Assumption, Saint James, Saint Martin, Iberia, Saint Mary, Lafayette, Vermilion, Acadia, Jefferson Davis, Cameron, Calcasieu, Tangipahoa, Livingston, Baton Rouge, Saint John the Baptist, Ascension, Iberville, Pointe Coupee, Saint Landry, Evangeline, Allen, Beauregard	\$8,000,000

Agency/Entity/ Person	Project Title	Project Description/ Summary	Project Location	Estimated/Proposed Project Cost
	Keelboat Island Living Shoreliine Stabilization Project	Project Description: Coastal Environments, Inc and partners propose to fabricate and install bio-induced oyster reefs to stabilize eroding shoreline and help restore and sustain valuable and sensitive estuarine ecosystems on Keelboat Island in the Biloxi Marsh estuary. This project will stabilize up to 750° of shoreline by creating intertidal oyster reef habitat using a cost-efficient and effective vertical breakwater technology called ReefBlk and cultch application. The ReefBlk units function as a substrate for oyster spat attachment and allow growth of an intertidal oyster reef that provides both shoreline protection and habitat for estuarine organisms. As oyster growth progresses and the reef unit becomes more dense, the bioengineered structure dampens and dissipates wave energy and protects the estuarine marsh from erosion. The applied cultch provides additional shoreline armoring and habitat for spat attachment and oyster reef development. Keelboat Island received extensive oiling and was under STR cleanup until completion in April of 2011. Over 142,000 lbs. of oil and oiled debris was removed from the island. Keelboat is recognized as a historic rookery by the Louisiana Department of Wildlife and Fisheries. ReefBlk living shoreline and erosion control methods are currently inducing the growth of bioengineered and self-sustainable living oyster reefs that expand both linearly and vertically to buffer wave action and retard erosion along estuarine shorelines in Texas, Louisiana, Alabama and Florida. High vertical profile oyster reefs also enhance species habitat diversity and provide oyster for oposes to design, fabricate and install a patented artificial oyster reef system, ReefBlk and atter erosion altic action. The project includes real algoon-like condition to encourage marine nursery activity. The overall goals of the project include reef construction, shoreline stabilization and armoring, marsh regrowth and faunal utilization. The project includes installation of approximately 750° of ReefBlk project	St Bernard	\$300,000
	Clovelly Project	The total property available for the Clovelly Project (approximately 9,500 acres total) consists of approximately 5,000 acres of land for marsh restoration (brackish and saltwater) and an additional approximately 4,500 acres of land suitable for preservation. Within the 4,500 acres suitable for restoration there is a 500 acre parcel for which the detailed feasibility and design work has already been completed. The 500 acre parcel is "shovel-ready" and could potentially be developed sooner than the rest of the bank. It should also be noted that this restoration project would also include some element of hurricane protection and would be large enough for a bird sanctuary or other wildlife refuge. Finally, because of the project's scale, the cost on a per-acre basis would be significantly lower than it might be for smaller projects. In addition we would like to highlight: (1) Flexibility of project size: If an initial project of less than 9,500 acres is desired, the balance can be subject to a reasonable option for further development at a later date. Also, if the possibility of a project will have superior strength and longevity provided by two factors not readily available elsewhere: (a) mineral soil to elevate the sunken marsh and (b) salt-tolerant fresh water plants to provide additional organic material needed to overcome sea-level rise. (3) Enhanced sea life food web: The brackish marsh created by this project will provide the recognized superior detritus forming the base of the sea life food web for plankton, minnows, shrimp, crabs and oysters. The value of this detritus can be enhanced by optimizing the use of selected brackish marsh plants in the restoration process. The USGS, which has already successfully generated the salt tolerant fresh water plants currently in u se, has expressed interest in pursuing a detritus optimizing study for this and future brackish marsh projects.	Lafourche	\$230,000,000
	Drum Bay Island Living Shoreline Stabilization Project	N29.920408, -89.260139 N29.918289, -89.261200 Coastal Environments, Inc and partners propose to fabricate and install bio-induced oyster reefs to stabilize Drum Island shoreline and help restore and sustain valuable and sensitive estuarine ecosystems. Shoreline stabilization will be accomplished through both the attenuation of wave energy utilizing ReefBlk vertical profile oyster reefs and shoreline armoring utilizing aggregate cultch. The vertical profile ReefBlk units function as a substrate for oyster spat attachment and allow growth of an intertidal oyster reef that expands linearly and vertically. This reef dampens and dissipates wave action thereby retarding erosion and undercutting of the marsh platform. ReefBlk also enhances species habitat diversity and provides oyster larvae for recruitment to adjacent pubic oyster grounds, thus increasing an area's economic value as related to commercial and recreational fishing, oyster harvesting and ecotourism. ReefBlk technology is successfully in use along estuarine shorelines in Texas, Louisiana, Alabama and Florida. The use of cultch substrate provides immediate shoreline armoring through shoreline oyster shell accretion and deposition within the project area. This form of natural armoring occurs throughout the Biloxi Marsh area. This project will stabilize up to 1100' of highly eroding shoreline by strategic alignment of ReefBlk units and the application of #57 concrete aggregate as cultch 4-8" thick to a distance between 50-100' from the shoreline. Given appropriate bottom conditions, alignment of the ReefBlk units will create a lagoon-like habitat in a portion of the protected area to facilitate overall marine nursery activity. This project can be considered almost fully shovel ready. Staging and logistics for the project area and be implemented immediately upon grant approval by expanding the current ReefBlk operation at Hopedale, Louisiana now servicing The Nature Conservancy project for Lake Eloi. Permitting for the Drum Bay Island project also is facilit	St Bernard	\$750,000
	Codfish Point Living Shoreline Stabilization Project	Project Description: Coastal Environments, Inc and partners propose to fabricate and install bio-induced oyster reefs to stabilize shorelines and help restore and sustain valuable and sensitive estuarine ecosystems in the Bayou La Loutre headland in St. Bernard Parish. This project will stabilize up to 5700' of shoreline by restoring intertidal oyster reef habitat using a cost-efficient and effective vertical breakwater technology called ReefBlk. The ReefBlk units function as a substrate for oyster spat attachment and allow growth of an intertidal oyster reef that provides both shoreline protection and habitat for estuarine organisms. As oyster growth progresses and the reef unit becomes more dense, the bioengineered structure dampens and dissipates wave energy and protects the estuarine marsh from erosion. Oyster cultch will be spread within the project area to further retard erosion and enhance oyster and related estuarine habitat. ReefBlk is a proven living shoreline and erosion control method currently inducing the growth of bio-engineered and self-sustainable living oyster reefs that expand both linearly and vertically to buffer wave action and retard erosion along estuarine shorelines in Texas, Louisiana, Alabama and Florida. High vertical profile oyster reefs also enhance species habitat diversity and provide oyster larvae for recruitment to adjacent public oyster shell accretion and deposition within the ReefBlk area will add to the proven benefits of ReefBlk. The cultch application will consist of #57 concrete aggregate or limestone spread 4-8" thick to a distance between 50-100" from the shoreline within the project area. The project will provide effective long-term erosion reduction for a remnant headland that provides crucial natural services through main tenance of the hydrologic regime necessary to commercial and sports fisheries of the southern Biloxi Marsh and by serving as a significant natural storm surge barrier for fishing communities in eastern St. Bernard and Plaquemines Parishes. St. Bern	St Bernard	\$1,800,000

Agency/Entity/ Person	Project Title	Project Description/ Summary	Project Location	Estimated/Proposed Project Cost
	Early NRDA Restoration Louisiana Delta	Early MPGA Recommendations June 25, 2011 Coalition to Restore Coastal Louisaina Bervieromental Defense Fund Laie Fondation Nations Foundation National Acutulation Society National Wilding Federation The Nature Conservancy Planning for restoration in Louisaina was well-advanced prior to the PD Despwater Horzon OI Disili. We support efforts to use early NDA funding by dedressing damages caused by the sell. Detail building ediment diversions - We neverthese recognize that the projects listed below full in address to undaving, system (marging ediment diversion) - We neverthese recognize that the project suggest and sub-deta building years to constitution to our rout of the pushed ediment diversion protein a weakancing through the planning and compliance process such as White Dia Duke A section of the National Acutuation and a sub-deta building years to constitution on any case long-standing proposalis taken from existing program lists, the special communitors of NMR De National Acutuation and the process suggest that would sustain deteriorating interior frestwater coxystems, such as the Viole Cana Duken National Acutuation and other massing programs (blue case). National Acutuation and other massing programs (blue case) was and while a building colonia brief grants, such as the second acutuation and the second acutuation and the commercing Duke acutuation and other massing programs (blue case). National acutuation acutuat		
	Acquisition of at-risk landscape and developing independent science-based priority measures for America's Delta.	I'm a credentialed coastal ecologist, with ten years as a faculty member at LSU and 18 years as a coastal policy advisor to five Louisiana governors. My recommendation for allocating Louisiana's portion of the early installment of the CWA funding was described in some detail in an essay published here: http://lacoastpost.com/blog/?p=32499. What follows here is a concise summary. The Louisiana coastal restoration program has long suffered from many problems, not least the fact that elected officials suffer from appalling ignorance of and disregard for coastal science. For example, they deny anthropogenic climate change and accelerated sea level rise from global warming. They also lack the political courage to overrule local opposition to large river diversion projects (the only realistic long term solution to land loss) and they support environmentally damaging, expensive and unsustainable continuous massive earthen levees (such as Morganza-to-the-Gulf) as a primary means of protection against gulf storms. Given this reality I predict with great confidence that allowing Louisiana funds to be subdivided into separate specific projects (1) acquiring property rights for at-risk landscape; and (2) developing independent science-based priority measures. \$75 to 80 million should be used exclusively to purchase surface rights and/or easements to coastal property characterized by: (a) low population density; (b) subject to high subsidence rates and imminent inundation; and/or (c) particularly effective for storm energy absorption, such as privately owned coastal forests that could otherwise be logged. \$15-20 million should be used to commission an independent team of geophysical scientists, oceanographers, hydrologists, ecologists and social scientists to develop, within one yea r, a set of priority measures that could realistically sustain specific portions of America's Delta (all of SE Louisiana) into the future.	St. Mary, St. Martin, Lafayette, Terrebonne, Lafourche, Iberville, EBR, Ascension, St. Tammany, St. Charles, Jefferson, Livingston, St. Tammany, Tangipahoa, E. Feliciana, W. Baton Rouge, Orleans, St. Bernard, Plaquemines	\$100,000,000

Agency/Entity/ Person	Project Title	Project Description/ Summary	Project Location	Estimated/Proposed Project Cost
	Big Branch Marsh National Wildlife Refuge	Acquisition of 1,500 +/- acres, in multiple parcels, of coastal emergent habitat intermixed with open water/ marsh habitats. These parcels are inholdings within the existing federal ownership at Big Branch National Wildlife Refuge, which sits adjacent to Lake Pontchartain and Lake Borgne, in southeast Louisiana. The protection of this acreage would also provide an opportunity for important coastal restoration of this coastal wetland system.	St. Tammany	
	Jesuit Bend Coastal Wetland Site and Bank	Restoration Systems has proposed the Jesuit Bend Coastal Protection and Wetland Mitigation Bank in Plaquemines Parish, Louisiana, to the Corps of Engineers and other agencies as mitigation bank to compensate off the rebuilding of the New Orleans levees post-katrina. The project can easily be retasked as NRDA restoration project for the BP oil spill. The proposed Jesuit Bend Mitigation Bank (JBMB) encompasses approximately 338 63 acres of open water, wooded bern, emergent marsh, and cypress swamp. Nearly all of the JBMB site has mitigation potential in the form of re-establishment, rehabilitation, and preservation of freshwater marsh and cypress-tupelo gum swamp, including a fishery habitat and bayou. The entire site will be preserved and protected by a conservation servitude. Finally, there is the potential for the bank to increase in size to ±1000 acres if once adjacent land is can be acquired from current owners. An additionalOne 25 acre parcel is the process of being acquired. Site Location JBMB occurs in Plaquemines Parish (Figure 1). The site les approximately one-Aff mile west of the Missispip River at Jesuit Bend, site photographs as provided as Appendix 1a. Site coordinates are 29.74197° N latitude and -90.03363° W longitude in Township 15 South, Range 24 East, Sections 14,15,16, and 17. The site occurs in the East Central Louisiana Loasin (Figure 2). The approximately 338-acre site is bounded on the east by the Plaquemines Parish Flood Protection Levee (also known as the Plaquemines 2 non-federal levee-PL2, IPET 2009); south by another inundated site; west by pipeline canals and their associated low berms; and on the north by over 20 23 inundated parcels of land. JBMB may be accessed from the Plaquemines Levee by way of the Ollie Canal ins in endiately south of the south-adjoining parcel. The lands to the west are the large expanses of freshwater and transitional marsh of the Bartes and their associated low berms; and on the north by orse to restore and preserve the natural community functions of appro	Plaquemines	\$32,000,000
	8029 acres mitigation , marsh creation, coastal restoration	Cameron parish http://www.blacklakelandco.com fresh and brackish water impoundments coastal restoration mitigation credit potential marsh and open water prior owner BP - AMMACO permitted for 5000 acres terraces under marsh mangment plan approved by state and core permitted for marsh creation	Cameron	
	Sustaining Louisiana's Seafood industry and preserving ecosystem services through Oyster Culture Budget: \$15 million over 5 years	Louisiana Sea Grant and the Louisiana Department of Wildlife and Fisheries recently reestablished the State's oyster larvae and seed production facility to replenish the natural oyster populations damaged by storms and the BP spill and to launch off-bottom oyster farming in Louisiana. We would like to expand this effort to include a large number of coastal residents, interested in pursuing oyster farming both as environmentally and economically sustainable jobs as well as contributing significant numbers of oysters to restoration projects throughout the coastal waters of Louisiana. Our goal is to establish several land based oyster seed production facilities (nurseries) and several water based Enterprise Zones. Participating coastal residents will be provided training and start-up grants to produce oysters for the coastal restoration and for the food market. Participants will be paid to produce juvenile oysters (seed) for introduction onto public oyster grounds, private oyster leases and in areas closed to shellfish harvest, but where the oyster reef ecosystem services are needed. Within 5 years, 500 million juvenile oysters and related freshwater events. The enhancement of natural oyster reef structure and oyster abundance will provide for critical ecosystem services through improved water quality, increased biodiversity and creation of more diverse habitat. In addition to creating jobs for participants at nursery sites, the oysters. We will establish several water-based Enterprise Zones in coastal Louisiana for the off bottom farming of oysters; fisherman will be provided start-up grants to produce adult oysters for the food market. The Zones will support independently operated 5-acre oyster farms capable of generating additional income through bales of premium oysters. These resultant large single oysters command prices at the higher end of the current market thereby providing greater income for the oyster produces and also reducing pressure on natural oyster resources. Regionalization We strongly encourage	Jefferson,Plaquemines ,Terrebonne,St. Mary,Cameron	\$15,000,000
	Sustaining Alabama's Working Waterfront through Oyster Aquaculture	Auburn University has partnered with Mississippi-Alabama Sea Grant Consortium and Alabama Cooperative Extension to launch off-bottom oyster farming in Alabama. Here we propose to expand this effort to include a large number of coastal residents, pursuing oyster farming both as environmentally and economically sustainable jobs as well as contributing significant numbers of oysters to restoration projects throughout the coastal waters of Alabama. 1. Enhancement of public oyster reefs by seeding with juvenile oysters Provide 50 million juvenile oysters per year (set on varying sizes of cultch) for seeding onto public oyster beds to enhance the public fisheries within Alabama, raised by local oyster farmers and in partnership with Alma Bryant High School's aquaculture program. Within 5 years, 250 million juvenile oysters will be added to public oyster beds in the region. For context, public reefs have a density of 2-5 oysters per square meter or 8,000-20,000 oysters per acre. The intent of this project is to assist state resource agencies in implementing existing oyster management strategies where a percent of the oysters on public reefs are harvested and the remainder provide critical fisheries habitat. Assuming 20% survival to market size, this stock enhancement could yield over 6,000 daily limits of eight sacks (AL limits) per year (with 200 market size oysters per sack), providing much needed income to the region, while also providing environmental services. The enhancement of natural oyster reef structure and oyster reef restoration. The two parks will support 40 independently operated 5-acre oyster farms capable of generating at loss of the food market and juvenile oysters to supplement oryster reef restoration. These oysters command higher prices than those oyster trans capable of generation at least \$2.5 million per year (to asset through informed water quality) increased biodiversity and creation of market and juvenile oysters and also reducing pressure on natural oyster reesources. Initial research sugges		\$12,500,000

/Entity/	Project Title	Project Description/ Summary	Project Location	Estimated/Propose Project Cost
	USING DREDGED SEDIMENTS TO REMEDIATE OIL- CONTAMINATED COASTAL MARSHES	The BP Horizon oil spill resulted in millions of gallons of oil being discharged into the Gulf of Mexico. Despite the best efforts of many, oil remains in vast areas of Louisiana's wetlands. Removing oil from these fragile wetlands is a difficult - if not impossible - task. One viable alternative is to cover oil-contaminated wetlands and shallow sediments with clean dredged sediment. Sediment can be spraved across the wetland surface in thin layers with conventional dredging technology or pumped into the upper reaches of the marsh and used to restore any damage associated with ingress. Both are proven approaches for marsh restoration with numerous examples of success. Sequestered in the salt and brackish marshes will reduce, and possibly eliminate, impacts to inland fresh and intermediate marshes that are more difficult, if not impossible, to clean using other technologies. Additionally, wetlands along Louisiana's coast have been subsiding due to the lack of marsh accretion; thus, the addition of sediment has other potential advantages. Previous research has shown that coastal wetlands revegetate quickly (within a single growing season) when covered with dredged sediments of modest thicknesses. There is also well-established science demonstrating the effectiveness of covering contaminated sediments on the wetlands should be an effective remedial approach of using dredged sediments to nourish and raise wetlands is also well established. There are many successful examples of using dredged sediment to beneficially augment existing wetlands or establish viable wetlands in areas where the pre-existing bathymetry was too deep. There are, however, unique characteristics of the Louisiana Coast that will require further study. These include viable feedged sediment to avers (seg tai al and tenstoring natural benthic communities, the effect of dense vegetation on contaminant isolation affective remestion of using dredged sediment at mary sites, but this particular application requires some additional study. These include	Plaquemines	
	Use induced high vertical profile oyster reefs to stabilize critical areas of shoreline erosion, and to enhance habitat conditions with living shoreline geometries	The St. Bernard Parish Government has in place a cooperative project with The Nature Conservancy, an international non-profit conservation organization, to fabricate, deploy and monitor 2.15 miles of induced high vertical profile cyster reefs in the Oyster Zone of the Eastern St. Bernard Estuarine Eccesystem. The currently funded 2.15-mile portion of the project is part of a larger action for which a permit was acquired for construction of 4.54 miles of artificial reef along segments of shoreline in Lake Machais, Lake Nathanis, Lake Nathani	St Bernard	\$4,000,000
	Restore bird islands (rookeries) with combination of cultch spreading and induced high vertical profile oyster reefs.	A number of St. Bernard Parish's water bird nesting areas were oiled. Bird island can be restored using cultch spread and induced high vertical profile oyster reefs as described above. The Audubon Society has expressed an interest in undertaking restoration of bird islands in the area and being an active participant in the Hopedale Oyster Reef Restoration Center. It is proposed that this restoration be supported by BP funding with active participation of the Audubon Society.	St. Bernard	\$2,000,000
	Develop an oyster hatchery and off-bottom growout technology	Because of the low spat counts in the eastern St. Bernard estuarine area since the BP oil event a supply of disease resistant, fast growing live larvae is needed as an important component of oyster reef and fishing grounds restoration. Dr. John Supan of the L.S.U. Sea Grant program has developed and is operating an oyster hatchery at the Louisiana Department of Wildlife and Fisheries Facility located at Grand Isle, Louisiana. Part of Dr. Supan's program is to foster advanced technology, off-bottom grow out techniques and to help introduce these techniques to the oyster fishers. Dr. Supan has made a commitment to participate in the Hopedale Oyster Reef and Fishing Grounds restoration program. Funds are requested to move this essential component of restoration of the oyster grounds and industry.	St. Bernard Parish	\$1,000,000

Agency/Entity/ Person	Project Title	Project Description/ Summary	Project Location	Estimated/Proposed Project Cost
	Develop plan and design for Violet safe harbor	The Violet Canal is an important water gateway from the east bank of the Mississippi River to Lake Borgne via Bayou Dupre. It has been proposed by the U.S. Army Corps of Engineers as a route for a diversion channel to deliver water from the Mississippi into the MRGO channel and Lake Borgne. Near its northern Bayou Dupre end it crosses through floodgates in the flood protection levees and thence crosses the MRGO channel before entering Lake Borgne. Historically it has been a harbor for fishing boats. During Hurricane Katrina a large part of the St. Bernard fishing fleet took refuge in the canal and survived the storm. This is currently the only "safe harbor" in the eastern end of the parish. Until recently there was a shrimp cannery along the canal, but it was closed after Hurricane Katrina. The function of this important canal and the land adjacent to it is in serious need for re-evaluation. Because of the importance of this canal to the fishing industry of St. Bernard it is recommended that funds be provided to conduct a comprehensive economic and land use evaluation and to develop a plan.	St. Bernard Parish	\$400,000
	Lake Ponchartrain Shoreline Protection	This is a Shoreline Protection Project that will consist of segmented breakwaters constructed of large stone. These breakwaters will be constructed 200' to 500' off shore with 50' wide openings (Fish Dips). Erosion is currently claiming from 8' to 14' of shoreline annually. The purpose of this project is to arrest this erosion. The projected cost of this project has more than doubled due to the finding of many subsurface stumps and logs that must be removed from the site - also the occurrences of Hurricanes Katrina, Gustav and the BP Oil Spill have escalated material costs far beyond our original estimates.	Tangipahoa	\$14,400,000
	Integrated Approach to Wetland Damage Assessment, Vegetation Monitoring, and Restoration Tracking in the Gulf of Mexico	Problem Statement: Tidal wetlands bordering the Gulf of Mexico, including Federal wetlands in National Wildlife Refuge (NWR) areas, are at risk of being impacted by the oil that continues to wash ashore. A comprehensive and accurate determination of the impact over vast remote areas is not feasible with traditional survey methods. In order to identify and implement the most cost-effective solutions necessary for remediation/restoration; a unified, systematic approach using airborne remote sensing coupled with land-based restoration technologies can be implemented to 1) efficiently identify the extent of impacted wetlands, 2) effectively guide the remediation/restoration process from planning to completion, and 3) provide a calibrated measurement of the effectiveness of the remediation/restoration efforts over the long-term. Proposed Solution: SpecTIR proposes to provide comprehensive monitoring and restoration services along the Gulf coast using a proven combination of commercially available aerial remote sensing applications and innovative assessment and monitoring techniques that will promote program efficiency and cost-effectiveness. The team will use a scalable, phased approach that will identify impacted wetlands and allow for the prioritization, planning, and performance of restoration efforts. Additionally, the proposed methodology will provide a consistent and scientific means for accurate and quantitative post-restoration monitoring. The first phase of the proposed approach is to provide a baseline for restoration by collecting airborne data, groundtruthing verification and validation of the wetlands, assessment of the hyperspectral data already collected prior to impact from oil. Guided by initial analysis of the airborne data, groundtruthing verification and validation of the wetlands will then be performed. SpecTIR will provide the existing 2000 sq km of pre-oil, baseline hyperspectral data collected from Gulf coast NWR areas prior to the oil entering the wetlands. The use of hyperspectral wille Spe		\$3,000,000
	Gulf Saver Solutions® wetlands restoration initiative	Example: Restoration of 500 acres of oil soiled wetlands working with WLF at Pass Loutre wildlife management area, Venice, LA Many other sites/projects are scoped as well that would benefit from Gulf Saver bags. www.gulfsaversolutions.com Gulf Saver Bags is a package of native marsh grasses with its own supply of natural nutrients and billions of oil eating micro-organisms to protect, feed and support marsh grasses plugged into the Bag, to take root, survive and flourish. Gulf Saver Bags also support an accreting environment by slowing down the water, which allows sediment to drop, and adding nutrient-rich biomass to the soil. Gulf Saver Bags provide for greater stabilization, higher survivability and integration of diverse species back into challenging wetland sites, and in particular in areas where dredging has been done and material for berms and terracing have been deposited. Gulf Saver Bags offer an innovative technology and application designed to increase project success of habitat and wetland restoration. Gulf Saver Bags are assembled and deployed by volunteers coordinated by well established organizations like Common Ground Relief, Inc. A Solution for Habitat and Wetland Restoration Gulf Savers wetlands initiatives and programs also provide opportunities for collaborations with environmental scientists, and agencies, community based volunteer organizations and school groups providing wetlands education and awareness. Regulatory Acceptance and Endorsed by: Louisiana Department Wildlife and Fisheries National Oceanic & Atmospheric Administration U.S Fish and Wildlife Service LSU Dept of Oceanography & Coastal Science US Army Corps of Engineers Restore Americas Estuaries Common Ground Relief Inc. Coaliton to Restore Coastal Louisianna Global Green New Orleans For the Bayou Bayou Rebirth For more information: www.gulfsaversolutions.com	Plaquemines	\$1,000,000
	Marine Finfish Hatchery for Stock Enhancement of Imporant Recreational Species Affected by the Oil Spill	Provide funds to construct and operate a Marine Finfish Hatchery for the culture and release of important marine finfish species such as spotted seatrout, red drum, flounder and blue fin tuna. The uncertainty about the effects of the oil spill on the impact of the eggs and lavae of the 2010 spawn in the Gulf neccesiate the need for stock enhancement of these important recreational fish species.		\$50,000,000
	Response and recovery of the periphyton in the near-shore habitats of the Gulf of Mexico	Periphyton play an important ecological role on seagrass leaves: 1) as primary producers in a seagrass system; 2) as sources of food for consumers; 3) as a source of sediments (calcareous algae); 4) as an indicator of environmental indicator of water quality; and 5) as a `UV-B filter for the seagrass leaves. This research will focus on the response of periphyton on seagrass leaves in by looking at physiological characteristics (short-term response) of the algal community and taxonomic shifts or losses in the community (long-term) in areas that have been impacted versus unimpacted areas throughout the Gulf of Mexico. Several stressors on seagrass communities have lead to their worldwide decline, including an increase in nutrients, higher salinity, and increased wave energy. A new threat came from the weathered oil and chemical dispersants from the Deepwater Horizon oil spill thatcould be impacting seagrass in coastal areas. Although entire seagrass beds may have been completely lost or their density may have been reduced, it is also important to understand that periphyton associated with the seagrass is a vital component of the seagrass ecosystem. The periphyton may buffer the seagrass from some of the moderate effects on the seagrass community. The various single-celled organisms that are part of the periphyton may also serve as sentry organisms; their physiological response to stress can signal an early warning of more substantial impacts to the ecosystem or that recovery is underway. Standardized protocols for sampling seagrass leaves will be used (such as certain distance for the growing tip) for sample collection. The number of replicates and the number of locations will be determined in coordination with work being performed by other researchers. A database will be created that identifies the organisms (images of species), physiological status, and community structure indices at key locations. This information will be collected across seasons to understand natural variability, and through time, to determin		\$850,000

gency/Entity/ erson	Project Title	Project Description/ Summary	Project Location	Estimated/Propose Project Cost
	Testing and Assessment of Archaeological Sites Impacted by the Deepwater BP Oil Spill	More than a year after the Deepwater BP Oil Spill, the immediate and long-term impacts on archaeological sites in the coastal zone remain unknown. Archaeological sites are unique and endangered sources of information on several thousands of years of human-environmental interactions along the Gulf Coast. Monitoring and remediation have documented the presence of oil at many sites, but there has been no systematic attempt to assess the effects on archaeological resources or conservation. Restoration of coastal landscapes and ecosystems will further impact archaeological sites, which are intrinsic cultural components of the natural environment. Testing and assessment of previously recorded sites in Terrebonne, Lafourche, Jefferson, Plaquemines, and St. Bernard parishes will address the impacts on archaeological resources in terms of archaeometric techniques such as neutron activation analysis, absorbed residue analysis, and accelerator mass spectrometry, taphonomic and site formation processes, and archaeological conservation. Sites to be assessed will be selected from those impacted by the Deepwater BP Oil Spill and recorded as potentially eligible for listing on the National Register of Historic Places. Field methods will consist of systematic surface collection, mechanized and hand-operated coring and augering, and excavation of 1-by-1-meter test units to record stratigraphic profiles and obtain archaeological samples. The goals of restoration will be served through damage assessment and recommendations of best methodologies for remediation and conservation.	Jefferson,Plaquemines ,St. Bernard,Lafourche,Ter rebonne	\$180,000
	Marshland Purification Project	By using shallow water boats equiped with sprayers and tanks, apply EPA approved bioremediation agents, BAAD Bugs (generic is Biorem 2000) and Oil Digester if need be into any oil soiled marsh land areas without disrupting the natural habitat in any way. Test for hydrocarbon presence in a week and reapply if necessary. The project may be implemented under our guidance, using employees from the State, Federal or Local government, displaced BP workers or displaced fishermen. The bioremediation agent is the only agent that is from all naturally occuring microbes from the ocean, is completely safe for animals and humans and remediates on impact. Estimated cost is 5000 dollars per acre plus testing, including labor and boat usage.	St Bernard	
	Submersible concrete barge surge breaker project along East Biloxi Marshes Shoreline Barrier Zone, Pilot	One solution to the construction of artificial barrier islands and breakwaters in high wave energy areas is the use of submersible concrete barge technology. The St. Bernard Parish Government, in a resolution of May 18, 2010, proposing construction of the East Biloxi Marshes Shoreline Barrier Zone in the BP oil impacted area supports the use of submersible concrete barge surge breakers as a major component of the barrier. While the merits of this approach are recognized, it is yet to be tested. Because of the urgency for finding a practical, cost effective solution to construction of barriers this pilot project is proposed. A local manufacturer has custom-designed and built submersible concete barges as platforms for oil and gas field production facilities for decades. The barges are built of reinforced concrete on a land-based drydock and floated to the operation site where they are submerged and rest on the bottom of the gulf, coastal bays or lakes. A crushed rock bed is usually placed on the water bottom at the deployment site. It is not uncommon, after decades of service, to re-float a barge, update the production equipment and use the barge at a new location. Some of the barges have been in operation for more than 40 years and the barges have survived surge and waves from the most severe storms. Large barges are 200 x 70 x 14 feet and can be floated in 6 feet of water. A vertical extension can be added above the barge to increase its effective height for blocking surge and waves. For applications in the construction of the East Biloxi Marshes Shoreline Barrier smaller 80 x 24 x 15 feet barges equipped with an additional 3 foot high breakwall and a draft of 5.5 feet may be used. Advantages of the barges are that they can be moved to deployment areas through inland navigation channels by tug boats. They can usually be placed without dredging an access channel. They do not sink into the substrate. They are supportive of oyster growth and other marine encrusting organisms. If conditions change the barges can b	St. Bernard Parish	\$4,500,000
	Develop a finfish hatchery and submersible concrete barge fingerling growout tanks.	Proven aquaculture technology exists for hatchery produced and controlled growout of key coastal species of finfish, specifically speckled trout and red fish. The neighboring state of Texas has a program for controlled growout and release of these species. Red fish and hybrid striped bass have been successfully grown in coastal waters of Louisiana and marketed to restaurants in the state as a private enterprise. Submerged concrete barges can be used as finfish growout tanks. Funds are requested to develop these facilities.	St. Bernard Parish	\$2,000,000
	Operating costs for Hopedale Oyster Reef and Fishing Grounds Restoration Center	During the BP Oil event it was found to be necessary to establish a temporary center for the Unified Command at Hopedale, Louisiana to coordinate and implement emergency measures. Hopedale is literally at the end of the road and the jumping off area for the vast eastern St. Bernard Estuarine area. At the peak of the response 2500 people were working at the center. It was a small city with hundreds of boats and vehicles. At the end of the crisis, the center was de-mobilized. As we move into the evaluation and restoration phase of the oil event as well as into other environmental restoration projects in the area such as the Mississippi River Gulf Outlet (MRGO) ecosystem restoration program, it has become apparent that a smaller command and marshalling center is needed at Hopedale. Use of the command center building constructed during the oil spill is being made available as an oyster and fishing grounds restoration center by the owners. It will serve as a staging area for NRDA evaluation, restoration, and remediation and ongoing environmental research and restoration of oyster reefs and fishing grounds. In addition to the St. Bernard Parish coastal restoration program, a number of non-government conservation organizations, including The Nature Conservancy and the Audubon Society, have expressed interest in utilizing the facility for research, sponsored restoration projects educational program and field trips. It is anticipated that universities and colleges in Southeastern Louisiana will utilize the facility, as well as state agencies such as the Louisiana Department of Wildlife and Fisheries. The facility will become a tangible focal point for coastal restoration. No such facility presently exists in the tidal area of the coastal zone east of the Mississippi river. The large fully functional building is being provided without rental charges. However, operating expenses are needed for utilities, janitorial and routine maintenance, security, etc. are n eeded.	St. Bernard	\$200,000
	Culch spreading to stabilize denuded muddy shoreline and near-shore areas and enhance oyster production.	The spreading of cultch on existing bottom reefs and oyster bottoms is an established technique for enhancing oyster productivity. The cultch is usually brought to the deployment area on oyster luggers or barges and washed over the side with a high pressure hose. Clean oyster shells are the preferred material, but crushed and size-graded concrete and other artificial cultch materials may also be used. Because oyster shells are scarce, St. Bernard oyster fishermen have recently begun to use crushed concrete as a substitute material. Large quantities of concrete are available in the St. Bernard area from slabs of homes destroyed by hurricane Katrina. Gravel-sized particles of crushed concrete have proven to be an acceptable substitute for the attachment of oyster larvae. St. Bernard oyster fishermen are a very skilled manpower source for applying cultch at designated sites throughout the shallow water areas of eastern St. Bernard because this is a commonly used method for enhancing oyster production on their privately owned leases.	St Bernard	\$4,000,000
	Maurepas Swamp/ Joyce WMA - Lake Maurepas Land Protection Effort	16,000 +/- acres of critically important Louisiana coastal wetlands within the Lake Maurepas/ Pontchartrain Basin. The three targeted tracts are a link into the green infrastructure network already in place across this landscape/ basin. The protection of this acreage will not only provide multiple public benefits, but it will complement at least two multi-million dollar restoration projects to restore hydrology, being led by the U. S. Army Corps of Engineers, and the Louisiana Office of Coastal Protection & Restoration within the Maurepas Swamp.	Livingston	
	Clovelly		Lafourche	\$-
	Restoring Small Islands in Barataria Bay: Providing Habitat for Nesting Birds	Bay Ronquille area	Plaquemines	\$2,647,540
	Black Lake Marsh Creation		Calcasieu	\$-
	Timbalier Bay Abandoned Canal Hurricane Protection	USA	Lafourche, Terrebonne	\$-

Agency/Entity/ Person	Project Title	Project Description/ Summary	Project Location	Estimated/Proposed Project Cost
	Caminada Pass Bridge Fishing Pier Restoration		Jefferson	\$
	Terrebonne   Lafourche Barrier Islands Segmented Breakwaters Concept		Lafourche, Terrebonne	\$240,000,000
	restoration gulf coast		Jefferson, Orleans, Plaquemines, St. Bernard, St. John the Baptist, St. Tammany, Tangipahoa	\$-
	Fourchon Breakwaters Shoreline Protection	Fourchon-Gulf of Mexico	Lafourche	\$-
	Gulf Saver™ Solutions	Venice, LA	Plaquemines	\$-
	LL&E South Lafourche Marsh Restoration and Levee Protection	Galliano	Lafourche	\$-
	Bayou Pattasat Corridor Improvements	Slidell, LA	St. Tammany	\$17,000,000
	EKOgrown™ Native Trees for Barrier Islands Restoration			\$10,000-20,000/acre
	Fritchie Marsh Terracing and Marsh Creation	Slidell, LA	St. Tammany	\$26,000,000
	Twin Pipeline Canal Ridge Restoration and Fringe Marsh Creation	Midpoint near pipeline canal intersection with Bayou Pointe Au Chien, South of Pointe Au Chien, LA	Lafourche, Terrebonne	\$-
	Bayou Bonfouca Marsh Creation	Slidell, LA	St. Tammany	\$22,000,000
	Northshore Marsh Creation	Lacombe, LA	St. Tammany	\$16,000,000
	Unknown Pass to Rigolets	Orleans Land Bridge	St. Tammany	\$12,000,000- 24,000,000
	Northshore Marsh Shoreline Repair Marsh Creation	Slidell	St. Tammany	\$2,200,000
	Amite River Diversion	Head of Island, LA	Livingston	\$-
	Convent Diversion	Convent, LA	St. James	\$-
	Mississippi River Diversion (Hope Canal Area)	Reserve, LA	St. James, St. John the Baptist	\$-
	Restoring Finfish of Importance to Louisiana Waters via Private Industry			\$-
	PPL20 - Lake Lery March Restoration	Caernarvon, St. Bernard Parish, LA	St. Bernard	\$2000000-25000000
	Bayou Chevreuil LA NRDA Response Site	The Site is located within Sections 9, 10, 15, 16, 21, 22, 23, 25, 26, 27, 28, 33, 34, 35, and 36, Township 13 South, Range 17 East in St. James and Lafourche Parishes, Louisiana	Lafourche, St. James	\$-
	Lake Maurepas Land Protection Effort	Lake Maurepas - Livingston/ Tangipahoa Parishes	Livingston, Tangipahoa	\$-

Agency/Entity/ Person	Project Title	Project Description/ Summary	Project Location	Estimated/Propose Project Cost
	Atchafalaya Basin Protection Effort	Atchafalaya Basin	Iberville, Pointe Coupee, St. Martin	\$-
	ASEG	Gulf Coastline		\$-
	Grand Isle and Vicinity Barrier Islands Protection and Enhancement	SE Louisiana	Jefferson, Lafourche	\$-
	Lake Pontchartrain Shoreline Restoration		Jefferson, Orleans, St. Tammany, Tangipahoa	\$1,000,000
	Bay Jimmy Marsh Restoration	Northern Barataria Bay; Bay Jimmy and surrounding marshes	Plaquemines	\$-
	BioWorld Louisiana Gulf Coast Bioremediation	Coastwide	Cameron, Iberia, Jefferson, Lafourche, Plaquemines, St. Bernard, St. Mary, Terrebonne, Vermillion	\$2K-6K per ac
	oyster rejuvenation		St. Bernard	\$-
	Parish Shoreline Stabilization	East and west bank	Plaquemines	\$58,000,000
	Commercial based restoration of finfish of importance to coastal Louisiana	Entire coast	Coastline	\$3,000,000
	Calcasieu Pine Savanna	Lake Charles, LA region		\$6,800,000
	United Houma Nation Culture Center	Houma, LA	Terrebonne	4.5M to 7MAdmi
	Chef Menteur Restoration	East Orleans Land Bridge	Orleans	\$-
	UAV Detection of Residual Oil in Coastal Marshes	Multiple		\$-
	Mississippi River Long Distance Sediment Pipeline/Marsh Creation - NRDA Increment	Eastern portion of lower Barataria Basin	Jefferson, Lafourche, Plaquemines	\$-
	Lake Hermitage Marsh Creation - EML NRDA Increments	Additional fill areas north of BA-42	Plaquemines	\$-
	North Turner's Bay Mitigation Area	North end of Calcasieu Lake	Cameron	\$-
	Replenish and Protect Living Coastal and Marine Resources—Birds		Coastwide	\$-
	Protection of Natural Resources in the Louisiana Coastal Zone: Risk Assessment of Oil & Gas Wells in Barataria Basin	Barataria Basin, Barataria Bay	Ascension, Assumption, Jefferson, Lafourche, Orleans, Plaquemines, St. Charles, St. James, St. John the Baptist	\$910,000
	Synthesis of environmental data in Barataria Basin to assess restoration outcomes	Barataria Basin, Louisiana	Jefferson, Lafourche, Plaquemines, St. Charles, St. John the Baptist	\$714,000

Agency/Entity/ Person	Project Title	Project Description/ Summary	Project Location	Estimated/Proposed Project Cost
	Adaptive Management with the Native Southern Ribbed-Mussel for a Sustainable Coast	Rockerfeller Wildlife Refuge	Cameron	\$-
	Informing Barrier Island and Dune Habitat Restoration by Quantifying Dune Vegetation and Elevation Linkages and Evolution	Barataria barrier islands	Jefferson	\$1,716,000
	Plant marsh grass and trees in Louisiana's coastal zone using volunteers	Coastal Louisiana including Northshore of lake Pontchartrain in marsh creation areas.	Cameron, Orleans, St. Tammany, Tangipahoa, Vermillion	\$1,050,000
	Vermilion Parish Working Lands, Water and Wildlife Partnership		Vermillion	\$8,700,000
	The WHARF Project	East of Bayou Segnette and north of Jean Lafitte State Park - the old Westwego Airport	Jefferson	\$28,000,000
	Lake Fields and Lake Long Water Qualtiy Restoration Plan	Lake Fields and Lake Long, located east of Bayou Lafourche, south of US Hwy 90, and north of the Gulf Intracoastal Waterway.	Lafourche	\$700,000
	Implementation of Nutrient Management Conservation Practices and Innovative Nutrient Reduction Measures on Working Ag Lands in the Ouachita River Basin to Reduce Nutrient Loading to the Gulf of Mexico	Mid to Upper Louisiana Ouachita River Basin	Claiborne, Lincoln, Ouachita, Richland, Tensas	\$3,000,000
	Promote public access and recreational use through hydrologic restoration of Bayou Sauvage channel, Bayou Sauvage NWR	Channel of Bayou Sauvage, Bayou Sauvage NWR, Orleans Parish, LA	Orleans	\$1,800,000
	Recreational Use Improvements at Barataria Preserve	Jean Lafitte National Historical Park and Preserve - Barataria Unit	Jefferson	\$9,350,000
	Coastal Vegetation Types in Louisiana in 2018	Coastal Louisiana	Acadia, Allen, Ascension, Assumption, Cameron, Iberia, Iberville, Jefferson, Lafayette, Lafourche, Livingston, Orleans, Plaquemines, St. Bernard, St. Charles, St. James, St. John the Baptist, St. Landry, St. Martin, St. Mary, St. Tammany, Tangipahoa, Terrebonne, Vermillion, Coastwide	\$400,000

Agency/Entity/ Person	Project Title	Project Description/ Summary	Project Location	Estimated/Proposed Project Cost
	Informing sea turtle restoration and management by creating a baseline health index based on skin microbiomes	Louisiana beaches	Coastwide	\$500,000
	Pontchartrain Beach Restoration Plan	south shore of Lake Pontchartrain within New Orleans	Orleans	\$2,782,500
	Assessment of impact and development of advanced monitoring techniques for Chandeleur Islands seagrasses	The Chandeleur Islands	St. Bernard	\$850,000
	Identifying and prioritizing locations for submerged aquatic vegetation (SAV) restoration/SAV monitoring, prediction and site prioritization	coastal Louisiana across the salinity gradient	Coastwide	\$-
	Oyster recruitment and connectivity tool	coastal Louisiana	Coastwide	\$-
	Biloxi Marsh Oyster Reef (LA CMP 001.OR.01a)	eastern side of Indian Mound Bay, west side of Chandeleur Sound	St. Bernard	\$204,300,000
	New Orleans East Landbridge Restoration - Increment 1	between Lake Borgne/Mississippi Sound and Lake Pontchartrain	Orleans, St. Tammany	\$396,000,000
	Bayou Terre aux Boeufs Ridge Restoration (CMP 2017 001.RC.100)	Along Bayou Terre aux Boeufs, between Lake Lery and Black Bay	St. Bernard	\$15,100,000
	Bayou la Loutre Ridge Restoration (LA CMP 001.RC.01)	south of Lake Borgne (near Yscloskey) east to near Eloi Bay	St. Bernard	\$20,100,000
	Expand and Improve Marine Mammal Stranding Response and Monitoring Capabilities in Louisiana	Louisiana bays, sounds, estuaries, coastal, and offshore waters	Coastwide	\$-
	Development of oyster- focused, ecological- support tools for determining restoration potential, benefits, or impacts for Louisiana estuaries	Sabine, Calcasieu, and Sister Lakes, and Barataria Bay	Calcasieu, Cameron, Lafourche, Plaquemines, St. Mary, Terrebonne	\$4,300,000
	Bottlenose Dolphin Photo-Identification Studies to Monitor Restoration Effectiveness in Louisiana	Louisiana bays, sounds, estuaries, and coastal waters	Coastwide	\$-

Agency/Entity/ Person	Project Title	Project Description/ Summary	Project Location	Estimated/Proposed Project Cost
	Address gaps and enhance capacity in the current capabilities of the marine mammal stranding network in Louisiana to improve timeliness of response and diagnosis of illness and cause of death	Entire coastline of Louisiana	Calcasieu, Cameron, Iberia, Jefferson, Lafourche, Orleans, Plaquemines, St. Bernard, St. John the Baptist, St. Martin, St. Mary, St. Tammany, Tangipahoa, Terrebonne, Vermillion, Coastwide	\$-
	Improve the ability of Stranding Network partners to detect and rescue free-swimming marine mammals that are entangled, entrapped or out-of-habitat	Entire coastline of Louisiana	Calcasieu, Cameron, Iberia, Jefferson, Lafourche, Orleans, Plaquemines, St. Bernard, St. John the Baptist, St. Martin, St. Mary, St. Tammany, Terrebonne, Vermillion	\$-
	Monitoring the Response of Shorebirds and their Prey to Louisiana Barrier Island Restoration to Inform a Decision Analytical Framework to Guide Restoration	Coastal Louisiana	Cameron, Iberia, Lafourche, Plaquemines, St. Bernard, St. Mary, Terrebonne, Vermillion	\$2,000,000
	Marine Mammal Conservation Aerial Outreach Banners	Coastal Louisiana	Coastwide	\$20,000
	Marine Mammal Conservation Print Ads in Tourism & Trade Magazines	Louisiana	Coastwide	\$100,000
	Printing and Distribution of Marine Mammal Conservation Outreach Materials & Signs	Coastal Louisiana	Coastwide	\$200,000
	Reduce Bycatch of Dolphins in Shrimp Trawls through Characterization of Risk Factors	Louisiana state waters	Coastwide	\$550,000
	Improve Bycatch Reduction by Enhancing and Expanding the Gulf of Mexico Shrimp Trawl Fishery Observer Program	Louisiana state waters	Coastwide	\$14,100,000
	Protect Wild Dolphin Billboards	Coastal Louisiana	Coastwide	\$150,000
	Chandeleur Islands Maintenance and Re- Vegetation	St. Bernard, Louisiana	St. Bernard	\$3,500,000
	Systematic Observer Coverage of the Menhaden Fishery to Improve Bycatch Reduction Efforts	Louisiana state waters	Coastwide	\$2,500,000

Agency/Entity/ Person	Project Title	Project Description/ Summary	Project Location	Estimated/Proposec Project Cost
	Reduce Dolphin Bycatch in Gillnets through Enhanced Observer Program and Behavioral Observations	ouisiana state waters	Coastwide	\$2,500,001
	Evaluate and Implement Trap Pot Gear Modifications to Reduce Dolphin Bycatch	ouisiana state waters	Coastwide	\$2,500,002
	Reduce Harm to Dolphins by Determining Scope of Hook and Line Fishing Gear Interactions and Fishermen Attitudes	ouisiana state waters	Coastwide	\$2,500,003
	Reducing Bycatch of Bottlenose Dolphins in Louisiana Commercial and Recreational Fisheries	ouisiana state waters	Coastwide	\$2,500,004
	Reducing Bycatch of Bottlenose Dolphins in Louisiana Commercial and Recreational Fisheries	ouisiana state waters	Coastwide	\$2,500,005
	Increase capacity and infrastructure to improve marine mammal response, rehabilitation, research capabilities, and public awareness along the Louisiana Gulf Coast	ouisiana state waters	Coastwide	\$2,500,006
	Increase capacity and infrastructure to improve sea turtle response, rehabilitation, research capabilities, and public awareness along the Louisiana Gulf Coast	ouisiana state waters	Coastwide	\$2,500,007
	Adaptive management and decision support tools for oyster reefs and submerged aquatic vegetation in the Gulf of Mexico	ouisiana state waters	Coastwide	\$2,500,008
	Bottlenose Dolphin Health Assessments to Monitor Restoration Effectiveness in Louisiana	ouisiana state waters	Coastwide	\$2,500,009
	A Marsh Bird Monitoring and Assessment Program for Louisiana	Coastal Louisiana	Coastwide	\$-

itity/	Project Title	Project Description/ Summary	Project Location	Estimated/Propose Project Cost
	Marine Mammal Conservation Medicine and Health Assessment Program	Coastal Louisiana	Calcasieu, Cameron, Iberia, Jackson, Lafourche, Orleans, Plaquemines, St. Bernard, St. John the Baptist, St. Martin, St. Mary, St. Tammany, Tangipahoa, Terrebonne, Vermillion	\$-
	Marine Mammal Disaster Response Program for Louisiana	Coastal Louisiana	Calcasieu, Cameron, Iberia, Jefferson, Lafourche, Orleans, Plaquemines, St. Bernard, St. John the Baptist, St. Martin, St. Mary, St. Tammany, Tangipahoa, Terrebonne, Vermillion	\$-
	Sea Turtle InWater Monitoring and development of Gulf Wide Survey	Louisiana	Coastwide	\$2,312,382
	Bottlenose dolphin health assessment program	Louisiana	Calcasieu, Cameron, Iberia, Jefferson, Lafourche, Orleans, Plaquemines, St. Bernard, St. John the Baptist, St. Martin, St. Mary, St. Tammany, Tangipahoa, Terrebonne, Vermillion	\$-
	New Harbor Island Restoration	New Harbor Island (Breton National Wildlife Refuge)	St. Bernard	\$28
	Targeted Enhancement of the Chandeleur Island Chain: An ecosystem approach	Chandeleur Island Chain - Breton National Wildlife Refuge	St. Bernard	\$32
	Improving Decision Support Tools for Restoration Planning in the Chandeleur Islands Ecosystem	Chandeleur Islands	St. Bernard	\$800,000
	South Louisiana Wetlands Discovery Center	112 Library Drive, Houma, LA 70360	Terrebonne	\$8,200,000
	Woodlands Trail Interpretive Center - Belle Chasse, Louisiana	Woodlands Trail, Belle Chasse, Louisiana	Plaquemines	\$6,377,110
	Recreational Riverfront Greenway Plaquemines Parish	Woodlands Trail	Iberville, Plaquemines	\$6,291,715
	Bayou Terre aux Boeufs Ridge Restoration and Armoring	Delacroix, Louisiana	St. Bernard	\$32,500,000
	Bayou La Loutre Ridge Restoration	Hopedale, Louisiana	St. Bernard	\$16,500,000

Agency/Entity/ Person	Project Title	Project Description/ Summary	Project Location	Estimated/Proposed Project Cost
	Lake Lery Marsh Creation	Delacroix, LA	St. Bernard	\$21,000,000
	Louisiana Oyster Cultch (Phase 2)	Hopedale, Louisiana	St. Bernard	\$4,078,400
	ACQUISITION AND RESTORATION OF FORESTED WETLANDS IN THE BARATARIA BASIN PLAQUEMINES PARISH	Woodlands Trail	Plaquemines	\$5,871,000
	Enhancing capacity for marine mammal stranding response in Louisiana	State of Louisiana	Cameron, Iberia, Jefferson, Lafourche, Plaquemines, St. Bernard, St. Mary, Terrebonne, Vermillion	\$2,240,400
	Lower Atchafalaya River outlet canal will generate a new lobe in the Atchafalaya Basin	Below Morgan City installed at Cutoff Island location	St. Mary	\$-
	Mississippi Sound Protection Project	Three Mile Bay	St. Bernard	\$30,000,000
	Due Diligence for Louisiana Land Conservation	Coastal Louisiana	Coastwide	\$150,000
	Fifi Island Ridge	Fifi Island	Jefferson	\$7,437,000
	Bayou Lafourche Marsh Creation	Golden Meadow	Lafourche	\$30,400,000
	Biloxi Marsh Living Shoreline Project	The proejct would reduce shoreline recession and enhance local oyster production through the implementation of marsh-fringing, bioengineered oyster reefs. The Biloxi Marshes consist of approximately 49,000 hectares of brackish and salt marshes that have been greatly impacted by shoreline erosion from wind-driven waves, with shoreline retreat rates ranging from 1 to 4 meters per year. Up to 11 miles of living shoreline structures will be installed along the project footprint. These shoreline protection features will serve as an important first line of defense for coastal marshes in the project area functioning to help sustain the lower Biloxi Marsh, an important land bridge separating the Gulf of Mexico from Lake Borgne, by helping to prevent and/or reduce the rate of erosion of the marshes and shorelines along the shores of Eloi Bay.	The project area is located along the eastern shore of Biloxi marsh, off the shoreline of Eloi Bay and Eloi Point, near the mouth of Bayou la Loutre.	\$57,700,000
	West Grand Terre Beach Norishment and Stabilization	This project would address gulf shoreline erosion, diminished protection against storm surge, and subsidence of back barrier marshes, as well as restore dune and back barrier marsh habitat on West Grand Terre to provide storm surge and wave attenuation. The project is estimated to build approximately 14,000 feet of beach and dune with an area of 251 acres using 1,750,000 cubic yards of material. Up to 160 acres of back barrier marsh will be restored using 1,100,000 cubic yards of material. A rock revetment will be constructed to protect restored marsh and a rock revetment spur will capture sand transported by longshore currents. The project also requires the removal of existing structures that are located within the project footprint and impact the beach and dune section.	This project is located in Jefferson Parish immediately northeast of Grand Isle at the mouth of Barataria Bay extending approximately 4.3 miles from Barataria Pass to Pass Abel.	\$93,300,000

Agency/Entity/ Person	Project Title	Project Description/ Summary	Project Location	Estimated/Proposed Project Cost
	Golden Triangle Marsh Creation Project	The Golden Triangle Marsh Creation Project (PO-0163) is estimated to create and/or nourish up to approximately 600 acres of the existing brackish marsh in the Golden Triangle area to create new wetland habitat, restore degraded marsh, and reduce wave erosion. This project would also create important habitat for a wide variety of fish and wildlife species. Many of these species support recreationally- and commercially-important fishing and hunting industries.	The Golden Triangle is located approximately seven (7) miles east of the City of New Orleans, Louisiana and is situated in both Orleans and St. Bernard Parishes. It is bounded to the north by the Gulf Intracoastal Waterway (GIWW), to the south by the Mississippi River Gulf Outlet (MRGO), to the west by Lake Borgne and to the east by both the Lake Borgne Surge Barrier and the confluence of the MRGO and GIWW.	\$54,300,000
	Rawhead Island Living Shoreline Protection Project	Project Description: Coastal Environments, Inc and partners propose to fabricate and install bio-induced oyster reefs to stabilize shorelines and help restore and sustain valuable and sensitive estuarine ecosystems and to prevent segmentation of Rawhead Island and exposure of fragile shoreline to open water and tidal erosion. Rawhead Island is recognized by the Louisiana Department of Wildlife and Fisheries as a historic bird rookery. This project will stabilize approximately 1700' of shoreline by installing cost-efficient and effective vertical breakwater technology called ReefBlk. The ReefBlk units function as a substrate for oyster spat attachment and allow growth of an intertidal oyster reef that provides both shoreline protection and habitat for estuarine organisms. As oyster growth progresses and the reef unit becomes more dense, the bio-engineered structure dampens and dissipates wave energy and protects the estuarine marsh from erosion. Additionally, concrete aggregate cultch may be spread 4-8 inches deep from a point approximately 50' offshore up to the bank with the typical marsh edge sub-tidal undercut filled by cultch or bags of cultch to prevent sloughing of marsh edge. Preliminary Data: Salinity: 12.3pt Depth and Bottom Consistency Measurements: Shoreline 0.8ft Hard (Break in Shoreline) 5ft 1.2ft Hard 25ft 2.5ft Med Hard 100ft 4.2ft Med Soft These proven living shoreline and erosion control methods are currently inducing the growth of bio-engineered and self-sustainable living oyster reefs that expand both linearly and vertically to buffer wave action and retard erosion along estuarine shorelines in Texas, Louisiana, Alabama and Florida. High vertical profile oyster reefs also enhance species habitat diversity and provide oyster leaves for recruitment to adjacent oyster grounds and leases, thus increasing an area's economic value as related to commercial and recreational fishing, oyster harvesting and ecotourism. The overall goals of the project include reef construction, shoreline stabilization,	St Bernard	\$36,000,000
	Treasure Bay Living Shoreline Stabilization Project	The project will stabilize approximately 3300' of shoreline by creating intertidal oyster reef habitat using ReefBlk units and the application of #57 concrete aggregate as cultch 4-8" thick to a distance between 50-100' from the shoreline. The ReefBlk units and cultch function as substrate for oyster spat attachment and allow growth of an intertidal reef. The project shoreline received heavy oiling in the MC 252 event. This project will stabilize impacted shoreline of this critical geologic framework feature which influences hydrologic conditions in the highly productive oyster grounds of Christmas Camp Lake and Treasure Bay; it also buffers the southern Biloxi Marsh from open water conditions and provides storm surge protection for St Bernard Parish. This project can be considered 75% shovel ready. Staging and logistics for the project are in place at the current ReefBlk operation at Hopedale, Louisiana now servicing The Nature Conservancy project for Lake Eloi and Lake Fortuna. Coastal permits obtained and landowner protocol agreements developed for The Nature Conservancy's nearby Lake Eloi project create a simple template to obtain the necessary permits for this project will now months. All current production activities can be expanded quickly to implement this project. Coastal Environments, Inc and partners will fabricate and install bio-induced oyster reefs to stabilize shorelines and help restore and sustain valuable and sensitive estuarine ecosystems in the Biloxi Marsh. This project will stabilize the shoreline by restoring intertidal oyster reef habitat using a cost-efficient and effective vertical breakwater technology called ReefBlk. The ReefBlk units function as a substrate for oyster spat attachment and allow growth of an intertidal oyster reef that provides both shoreline protection and habitat for estuarine organisms. As oyster growth progresses and the reef unit becomes more dense, the growth of bio-engineered and self-sustainable living oyster reefs that expand both linearly and vertically to b	St Bernard	\$27,000,000

# **APPENDIX C**

**Best Management Practices and Conservation Measures** 

The best management practices (BMPs) presented in this appendix could be implemented to minimize or avoid potential impacts to resources during implementation of activities or post-construction for alternatives under consideration in the *Louisiana Trustee Implementation Group Final Restoration Plan and Environmental Assessment #6: Restore and Conserve Wetlands, Coastal, and Nearshore Habitat* (RP/EA).

# **GEOLOGY AND SUBSTRATES**

Specific measures would be implemented during construction to minimize erosion and overall soil impacts. To the extent possible, the alternatives would use the existing development footprints and disturbed areas (e.g., parking areas). These would include following established BMPs for construction activities such as the implementation of an erosion control and stormwater management plan, the installation of sediment traps prior to commencement of construction activities, and ongoing construction monitoring to ensure compliance. In-water work, such as construction marshes, oyster reefs or breakwaters, would be performed behind silt curtains to isolate construction impacts.

# HYDROLOGY AND WATER QUALITY

Pollution prevention plans would be prepared as necessary, in conjunction with the National Pollutant Discharge Elimination System permitting process prior to construction. These plans would include all specifications and BMPs necessary for control of erosion and sedimentation due to construction-related activities. The construction BMPs, in addition to other avoidance and mitigation measures as required by state and federal regulatory agencies, would minimize water quality and hydrology impacts.

# AIR QUALITY

Emission-reduction measures to mitigate for short-term air quality impacts could include using ultra-lowsulfur diesel fuel in off-road construction equipment, limiting unnecessary idling time of diesel-powered engines, controlling dust related to construction site activities, and covering trucks hauling loose materials.

# NOISE

Measures that serve to limit noise impacts to humans from construction activities include the following:

- Limiting activity at alternatives to daytime hours
- Limiting truck traffic ingress/egress to the site to daytime hours
- Promoting awareness that producing prominent discrete tones and periodic noises (e.g., excessive dump truck gate banging) should be avoided as much as possible
- Requiring that work crews seek pre-approval for any weekend activities or activities outside of daytime hours
- Timing of in-water noise-producing activities to minimize disturbances to marine life
- Implementing standard practices, such as muffle units for generators, during construction operations to mitigate noise impacts

# **ESSENTIAL FISH HABITAT**

Measures that serve to mitigate impacts to essential fish habitat (EFH) include the following:

- When impacts cannot be avoided, BMPs would minimize the magnitude and duration of impacts to aquatic fauna, EFH, and managed species.
- Evaluation of impacts to EFH would continue during engineering and design (E&D) to determine the extent of permanent impacts and any necessary offsets for these impacts.
- Signage, fencing, or landscaping can be used to focus foot and boat traffic to certain areas, thereby limiting shoreline and nearshore disturbances.
- BMPs during construction would likely include time-of-year restrictions for any in-water work (e.g., boardwalk construction) to avoid and minimize impacts to protected and managed species when they are expected to be present or when most vulnerable.
- BMPs during construction would also likely include standard erosion and sediment control measures (e.g., silt fence) to protect water quality and aquatic habitats from impacts resulting from construction stormwater and sediment runoff. Project design standards could include no net increase in stormwater runoff and associated pollutants.
- Unavoidable impacts to jurisdictional wetlands and waters would be mitigated, if necessary.
- EFH consultation guidance documents on the National Marine Fisheries Service (NMFS) webpage may provide additional BMPs to avoid or limit alternative impacts to EFH (NOAA Fisheries 2018).

# CULTURAL RESOURCES

Measures that serve to mitigate impacts to cultural resources include the following:

- Cultural and historic resources would be considered when preparing site-specific restoration measures and management actions.
- Where there is a likelihood of disturbance of cultural resources, cultural resource managers would conduct appropriate surveys to assess the methods and location of restoration and management actions.
- Restoration measures and management actions would be designed to avoid cultural resources to the extent practicable.

# INFRASTRUCTURE

Measures that serve to mitigate impacts to general infrastructure include the following:

- Erosion- and sedimentation-control measures, including minimizing the amount of clearing and exposed soil, would be implemented and maintained.
- Sedimentation controls would be installed prior to the start of construction and maintained throughout the construction period.
- Disturbed areas would be revegetated with native species as soon as possible after work has been completed.

Measures that serve to mitigate impacts to pipeline infrastructure include the following:

- The Contractor will notify all utility operators and pipeline companies at least 72 hours in advance of any work at the restoration area and at least four 4 weeks in advance of any work within/crossing the conveyance corridors.
- All pipelines located within 150 feet of the containment dike alignment, borrow channel alignment, access channels, rock revetment alignments, and beach/dune and marsh fill areas and any pipelines crossing the conveyance corridors will be probed by the Contractor for depth and their locations marked prior to excavation, dredging, and installation of the sediment pipeline, for the duration of construction activities in accordance with technical specifications.
- No excavation shall be permitted within 50 feet of any pipeline in the vicinity of the containment dike alignment, borrow channel alignment, access channels, rock revetment alignments, and beach/dune and marsh fill areas.
- The Contractor shall notify all pipeline companies or current pipeline right-of-way permit holders near the borrow areas, containment borrow channel, and access channels at least 4 weeks in advance of any dredging or excavation so that the pipeline companies or right-of-way permit holders may take precautions to mark its pipeline segments if they choose to do so.
- No dredging or bottom disturbing activities (including anchoring or spudding) may take place within 500 feet of any existing pipeline near the borrow areas.
- Any anchoring within the allowable anchor areas near pipeline crossings shall be in accordance with the oil/gas pipeline owner crossing agreements obtained by the Contractor. If no anchoring restrictions are defined in the crossing agreement for a particular pipeline crossing a conveyance corridor, then no anchoring shall be allowed within 250 feet of said pipeline.
- All equipment operation within the Restoration Area shall maintain at all times a minimum of 10 feet of clearance from the top of the equipment and the overhead electrical transmission lines. If for any reason the Contractor feels that this requirement cannot be met, then all equipment shall remain a minimum of 100 feet horizontally from the overhead electrical transmission lines and the Contractor should immediately notify the owner and engineer (Coastal Protection and Restoration Authority of Louisiana 2019).

# PUBLIC HEALTH AND SAFETY

Measures that serve to mitigate impacts to public health and safety include the following:

- Caution would be taken to prevent spills of oils and grease if handling fuels onsite.
- Spill mitigation measures would be employed immediately following a spill of any hazardous material.
- The load compartments of trucks hauling dust-generating materials would be covered.
- Heavy water spray or chemical dust suppressant would be used in exposed areas to control airborne dust.
- Any produced waters or human waste would not be discharged unless the Department of Health and Hospitals requirements are met or exceeded.
- Flood access and evacuation plans would be filed on-site.
- The resiliency of the proposed structures to sustain sea-level rise, hurricanes, and storm surges would be determined during final design.

# LITERATURE CITED

- Coastal Protection and Restoration Authority of Louisiana. 2019. Provisions and Specifications for West Grand Terre Beach Nourishment and Stabilization Project (BA-0197) Jefferson and Plaquemines Parishes, Louisiana. June 2019.
- National Oceanic and Atmospheric Administration (NOAA) Fisheries. 2018. Consultations for Essential Fish Habitat. Available at: https://www.fisheries.noaa.gov/national/habitat-conservation/ consultations-essential-fish-habitat. Accessed January 2, 2018.

# APPENDIX D

Monitoring and Adaptive Management Plans

# Monitoring and Adaptive Management Plan for *Deepwater Horizon* NRDA Project:

# WEST GRAND TERRE BEACH NOURISHMENT AND STABILIZATION (BA-0197)

Prepared by: Todd Folse, Coastal Protection and Restoration Authority of Louisiana

Draft Version Date: 11/18/2019

# Table of Contents

1	I	Introduction					
	1.1	_	Proj	ect Overview	1		
	1.2 Res		Rest	oration Type Goals and Project Restoration Objectives	5		
	-	1.2.:	1	Restoration Type Goals	5		
	-	1.2.2	2	Project Restoration Objectives	5		
	1.3	8	Con	ceptual Setting	5		
	-	1.3.:	1	Potential Sources of Uncertainty	5		
2	I	Proj	ect N	1onitoring7	7		
3	/	Ada	ptive	Management	)		
4	I	Eval	uatio	n12	2		
5	I	Proj	ect-L	evel Decisions: Performance Criteria and Potential Correction Actions	1		
6	I	Mor	nitori	ng Schedule15	5		
7	[	Data	a Mar	nagement	5		
	7.1	_	Data	Description15	5		
	7.2	2	Data	a Review and Clearance	5		
	7.3	}	Data	a Storage and Accessibility	5		
	7.4	ļ	Data	a Sharing16	5		
8	I	Rep	ortin	g16	5		
9	ł	Roles and Responsibilities17					
1(	C	Ν	lonito	pring and Adaptive Management Budget17	7		
1	1	Re	efere	nces	7		
12	2	Ν	IAM I	Plan Revision History	)		

#### 1 Introduction

The Deepwater Horizon (DWH) Louisiana Trustee Implementation Group (TIG)<sup>1</sup> developed this Monitoring and Adaptive Management Plan (MAM Plan) for the <u>West Grand Terre Beach Nourishment</u> <u>and Stabilization Project</u> (Project) which was engineered and designed utilizing funds from the Resources and Ecosystems Sustainability, Tourist Opportunities, and Revived Economies of the Gulf Coast States Act (RESTORE Act). This Project will be constructed using funds associated with the Natural Resource Damage Assessment (NRDA). The purpose of this MAM Plan is to identify monitoring activities that will be conducted to evaluate and document restoration effectiveness, including performance criteria for determining restoration success or need for interim corrective action (15 CFR 990.55(b)(1)(vii)). Where applicable, the MAM Plan identifies key sources of project uncertainty and incorporates monitoring data and decision points that address these uncertainties to ensure that restoration objectives are met, and project benefits are maximized. It also establishes a decision-making process for making adjustments where needed.

There are three primary purposes for MAM Plans:

- 1. Identify and document how restoration managers will measure and track progress towards achieving restoration goals and objectives;
- Increase the likelihood of successful implementation through identification, before a project begins, of potential corrective actions that could be undertaken if the project does not proceed as expected;
- 3. Ensure the capture, in a systematic way, of lessons learned or new information acquired that can be incorporated into future project selection, design, and implementation.

The MAM Plan is a living document and will be updated at the end of construction, just prior to the implementation of the monitoring activity in order to provide more specificity and to incorporate any changes that may have occurred during final engineering and design and/or construction. The MAM Plan may also be updated during the monitoring phase of the project, as needed, to reflect changing conditions and/or new information. For example, the MAM Plan may need to be revised should the project design change, if initial data analysis indicates that the sampling design requires adjustment, or if any uncertainties are resolved or new uncertainties are identified during project implementation and monitoring. Any future revisions to the MAM Plan will be made publicly available through the

<sup>&</sup>lt;sup>1</sup> The LA TIG includes the following members: Louisiana State Trustees include the Louisiana Coastal Protection and Restoration Authority (CPRA); Louisiana Department of Environmental Quality (LDEQ); Louisiana Department of Wildlife and Fisheries (LDWF); and Louisiana Department of Natural Resources (LDNR); Louisiana Oil Spill Coordinator's Office (LOSCO).Federal Trustees include Department of the Interior (DOI), the National Oceanic and Atmospheric Administration (NOAA), United States Environmental Protection Agency (USEPA), and United States Department of Agriculture (USDA).

Restoration Portal (https://www.diver.orr.noaa.gov/web/guest/home) and accessible through the Deepwater Horizon NRDA Trustees website (http://www.restoration.noaa.gov/dwh/storymap/).

## 1.1 Project Overview

The West Grand Terre Beach Nourishment and Stabilization Project is located in southeastern Jefferson Parish, Louisiana, east of the only inhabited barrier island, Grand Isle (**Figure 1**). The Project's selected alternative for construction features 251 acres of beach and dune that provides 14,100 linear feet of shoreline protection and 160 acres of intertidal marsh, and 5,880 linear feet of rock revetment shoreline protection. The constructed target elevations for the various project features are (CEC 2019b):

- dune feature at +8.0 feet NAVD88
- beach feature at +6.0 feet NAVD88
- marsh elevation at +2.0 feet NAVD88
- rock revetment shoreline protection feature elevation ranges between 6.5 and 2.5 feet NAVD88

The borrow area is located approximately 4.6 nautical miles east-southeast of the center of West Grand Terre Island in State waters (CEC 2019a and b). Upon completion of the project, suitable native herbaceous vegetation will be planted on the dune feature. At year 2 or 3 post-construction, vegetation monitoring data along with visual observations will determine the need for a vegetative planting effort on the marsh platform. The project is currently in the engineering and design phase and a 95% Design Report has been completed.

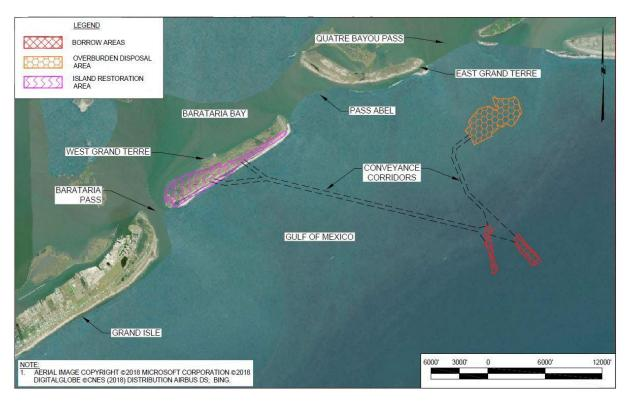


Figure 1. Project location map including the restoration site, borrow area, and pipeline corridor (CEC 2019a).

This project is being implemented as restoration for the *Deepwater Horizon* oil spill (DWH oil spill) Natural Resource Damage Assessment (NRDA), consistent with the Final Programmatic Damage Assessment and Restoration Plan and Final Programmatic Environmental Impact Statement (Final PDARP/PEIS) (Deepwater Horizon Natural Resource Damage Assessment Trustees. 2016). Per the PDARP/PEIS, the project falls into the following restoration categories:

- **Programmatic Goal:** Restore and Conserve Habitat
- **Restoration Type:** Wetlands, Coastal, and Nearshore Habitats
- **Restoration Approach:** Create, Restore, and Enhance Coastal Wetlands
- **Restoration Technique**: Create or enhance coastal wetlands through placement of dredged material
- Trustee Implementation Group: Louisiana TIG
- **Restoration Plan:** Deepwater Horizon Oil Spill Louisiana Trustee Implementation Group Draft Restoration Plan and Environmental Assessment #6: Restore and Conserve Wetlands, Coastal, and Nearshore Habitat

The implementing state trustee is the Coastal Protection and Restoration Authority (CPRA) of Louisiana. The lead federal trustee is the United States Environmental Protection Agency.

## **1.2** Restoration Type Goals and Project Restoration Objectives

The goal for the Project is to create and restore wetlands, coastal and nearshore habitats in the Louisiana Restoration area specifically on West Grand Terre Island (LA TIG 2017). This area has been degraded due to eustatic sea level rise, high subsidence rates, diminished sediment supply, and extreme storm events. In restoring these coastal habitats, the Trustees envision that the Project will compensate, in part, for wetlands, costal, and nearshore habitat losses associated with the DWH oil spill.

## 1.2.1 Restoration Type Goals

As summarized in Chapter 5 of the PDARP/PEIS, the restoration goals for injuries to coastal habitats are as follows:

- Restore a variety of interspersed and ecologically connected coastal habitats in each of the five Gulf states to maintain ecosystem diversity, with particular focus on maximizing ecological functions for the range of resources injured by the spill.
- Restore for injuries to habitats in the geographic areas where the injuries occurred, while considering approaches that provide resiliency and sustainability.
- Restore habitats in appropriate combinations for any given geographic area.

## 1.2.2 Project Restoration Objectives

To help meet the restoration goals for injuries to coastal habitats, the project restoration objective is to create ~251 acres of beach and dune habitat, create ~160 areas of intertidal marsh habitat, and protect the intertidal marsh habitat from erosion by using rock revetment as shoreline protection. The degree to which this restoration objective is met will be evaluated via measurements of the following parameters:

- Parameter #1: Spatial Extent (acres) of project and island
- Parameter #2: Elevation of project area and island system
- Parameter #3: Vegetative Cover

- Parameter #4: Shoreline Position
- Parameter #5: Water Level

These parameters will be monitored according to the monitoring schedule summarized in Section 2.

Throughout the design process, project team members, including the CPRA and the USFWS will have the opportunity to refine design parameters as additional information becomes available. Performance criteria will be identified/implemented to determine restoration success or the need for corrective action in accordance with 15 CFR 990.55(b)(1)(vii)). Specific, measurable performance criteria are defined for monitoring parameters associated with each of the restoration objectives in Section 5.0.

## 1.3 Conceptual Setting

The West Grand Terre Beach Nourishment and Stabilization Project is located in Jefferson Parish, Louisiana east of Grand Isle, Louisiana. Coastal erosion, sea level, and tropical weather, i.e., hurricanes, have caused significant degradation to the island. Beach, dune, and marsh creation projects like the one proposed here may help to build and maintain these habitats over time. The conceptual setting for the West Grand Terre project is summarized in Section 3.2.1 of this RP/EA, and is incorporated here by reference.

#### 1.3.1 Potential Sources of Uncertainty

Although the likelihood of project success is evaluated under the OPA regulations (15 CFR § 990.54(a)(3)), uncertainties may exist regarding how to best implement projects to achieve the greatest benefits for the injured resources. These uncertainties may arise from an incomplete understanding of the current conceptual setting; from unknown conditions in the future; or from project elements that do not perform as anticipated (e.g., sediment compaction or vegetation success). For the West Grand Terre Beach Nourishment and Stabilization project, the uncertainties (summarized in **Table 1**) could affect project success, and could therefore be key drivers of corrective actions or adaptive management decisions. Sections 2-3 summarize project monitoring protocols and describe how this information will be used to inform adaptive management to address these uncertainties.

Potential uncertainties are defined as those that may affect the ability to achieve stated project restoration objective(s). To aid in the identification of uncertainties, Trustees utilized a variety of sources, including but not limited to PDARP/PEIS Restoration Type MAM sections (Deepwater Horizon Natural Resource Damage Assessment Trustees. 2016), Monitoring and Adaptive Management Procedures and Guidelines Manual Version 1.0 (*Deepwater Horizon* (DWH) Natural Resource Damage Assessment Trustees. Select monitoring activities can then be implemented to inform these uncertainties and to select appropriate corrective actions in the event the Project is not meeting its performance criteria (**Table 1**).

#### **Table 1. Key Uncertainties**

Reference Number	Key Uncertainty	Description on How the Uncertainty Could Impact Project Success and/or Decision-Making
1	Sea level rise and subsidence	Increased water levels would reduce the ability of the beach and dune as a protection feature and expose it to more wave action which could potentially remove sediment out of the system.
		Increase water levels in the marsh habitat would increase the depth and duration of flooding of backbarrier plant species and cause stress.
2	Sediment compaction	Increased sediment compaction would reduce the elevation making the dune, beach, and marsh more susceptible to increased water levels.
3	Success of vegetation establishment/plantings	Lack of vegetation establishment/planting success would limit or delay the creation of the desired habitat and allow for sediments to be windblown
4	Frequency of tropical weather	Project was designed for historical average tropical weather. Increase activity or increase intensity of storm(s) would negatively affect the project by accelerated loss in elevation and sediments.

#### 2 Project Monitoring

The MAM Plan was developed to evaluate project performance, key uncertainties, and potential corrective actions, if needed, for the first 5 years after the project's construction. The data collected during this 5 year period will also be used to predict the project's performance during the remaining 15 years of the project's design life. For each of the identified monitoring parameters, information is provided as to their intended purpose (e.g., monitor progress toward meeting one or more of the restoration objectives, support adaptive management of the project, etc.), monitoring methods, timing and frequency, duration, sample size, and sites. Further, these parameters will be monitored to demonstrate how the restoration project is trending toward the performance criteria and to inform the need for corrective actions (see Section 5, Project-Level Decisions).

The Monitoring and Adaptive Management Procedures and Guidelines Manual Version 1.0 (Deepwater Horizon (DWH) Natural Resource Damage Assessment Trustees. 2017) recommends project-level monitoring be conducted at reference or control sites. The CPRA currently maintains a monitoring program that provides data and research to support the planning, design, construction, evaluation, and adaptive management of Louisiana's barrier/sandy shoreline restoration projects (Kindinger et al 2013). This Barrier Island Comprehensive Monitoring (BICM) program was developed and implemented to improve the State's ability in evaluating it's sandy shorelines. Various types of data and products are generated from this endeavor. Documents summarizing both data collection efforts and products generated from these efforts as well as other available data can be found at <a href="https://cims.coastal.louisiana.gov/DocLibrary/DocumentSearch.aspx?Root=0&Folder=0#">https://cims.coastal.louisiana.gov/DocLibrary/DocumentSearch.aspx?Root=0&Folder=0#</a> . BICM data and products will serve as reference material for this project. It is difficult to find reference areas for

barrier island projects since restoration efforts have occurred on most, if not all, barrier islands in coastal Louisiana. Data may be examined from other barrier island projects to see how they performed at the same time intervals after construction, if data is available.

Though additional measures may be implemented to more fully characterize the Project's effectiveness, the LA TIG proposes the continued implementation of proven and established monitoring methodologies to monitor project success:

- > Parameter #1: Spatial Extent (acres) of project and island
  - a) Purpose: To determine the habitat types and acres of each identified habitat within the project boundary as well as the entire island over time
  - b) Method: Using geo-rectified aerial imagery, habitat maps will be generated using an objectbased classification approach in the Trimble eCognition software or equivalent. The habitat classification scheme will be the same as that used for the BICM program (Enwright et al. *In Press*) allowing integration and comparison of multiple datasets if needed.
  - c) Timing, Frequency, and Duration: Aerial imagery will be acquired in the Fall immediate postconstruction/as-built to represent year (YR) 0; Years (YRs) 3 and 5 post-construction - will occur during the Fall of the respective years
  - d) Sample Size: Aerial imagery will be acquired for the entire West Grand Terre island which is larger than the project boundary
  - e) Sites: West Grand Terre island
- Parameter #2: Elevation of project area and island system
  - a) Purpose: To determine the average elevation and footprint of the dune, beach, and marsh over time
  - b) Method: LiDAR and/or RTK topographic surveys occupying a minimum of the existing BICM program survey lines to allow integration and comparison of multiple datasets if needed.
  - c) Timing, Frequency, and Duration: Surveys will be conducted YR 0 (as-built), and YRs 3 and 5 post-construction
  - d) Sample Size: See Figure 2 for monitoring extent. All transects presented in **Figure 2** will be surveyed in YRs 0 and 5. In YR 3, only the BICM transects will be surveyed.
  - e) Sites: See Figure 2



Figure 2. Survey extent and transect lines for bathymetric and topographic survey.

- Parameter #3: Vegetative Cover
  - a) Purpose: To determine the vegetative composition and percent cover in the various habitats in the project area and island over time
  - b) Method: Ocular estimates of percent cover of each species identified, height measurements of the dominant species, and percent cover of the carpet, herbaceous, shrub, and tree layers, if present, within a 2 meter by 2 meter plot (Folse et al. 2018) randomly placed along the BICM 1,500 foot bathymetric transects lines that were extended across the island throughout the project area and island (Hester and Willis 2015).
  - c) Timing, Frequency, and Duration: YR 1 after first growing season after any planting effort or after the completion of the project, YRs 3 and 5 post-construction. Sampling will occur between mid-August and mid-November with the target being September/October.
  - d) Sample Size: A minimum of 5 randomly placed stations along 10 transects
  - e) Sites: West Grand Terre island
- Parameter #4: Shoreline Position
  - a) Purpose: To delineate the shoreline position and determine changes to island extents
  - b) Method(s): Aerial imagery shoreline digitization following the BICM program methods (Byrnes et al. 2018) or survey data MHW lines or a combination thereof
  - c) Timing, Frequency, and Duration: After construction is completed, i.e., YR 0 (as-built), and YRs 3 and 5 post-construction
  - d) Sample Size: Entire West Grand Terre island shoreline
  - e) Sites: West Grand Terre island
- Parameter #5: Water Level
  - a) Purpose: To determine the inundation of the marsh platform over time
  - b) Method: Using existing water level gauges and the average elevation of the marsh platform from the survey data, inundation calculations will be performed
  - c) Timing, Frequency, and Duration: YRs 3 and 5 survey data will be used but all available water level data will be used which is hourly collections
  - d) Sample Size: Hourly data from the time of construction to the end of monitoring
  - e) Sites: NOAA Grand Isle Station 8761724 which is located on the eastern tip of Grand Isle and CRMS0178 which are approximately 1 mile and 6 miles respectively from the marsh platform of the project area

## 3 Adaptive Management

Monitoring information collected at the project-level can also inform adaptive management (a form of structured decision-making applied to the management of natural resources in the face of uncertainty of that individual project) (Pastorok et al. 1997; Williams 2011). Within the LA TIG, an adaptive management framework has been developed that identifies and characterizes the four main phases along with the ten steps for adaptive management which are illustrated within a representative adaptive management cycle (**Figure 3**).

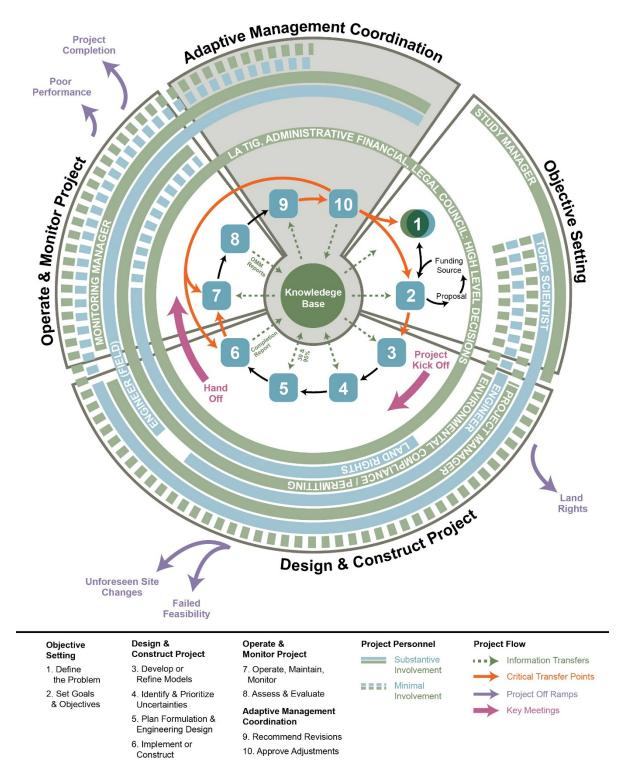


Figure 3. LA TIG Adaptive Management Cycle (Source: The Water Institute of the Gulf. 2019).

- <u>Objective Setting Phase</u>: Problem is identified or defined and project goals and objectives are established based on multiple sources, including lessons learned, data and associated synthesis, and applied research from previous projects and from the knowledge base as a whole. For the West Grand Terre Beach Nourishment and Stabilization project, the goal setting phase is already complete – the problem of beach and back-barrier marsh loss has been defined through the PDARP/PEIS as well as through Louisiana's Coastal Master Plan process, and the goals and objectives of restoration are as described in the restoration plan that accompanies this MAM plan.
- 2. <u>Design and Construct Phase</u>: Project advances through select steps, including model development or refinement, identification and prioritization of uncertainties, plan formulation, engineering, design, and project construction. For the West Grand Terre Beach Nourishment and Stabilization project, the elements of a preliminary design have already been described within the Restoration Plan, incorporating available data on water depths, intertidal range for nearby marsh, and local subsidence rates. As the project advances to more advanced phases, the design may be modified as needed to incorporate any new information that could affect the preliminary design.
- 3. <u>Operate and Monitor Phase</u>: Project's operations, maintenance, and monitoring plans are developed and project assessment and evaluation criteria are identified. Note that for this and other beach nourishment and stabilization projects, the opportunities for adaptive management post-construction may in some cases be limited. For example, if the dune and/or marsh platform does not achieve the proper elevation post-settlement, re-mobilizing a dredge to modify the marsh platform elevation is generally cost-prohibitive. However, supplemental vegetative plantings can be used to improve vegetative cover if the marsh platform is already at the proper elevation and stabilize the dune.
- 4. <u>Adaptive Management Coordination Phase</u>: Encompasses steps for recommending and approving project revisions so that revisions can achieve one or both of the following:
  - Result in alterations and redesign of project elements or changes to project operation
  - Provide input to either the understanding of the overall problem statements or the refinement of attainable or realistic goals and objectives for future projects

#### 4 Evaluation

Evaluation of monitoring data is needed to assess the project implementation and performance in meeting restoration objectives, resolving uncertainties to increase understanding, and determining whether corrective actions are needed.

As part of the larger decision-making context, the evaluation of monitoring data from individual projects could also be compiled and assessed at the restoration type and LA TIG level, and the results would be used to update the knowledge base to inform decisions such as future LA TIG project prioritization and selection, implementation techniques, and the identification of critical uncertainties. Reports, presentations, and/or lesson learned meetings are potential avenues of transferring information to the LATIG and other agency personnel about project performance.

The results of these analyses would be used to answer the following questions and included within the reports described in Section 8 of this plan:

- Were the project restoration objectives achieved? If not, is there a reason why they were not met?
- Did the restoration project produce unanticipated effects?
- Were there unanticipated events unrelated to the restoration project that potentially affected the monitoring results (e.g., hurricanes)?
- Were any of the uncertainties identified prior to project implementation resolved?
- Were any new uncertainties identified?

Proposed analysis methods are grouped by monitoring parameters:

#### Parameter #1: Spatial Extent (acres) of project and island

Analysis: Aerial imagery will be used to perform a habitat classification analysis using the protocol set forth by the BICM program. The current habitat mapping procedure uses any available elevation data to assist in the classification of some habitats. The habitat mapping results will be examined by project area and entire island. Using multiple time periods, changes in quantity and type of each habitat will be evaluated. Per the performance criteria, 94% of the project area should be classified as some type of ecological habitat (beach, dune, marsh, scrub/shrub) other than water at year 5. The project's change rate will be compared to other change rates of similar time periods for other regions in coastal Louisiana, if available. Additionally, the island's change rate will be compared to pre-project change trends as well.

#### Parameter #2: Elevation of project area and island

Analysis: The project's Final Design Report will establish the desired elevation of each habitat feature, i.e., +8.0 feet NAVD88 for dune, +6.0 feet NAVD88 for beach, and +2.5 feet NAVD88 for marsh. Data will be processed to create digital elevation models (DEM) to determine the average elevation within each habitat classified during the habitat mapping effort. Results will be compared to both initial design elevations as well as pre-restoration elevations and change trends. Elevation models generated to show the elevation across the project area and island can also be used to determine elevation changes as well as changes in volume of sediment, allowing change trends to be developed and compared to pre-project trends.

#### Parameter #3: Vegetative Cover

Analysis: General descriptive statistical analyses may include, but are not limited to, averages/means of the overall total cover by herbaceous species and/or shrubs (marsh); percent cover of species; and/or average height of dominant/species. After each collection effort, the data will be analyzed and evaluated. In conjunction with the habitat mapping, the vegetation data will provide on the ground verification of the habitat mapping effort and provide insight into the species composition and percent cover of those delineated habitats. After multiple collection efforts, comparisons between each time period will be assessed to determine changes.

Vegetation results are not directly tied to a performance criteria. Vegetation data is being collected to inform the habitat mapping effort and to provide insight into the evolution of constructed barrier islands vegetative component as well as determining potential planting scheme for future barrier island restoration projects.

#### **Parameter #4: Shoreline Position**

Analysis: Shoreline position can either be delineated from aerial imagery or elevation data. It has not been determined yet which method will be used; however, the shoreline position will be comparable with BICM program data to allow comparisons with historic datasets. Shorelines will be developed at YR 0, 3, and 5. Change rates will be calculated from those three (3) time periods and compared to other data sets for islands in the vicinity of the project as well as regional and coast-wide changes. These data sets are provided through the BICM program or other literature.

#### Parameter #5: Water Level

Analysis: Hourly water level data will be download from the stations and processed to insure comparable datums to project features and other elevation datasets. Data will be examined on a water year basis (October – September). Average water levels will be calculated by week, month, and/or yearly. These averages will be compared to the average marsh platform elevation. Also, depth and duration of flooding will be calculated by month and year.

#### 5 Project-Level Decisions: Performance Criteria and Potential Correction Actions

The LA TIG describes how updated knowledge gained from the evaluation of monitoring data will be used at the project-level to determine whether the Project is considered successful or whether corrective actions are needed. A project may not be achieving its intended objectives because of previously identified key uncertainties, unanticipated consequences, previously unknown conditions, or unanticipated environmental drivers. The decision to implement (or not implement) corrective actions is one type of decision within the larger adaptive management decision-making framework.

Learning through monitoring allows for corrective actions to be made to achieve desired outcomes. Table 3 identifies performance criteria, monitoring parameters, and potential corrective actions that could be taken if the performance criteria are not met (as defined in NRDA regulations (15 CFR 990.55(b)(1)(vii)). This table should not be considered all encompassing; rather, it represents a listing of potential actions for each individual parameter to be considered if the Project is not performing as expected once implemented. Other corrective actions may be identified post-implementation and included in an operations and maintenance (O&M) plan. The decision of whether or not a corrective action should be implemented for the Project should consider the overall outcomes of the restoration project (i.e., looking at the combined evaluation of multiple performance criteria) in order to understand why project performance deviates from the predicted or anticipated outcome. Corrective action may not be taken in all cases based on such considerations. The knowledge gained from this process could also inform future restoration decisions such as the selection, design, and implementation of similar projects.

Monitoring Parameter	Final Performance Criteria Used to Determine Project Success	Potential Corrective Action(s)		
Spatial Extent	There will be at least 94% <sup>1</sup> of the area	Planting of appropriate		
	classified as habitats other than water,	species and/or addition of		
	rip-rap, and/or structures	sediments		
Elevation	There will be at least 94% <sup>1</sup> of the area	Addition or regrading of		
	within the project boundary having an	sediments; Addition of sand		
	elevation greater than -1.5 <sup>2</sup> feet NAVD88	fencing		
Shoreline Position	Shoreline position should not exceed -	Addition of sediments		
	16.4 ft. per year <sup>3</sup>			

#### Table 3. List of Project Monitoring Parameters, Performance Criteria, and Potential Corrective Actions

<sup>1</sup> Per the Draft Environmental Assessment (CEC 2019a) table 2-3, at YR 0 the project has 717.1 total acres of dune, supratidal, and subtidal habitat. At YR 20, the project has 541.2 acres of those same habitats remaining. The calculations for YR 5 constitutes about a 44 acre loss which equates to 94% of the area remaining.

<sup>2</sup> Per the Draft Environmental Assessment (CEC 2019a) table 2-3, the lower elevation of subtidal is defined as -1.5 feet NAVD88. Hence, any elevation below that would be classified as open water.

<sup>3</sup> Per Byrnes et al. (2018), shoreline rate of change between 2004 and 2012 for the West Grand Terre island is -16.4 feet per year.

## 6 Monitoring Schedule

The project monitoring schedule (Table 4) is separated by monitoring activities. Pre-execution monitoring will occur before any project construction activities occur, if applicable. Execution of monitoring will occur when the construction activities have been deemed complete. Performance monitoring will occur in the years following construction (YRs 0-5).

Monitoring	Monitoring Time Frame							
Parameters	Pre- Execution Monitoring	Execution Monitoring (initial)	Post-Execution Monitoring (on-going)					
	Year	As-Built	Year	Year	Year	Year	Year	
	-1	(Year 0)	1	2	3	4	5	
Vegetation Survey			Х		Х		Х	
Elevation Survey		Х			Х		Х	
Aerial Imagery	Х	Х	0	0	Х	0	Х	
Acquisition								
Water Level <sup>1</sup>	Х	Х	Х	Х	Х	Х	Х	

#### Table 4. Monitoring Schedule

Note: X are required data acquisitions; O are optional.

<sup>1</sup> not collected or funded by project

#### 7 Data Management

#### 7.1 Data Description

To the extent practicable, all environmental and biological data generated during monitoring activities will be documented using standardized field datasheets. If standardized datasheets are unavailable or not readily amendable to record project-specific data, then project-specific datasheets will be drafted

prior to conducting any project monitoring activities. Original hard copy datasheets and notebooks and photographs will be retained by the implementing Trustee.

Relevant project data that are handwritten on hard copy datasheets or notebooks will be transcribed (entered) into standard digital format. All field datasheets and notebook entries will be scanned to PDF files. Electronic data files should be named with the date on which the file was created and should include a ReadMe file that describes when the file was created and by whom and any explanatory notes on the file contents. If a data file is revised, a new copy should be made and the original preserved.

All data will have properly documented FGDC/ISO metadata, a data dictionary (defines codes and fields used in the dataset), and/or a Readme file as appropriate (e.g., how data were collected, quality assurance/quality control [QA/QC] procedures, and other information about data such as meaning, relationships to other data, origin, usage, and format—can reference different documents).

## 7.2 Data Review and Clearance

Data will be reviewed for QA/QC in accordance with the *Monitoring and Adaptive Management Procedures and Guidelines Manual Version 1.0* (DWH Natural Resource Damage Assessment Trustees. 2017), and any errors in transcription will be corrected. Implementing Trustees will verify and validate data and information and will ensure that all data are entered or converted into agreed upon/commonly used digital format and labeled with metadata following FGDC/ISO standards to the extent practicable and in accordance with implementing Trustee agency requirements.

After all identified errors are addressed, data are considered to be cleared. The implementing Trustee will give the other LA TIG members time to review the data before making such information publicly available (as described below). Before submitting the monitoring data and information package, co-implementing Trustees shall confirm with one another that the package is approved for submission.

## 7.3 Data Storage and Accessibility

Once data have been cleared, they will be submitted to the Restoration Portal. Trustees will provide DWH NRDA MAM data and information to the Restoration Portal as soon as possible, and no more than 1 year from when data are collected.

# 7.4 Data Sharing

Data will be made publicly available in accordance with the Federal Open Data Policy through the DIVER Explorer Interface within 1 year of when the data collection occurred. Also, data will be made available through the Coastal Protection and Restoration Authority's Coastal Information Management System (CIMS) database (<u>https://cims.coastal.louisiana.gov/default.aspx</u>). Larger datasets such as LiDAR will be made available through portals appropriate for handling the associated file sizes.

## 8 Reporting

Based on the project monitoring schedule (Section 4), associated reporting will be submitted in postconstruction YRs 2, 4, and 6 which represents one year after data collection efforts in YRs 1, 3, and 5. Each of these reports will primarily focus on answering the questions presented in Section 4, Evaluation. The YR 1 and 3 reports will be progress reports. The YR 5 report will be a comprehensive report and answer whether or not the project met each of the performance criteria (PC). If the project did not meet a PC, then an explanation will be provided. For each report, if corrective actions are required then a corrective action plan would be generated and variables would continue to be monitored.

The reports will follow the template recommended in the most recent version of the *Monitoring and Adaptive Management Procedures and Guidelines Manual* which is currently *Version 1.0* (*Deepwater Horizon* (DWH) Natural Resource Damage Assessment Trustees. 2017), Appendix D. MAM reports and lessons learned from the monitoring activities will be disseminated to the LA TIG through relevant portals, and information will be more broadly disseminated at conferences to reach a larger audience.

## 9 Roles and Responsibilities

The LA TIG is responsible for addressing MAM objectives that pertain to their restoration activities and for communicating information to the Trustee Council or Cross-LA TIG MAM work group. CPRA is the implementing Trustee for the project. The U.S. Environmental Protection Agency will be the lead federal agency for conducting the environmental evaluation review for implementation. The implementing Trustees' roles include:

- Data collection
- Data analysis
- Report composition
- Ensuring corrective action activities are performed, if necessary
- Providing project progress information to the LA TIG

## 10 Monitoring and Adaptive Management Budget

The overall budget for the project monitoring and adaptive management plan is \$1,110,00 and covers the activities identified in Table 4 as well as data analysis, report composition, and project management.

## 11 References

Byrnes, M.R., J.L. Berlinghoff, S.F. Griffee, and D.M. Lee. 2018. Louisiana Barrier island Comprehensive Monitoring Program (BICM): Phase 2 – Updated Shoreline Compilation and Change Assessment, 1880's to 2015. Prepared for Louisiana Coastal Protection and Restoration Authority (CPRA) by Applied Coastal Research and Engineering, Mashpee, MA and Metairie, LA, 46 p. plus appendices.

Coastal Engineering Consultants (CEC) Inc. 2019a. West Grand Terre Beach Nourishment and Stabilization (BA-0197) Project – Environmental Assessment. Baton Rouge, LA. 94 pp.

Coastal Engineering Consultants (CEC) Inc. 2019b. West Grand Terre Beach Nourishment and Stabilization (BA-0197) Project – Draft Final Design Report. Baton Rouge, LA. 106pp.

Coastal Protection and Restoration Authority of Louisiana. 2017. Marsh Creation Design Guidelines – Marsh Creation Projects. Retrieved from

https://cims.coastal.louisiana.gov/RecordDetail.aspx?Root=0&sid=21477#.

Deepwater Horizon Natural Resource Damage Assessment Trustees. 2016. Deepwater Horizon oil spill: Final Programmatic Damage Assessment and Restoration Plan and Final Programmatic Environmental Impact Statement. Retrieved from http://www.gulfspillrestoration.noaa.gov/restoration-planning/gulfplan

*Deepwater Horizon* (DWH) Natural Resource Damage Assessment Trustees. 2017. Monitoring and Adaptive Management Procedures and Guidelines Manual Version 1.0. Appendix to the Trustee Council Standard Operating Procedures for Implementation of the Natural Resource Restoration for the DWH Oil Spill. December. Available: <u>http://www.gulfspillrestoration.noaa.gov/</u>

Enwright, N.M., W.M. SooHoo, J.L. Dugas, C. Laurenzano, D.M. Lee, C.P. Conzelmann, K. Mouton, and S.J. Stelly. In Press. Louisiana Barrier Island Comprehensive Monitoring Program: Mapping habitats in beach-dune environments along the Louisiana Coast, 2008 and 2015-2016. U.S. Geological Survey Open-File Report

Folse, T.M., L. A. Sharp, J. L. West, M. K. Hymel, J. P. Troutman, T. E. McGinnis, D. Weifenbach, W. M. Boshart, L. B. Rodrigue, D. C. Richardii, W. B. Wood, and C. M. Miller. 2018., A Standard Operating Procedures Manual for the Coastwide Reference Monitoring System-Wetlands: Methods for Site Establishment, Data Collection, and Quality Assurance/Quality Control. Louisiana Coastal Protection and Restoration Authority. Baton Rouge, LA. 226 pp.

Hester, M.W and J.M. Willis. 2015. Proposed Standard Operating Procedures Manual for Louisiana Barrier Island Plant Communities Sampling. Retrieved from https://cims.coastal.louisiana.gov/RecordDetail.aspx?Root=0&sid=14603.

Kindinger, J.L., Buster, N.A., Flocks, J.G., Bernier, J.C., and Kulp, M.A., 2013. Louisiana Barrier Island Comprehensive Monitoring (BICM) Program Summary Report: Data and Analyses 2006 through 2010. U.S. Geological Survey Open-File report 2013-1083. 86pp.

Louisiana TIG. 2017. Louisiana Trustee Implementation Group Final Restoration Plan #1: Restoration of Wetlands, Coastal, and Nearshore Habitats; Habitat Projects on Federally Managed Lands; and Birds. Retrieved from https://la-dwh.com/restoration-plans/.

Pastorok, R.A.; MacDonald, A.; Sampson, J.R.; Wilber, P.; Yozzo, D.J.; Titre, J.P. (1997) An ecological decision framework for environmental restoration projects. Ecological Engineering. 9(1-2):89-107.

Steyer, G.D., C. E. Sasser, J. M. Visser, E. M. Swensen, J. A. Nyman, and R. C. Raynie. 2003. A proposed coast-wide reference monitoring system for evaluating wetland restoration trajectories in Louisiana. Environmental Monitoring and Assessment 81:107-117.

The Water Institute of the Gulf. 2019. Louisiana Adaptive Management Status and Improvement Report: Vision and Recommendations. Prepared for the Coastal Protection and Restoration Authority (CPRA) and the Louisiana Trustee Implementation Group (LA TIG), funded by the LA TIG. Task Order 50.2, Contract No. 2503-12-58 Baton Rouge, LA (202 pp).

Williams, B.K. (2011) Adaptive management of natural resources – framework and issues. Journal of Environmental Management. 92(5): 1346-1353.

## 12 MAM Plan Revision History

Old Version #	Revision Date	Changes Made	Reason for Change	New Version #

Page **20** of **20** 

Page intentionally left blank.

# Monitoring and Adaptive Management Plan for *Deepwater Horizon* NRDA Project:

## GOLDEN TRIANGLE MARSH CREATION PROJECT (PO-0163)

Prepared by: Todd Folse, Coastal Protection and Restoration Authority of Louisiana

Draft Version Date: 10/2/2019

## Table of Contents

1	I	Intro	oduct	ion3
	1.1	L	Proj	ect Overview
	1.2	2	Rest	oration Type Goals and Project Restoration Objectives5
		1.2.:	1	Restoration Type Goals
		1.2.2	2	Project Restoration Objectives
	1.3	3	Con	ceptual Setting
		1.3.	1	Potential Sources of Uncertainty
2	I	Proj	ect N	1onitoring7
3	,	Ada	ptive	Management
4	I	Eval	uatio	n11
5	I	Proj	ect-L	evel Decisions: Performance Criteria and Potential Correction Actions
6	I	Mor	nitori	ng Schedule14
7	I	Data	a Mar	nagement14
	7.1	L	Data	Description
	7.2	2	Data	a Review and Clearance15
	7.3	3	Data	a Storage and Accessibility15
	7.4	1	Data	a Sharing15
8	I	Rep	orting	g15
9	I	Role	es and	Responsibilities
1(	C	N	lonito	pring and Adaptive Management Budget16
1	1	R	efere	nces16
1	2	N	1AM I	Plan Revision History

## 1 Introduction

The Deepwater Horizon (DWH) Louisiana Trustee Implementation Group (TIG)<sup>1</sup> developed this Monitoring and Adaptive Management (MAM) Plan (Plan) for the <u>Golden Triangle Marsh Creation</u> <u>Project</u> (Project) which was engineered and designed utilizing funds from the Resources and Ecosystems Sustainability, Tourist Opportunities, and Revived Economies of the Gulf Coast States Act (RESTORE Act). This Project will be constructed using funds associated with the Natural Resource Damage Assessment (NRDA). The purpose of this MAM Plan is to identify monitoring activities that will be conducted to evaluate and document restoration effectiveness, including performance criteria for determining restoration success or need for interim corrective action (15 CFR 990.55(b)(1)(vii)). Where applicable, the MAM Plan identifies key sources of project uncertainty and incorporates monitoring data and decision points that address these uncertainties to ensure that restoration objectives are met, and project benefits are maximized. It also establishes a decision-making process for making adjustments where needed.

There are three primary purposes for MAM Plans:

- 1. Identify and document how restoration managers will measure and track progress towards achieving restoration goals and objectives;
- Increase the likelihood of successful implementation through identification, before a project begins, of potential corrective actions that could be undertaken if the project does not proceed as expected;
- 3. Ensure the capture, in a systematic way, of lessons learned or new information acquired that can be incorporated into future project selection, design, and implementation.

The MAM Plan is a living document and will be updated at the end of construction, just prior to the implementation of the monitoring activity in order to provide more specificity and to incorporate any changes that may have occurred during final engineering and design and/or construction. The MAM Plan may also be updated during the monitoring phase of the project, as needed, to reflect changing conditions and/or new information. For example, the MAM Plan may need to be revised should the project design change, if initial data analysis indicates that the sampling design requires adjustment, or if any uncertainties are resolved or new uncertainties are identified during project implementation and monitoring. Any future revisions to the MAM Plan will be made publicly available through the

<sup>&</sup>lt;sup>1</sup> The LA TIG includes the following members: Louisiana State Trustees include the Louisiana Coastal Protection and Restoration Authority (CPRA); Louisiana Department of Environmental Quality (LDEQ); Louisiana Department of Wildlife and Fisheries (LDWF); and Louisiana Department of Natural Resources (LDNR); Louisiana Oil Spill Coordinator's Office (LOSCO).Federal Trustees include Department of the Interior (DOI), the National Oceanic and Atmospheric Administration (NOAA), United States Environmental Protection Agency (USEPA), and United States Department of Agriculture (USDA).

Restoration Portal (https://www.diver.orr.noaa.gov/web/guest/home) and accessible through the Deepwater Horizon NRDA Trustees website (http://www.restoration.noaa.gov/dwh/storymap/).

## 1.1 Project Overview

The Golden Triangle Marsh Creation Project is located in Orleans Parish, Louisiana on the northwest side of Lake Borgne, south of the Gulf Intracoastal Waterway (GIWW), and east of the Inner Harbor Channel (INHC) surge barrier and the Mississippi River Gulf Outlet (MRGO) (**Figure 1**). The approximate coordinates of the center of the project area are X = 3,746,352.1, Y = 554,525.1 (North American Datum of 1983 Louisiana State Plane, South Zone, U.S. survey feet). The <u>Project's</u> selected alternative for construction features three (3) marsh creation cells totaling approximately 774 acres of degraded intertidal marsh and approximately 45,000 linear feet of containment dikes. The borrow area is located south of Chef Pass in the northeastern section of Lake Borgne. The constructed target marsh elevation is +2.5 feet NAVD88. This elevation was chosen in order to maximize the time that the marsh elevation is located in the intertidal range. Upon completion of the project, suitable native herbaceous vegetation is expected to naturally become established within the first few years. However, vegetative plantings on the marsh platform may occur if natural succession does not occur as anticipated. The project is currently in the engineering and design phase and a 95% Design Report has been drafted.

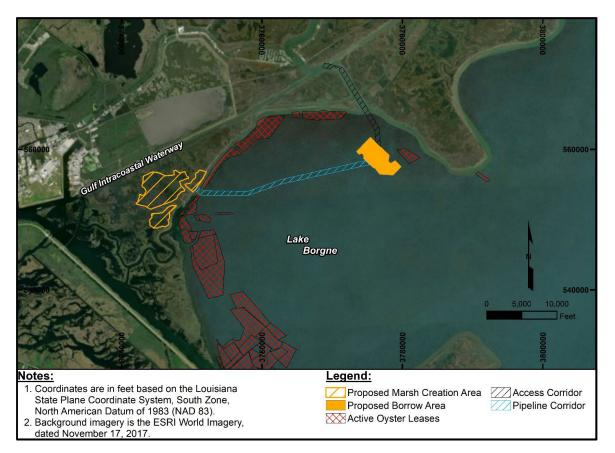


Figure 1. Project location map including the marsh restoration site, borrow area, and pipeline corridor (APTIM 2019).

The project is being implemented as restoration for the *Deepwater Horizon* oil spill (DWH oil spill) Natural Resource Damage Assessment (NRDA), consistent with the Final Programmatic Damage Assessment and Restoration Plan and Final Programmatic Environmental Impact Statement (Final PDARP/PEIS) (Deepwater Horizon Natural Resource Damage Assessment Trustees. 2016).

- **Programmatic Goal:** Restore and Conserve Habitat
- **Restoration Type:** Wetlands, Coastal, and Nearshore Habitats
- **Restoration Approach:** Create, Restore, and Enhance Coastal Wetlands
- **Restoration Technique:** Create or enhance coastal wetlands through placement of dredged material
- Trustee Implementation Group: Louisiana TIG
- **Restoration Plan:** Deepwater Horizon Oil Spill Louisiana Trustee Implementation Group Draft Restoration Plan and Environmental Assessment #6: Restore and Conserve Wetlands, Coastal, and Nearshore Habitat

The implementing state trustee is the Coastal Protection and Restoration Authority (CPRA) of Louisiana. The lead federal trustee is the United States Department of Environmental Protection Agency.

## **1.2** Restoration Type Goals and Project Restoration Objectives

The goal for this Project is to create and restore wetlands, coastal and nearshore habitats in the Louisiana Restoration Area specifically in the area known as the Golden Triangle area within the Pontchartrain Basin. This area has been degraded due to eustatic sea-level rise, high subsidence rates, diminished sediment re-nourishment, and extreme storm events. In restoring these coastal habitats, the Trustees envision that the Project will compensate, in part, for wetlands, coastal and nearshore habitat losses associated with the DWH oil spill.

## 1.2.1 Restoration Type Goals

As summarized in the PDARP/PEIS, Chapter 5, the restoration goals for injuries to coastal habitats are as follows:

- Restore a variety of interspersed and ecologically connected coastal habitats in each of the five Gulf states to maintain ecosystem diversity, with particular focus on maximizing ecological functions for the range of resources injured by the spill.
- Restore for injuries to habitats in the geographic areas where the injuries occurred, while considering approaches that provide resiliency and sustainability.
- Restore habitats in appropriate combinations for any given geographic area.

## 1.2.2 Project Restoration Objectives

To help meet the restoration goals for injuries to coastal habitats, the project restoration objective is to create approximately 774 acres of new marsh habitat in the Golden Triangle area of the Pontchartrain Basin, which has been degraded due to sea-level rise, high subsidence rates, diminished sediment supply, and extreme storm events. The degree to which this restoration objective is met will be evaluated via measurements of the following parameters:

• Parameter #1: Spatial Extent (acres) of marsh creation

- Parameter #2: Elevation of marsh
- Parameter #3: Vegetative Cover
- Parameter #4: Invasive Species Cover

These parameters will be monitored according to the monitoring schedule summarized in Section 2.

Throughout the design process, project team members, including the CPRA, the National Oceanic and Atmospheric Administration (NOAA), and the USFWS will have the opportunity to refine design parameters as additional information becomes available. Performance criteria will be identified/implemented to determine restoration success or the need for corrective action in accordance with 15 CFR 990.55(b)(1)(vii)). Specific, measurable performance criteria are defined for monitoring parameters associated with each of the restoration objectives in Section 5.0.

## 1.3 Conceptual Setting

The Golden Triangle Project is located in Orleans Parish, Louisiana on the northwest side of Lake Borgne, south of the GIWW, and east of the INHC surge barrier and the MRGO. Historically, the marshes in this part of Louisiana received freshwater, nutrients and sediments from the Mississippi River through distributary channels and overbank flooding events. However, the Mississippi River levees have isolated these wetlands from these replenishing sediments; combined with coastal erosion and sea level rise, these factors have caused significant degradation of these marshes. Marsh creation projects like the one proposed here could help to build and maintain these habitats through time. Additional information about the conceptual setting for the Golden Triangle project is summarized in Section 3.2.2 of this RP/EA and is incorporated here by reference.

## 1.3.1 Potential Sources of Uncertainty

Although the likelihood of project success is evaluated under the OPA regulations (15 CFR § 990.54(a)(3)), uncertainties may exist regarding how to best implement projects to achieve the greatest benefits for the injured resources. These uncertainties may arise from an incomplete understanding of the current conceptual setting; from unknown conditions in the future; or from project elements that do not perform as anticipated (e.g., sediment compaction or vegetation success). For the Golden Triangle marsh creation project, the uncertainties summarized in **Table 1** could affect project success, and could therefore be key drivers of corrective actions or adaptive management decisions. Sections 2 through 3 summarize project monitoring protocols and describe how this information will be used to inform adaptive management to address these uncertainties.

Potential uncertainties are defined as those that may affect the ability to achieve stated project restoration objective(s). To aid in the identification of uncertainties, Trustees utilized a variety of sources, including but not limited to PDARP/PEIS Restoration Type MAM sections (Deepwater Horizon Natural Resource Damage Assessment Trustees. 2016), Monitoring and Adaptive Management Procedures and Guidelines Manual Version 1.0 (*Deepwater Horizon* (DWH) Natural Resource Damage Assessment Trustees. Select monitoring activities can then be implemented to inform these uncertainties and to select appropriate corrective actions in the event the Project is not meeting its performance criteria (**Table 1**).

### **Table 1. Key Uncertainties**

Reference Number	Key Uncertainty	Description on How the Uncertainty Could Impact Project Success and/or Decision-making
1	Sea level rise and subsidence	Increased flooding of the marsh platform would reduce the growth and cover of herbaceous plant species and increase the coverage of submerged aquatic species or increase the open-water area.
2	Sediment compaction	Unpredicted compaction may lower the elevation of the marsh platform causing it to become subtidal earlier in the project life
3	Success of vegetation establishment/plantings	Lack of vegetation establishment/planting success would limit or delay the creation of the desired habitat.
4	Herbivory	Young tender plants, either through natural succession or vegetative plantings, are desired by some species as a source of food. Herbivory may cause the increase of planting efforts by requiring devices to reduce plant consumption. Also, would delay the establishment of vegetation and habitat creation.
51	Impact on Gulf Sturgeon	Dredging will take place in Critical Habitat for Gulf Sturgeon. It is not known whether Gulf Sturgeon use these areas for foraging for benthic prey. Furthermore, it is not known whether borrow areas will alter water quality conditions relative to undisturbed areas or the long term impacts to substrate composition and/or benthic invertebrates.

<sup>1</sup> Data collected from the Lake Borgne Marsh Creation Project – Increment 1 project will assist in determining utilization of the borrow area by Gulf Sturgeon. Additional monitoring under this Plan may be implemented as a result of data collected from the Lake Borgne Marsh Creation Project – Increment 1 project.

## 2 Project Monitoring

The MAM Plan was developed to evaluate project performance, key uncertainties, and potential corrective actions, if needed, for the first 5 years after the project's construction. The data collected during this 5 year period will also be used to predict the project's performance during the remaining 15 years of the project's design life. For each of the identified monitoring parameters, information is provided as to their intended purpose (e.g., monitor progress toward meeting one or more of the restoration objectives, support adaptive management of the project, etc.), monitoring methods, timing and frequency, duration, sample size, and sites. Further, these parameters will be monitored to demonstrate how the restoration project is trending toward the performance criteria and to inform the need for corrective actions (see Section 5, Project-Level Decisions).

The Monitoring and Adaptive Management Procedures and Guidelines Manual Version 1.0 (Deepwater Horizon (DWH) Natural Resource Damage Assessment Trustees. 2017) recommends project-level monitoring be conducted at reference or control sites. The CPRA currently maintains a monitoring program that provides ecological data and research to support the planning, design, construction, evaluation, and adaptive management of Louisiana's wetland restoration projects (Folse et al. 2018).

This Coast-wide Reference Monitoring System-Wetlands (CRMS) was developed and implemented to improve the monitoring program's effectiveness in evaluating individual restoration projects, as well as the combined effects of multiple projects by providing a network of reference sites where data are collected on a regular basis (Steyer et al. 2003). There are seven (7) CRMS-Wetland sites: CRMS4107, CRMS3650, CRMS0002, CRMS3626, CRMS3641, CRMS3664, and CRMS3639, located between 2.5 and 10 miles of the Project which provide data since 2006. Vegetation and hydrologic data along with land/water analysis data from the CRMS program will be examined for comparative purposes inside and outside the project area in similar marsh habitats.

Though additional measures may be implemented to more fully characterize the Project's effectiveness, the LA TIG proposes the continued implementation of proven and established monitoring methodologies to monitor project success:

- Parameter #1: Spatial Extent (acres) of marsh creation
  - Purpose(s): To determine how many acres met the marsh platform elevation at the end of construction criteria per the engineering and design requirements and how many acres of supratidal, intertidal, and subtidal marsh habitat developed/exist at years (YRs) 3 and 5 post-construction (APTIM 2019)
  - b) Method(s): Acquire and orthorectify high-resolution, near-vertical aerial imagery; collect topographic survey data using Real-Time Kinematic (RTK) Global Positioning System (GPS) and/or Light Detection and Ranging (LiDAR) technology or an equivalent methodology
  - c) Timing, Frequency, and Duration: YR 0 immediate post-construction/as-built will occur soon after construction activities conclude; Years (YRs) 3 and 5 post-construction - will occur during the Fall of the respective years
  - d) Sample Size: Aerial imagery will be acquired for the entire project area and some surrounding areas; RTK would be acquired over the entire project area using transect spacing of 500 feet for YRs 0 and 5 and 1,000 feet for YR 3, elevation will be collected approximately every 50 feet along the transect, transects will be the same for YRs 0 and 5 and every other for YR 3; LiDAR would cover the entire project area
  - e) Sites: Slightly larger than project area
- Parameter #2: Elevation of marsh
  - a) Purpose: To determine that the average elevation is achieved per the design specifications for construction and to verify the elevation of the sediment is as expected per the design curves in the final design report at YRs 3 and 5 post-construction.
  - b) Method: LiDAR and/or RTK topographic surveys
  - c) Timing, Frequency, and Duration: Surveys will be conducted during construction (before and after sediment placement) and at YRs 0, 3, and 5 post-construction.
  - d) Sample Size: Construction surveys will be conducted on transects spaced every 250 feet apart or as specified in the construction documents. YR 0 would utilize LiDAR depending of vegetative cover and consolidation of sediments. RTK transects would be spaced 500 feet at

YRs 0 and 5 and 1,000 feet at YR 3. Elevation points would be collected approximately every 50 feet along the transect, transects would be the same for YRs 0 and 5 and every other for YR 3.

- e) Sites: Slightly larger than project area
- Parameter #3: Vegetative Cover
  - a) Purpose: To determine the vegetative percent cover in the marsh
  - b) Method: Ocular estimates of percent cover of each species identified, height measurements of the dominant species, and percent cover of the carpet, herbaceous, shrub, and tree layers, if present, within a 2 meter by 2 meter plot (Folse et al. 2018) randomly placed along elevation transects throughout the project area.
  - c) Timing, Frequency, and Duration: YR 1 after first growing season (if sediment consolidation allows access), YRs 3 and 5 post-construction. Sampling will occur between mid-August and mid-November with the target being September/October.
  - d) Sample Size: To be determined
  - e) Sites: Project area; CRMS sites and restoration projects having similar habitats will be used as references
- Parameter #4: Invasive Species Cover
  - a) Purpose: To determine invasive specie(s) percent cover
  - b) Method: Ocular estimates of percent cover of each species identified, height measurements of the dominant species, and percent cover of the carpet, herbaceous, shrub, and tree layers, if present, within a 2 meter by 2 meter plot (Folse et al. 2018) randomly placed along transects through the project area; same plots as Parameter #3: Vegetative Cover
  - c) Timing, Frequency, and Duration: Same as Parameter #3: Vegetative Cover
  - d) Sample Size: To be determined
  - e) Sites: Project area; CRMS sites and restoration projects having similar habitats will be used as references

## 3 Adaptive Management

Monitoring information collected at the project-level can be used to adaptively manage the project to improve restoration outcomes. Within the LA TIG, an adaptive management framework has been developed that identifies and characterizes the four main phases and is illustrated within a representative management cycle (**Figure 2**).

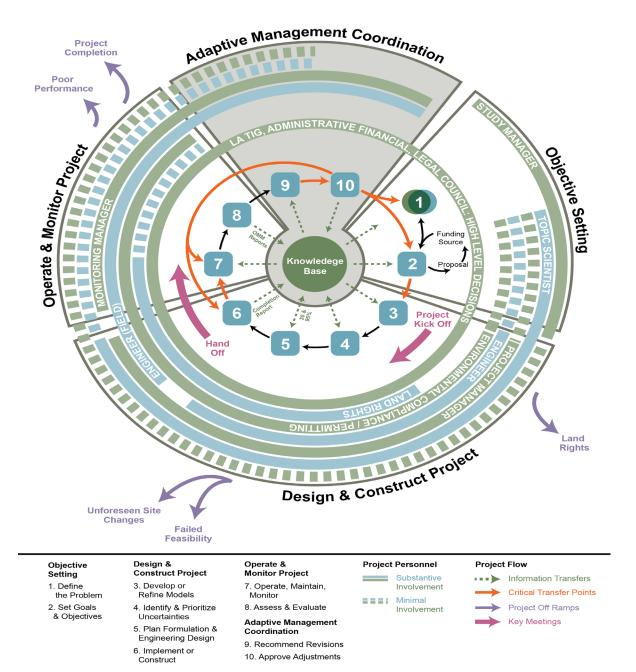


Figure 2. LA TIG Adaptive Management Cycle (Source: The Water Institute of the Gulf. 2019)

1. <u>Objective-Setting Phase</u>: Problem is identified or defined and project goals and objectives are established based on multiple sources, including lessons learned, data and associated synthesis, and applied research from previous projects and from the knowledge base as a whole. For the Golden Triangle Marsh Creation project, the goal setting phase is already complete – the problem of marsh loss has been defined through the PDARP/PEIS as well as through Louisiana's Coastal Master Plan process, and the goals and objectives of restoration are as described in the restoration plan that accompanies this MAM Plan.

- 2. <u>Design and Construct Phase</u>: Project advances through select steps, including model development or refinement, identification and prioritization of uncertainties, plan formulation, engineering, design, and project construction. For this project, the elements of a preliminary design have already been described within the Restoration Plan, incorporating available data on water depths, intertidal range for nearby marsh, and local subsidence rates. As the project advances to more advanced phases, the design may be modified as needed to incorporate any new information that could affect the preliminary design.
- 3. <u>Operate and Monitor Phase</u>: Project's operations, maintenance, and monitoring plans are developed and project assessment and evaluation criteria are identified. Note that for this and other marsh creation projects, the opportunities for adaptive management post-construction may in some cases be limited. For example, if the marsh platform does not achieve the proper elevation post-settlement, re-mobilizing a dredge to modify the marsh platform elevation is generally cost-prohibitive. However, supplemental vegetative plantings can be used to improve vegetative cover if the marsh platform is already at the proper elevation.
- 4. <u>Adaptive Management Coordination Phase</u>: Encompasses steps for recommending and approving project revisions so that revisions can achieve one or both of the following:
  - Result in alterations and redesign of project elements or changes to project operation
  - Provide input to either the understanding of the overall problem statements or the refinement of attainable or realistic goals and objectives for future projects

Where gaps in scientific understanding exist, project information collected (see Section 2, Project Monitoring) and evaluated (see Section 4, Evaluation) may be utilized by the LA TIG to reduce key uncertainties and/or other analyses that inform the selection, design, and optimization of future restoration projects (Framework).

## 4 Evaluation

Evaluation of monitoring data is needed to assess the project implementation and performance in meeting restoration objectives, resolving uncertainties to increase understanding, and determining whether corrective actions are needed.

As part of the larger decision-making context, the evaluation of monitoring data from individual projects could also be compiled and assessed at the restoration type and LA TIG level, and the results would be used to update the knowledge base to inform decisions such as future LA TIG project prioritization and selection, implementation techniques, and the identification of critical uncertainties. Reports, presentations, and/or lesson learned meetings are potential avenues of transferring information to the LATIG and other agency personnel about project performance.

The results of these analyses would be used to answer the following questions and included within the reports described in Section 8 of this plan:

- Were the project restoration objectives achieved? If not, is there a reason why they were not met?
- Did the restoration project produce unanticipated effects?

- Were there unanticipated events unrelated to the restoration project that potentially affected the monitoring results (e.g., hurricanes)?
- Were any of the uncertainties identified prior to project implementation resolved?
- Were any new uncertainties identified?

Proposed analysis methods are grouped by monitoring parameters:

## Parameter #1: Spatial Extent (acres) of marsh creation

Analysis: As-built (YR 0) aerial imagery and elevation data sets collected for the project will be used to determine the spatial extent of that which was constructed and if it met the construction requirements. Aerial imagery, elevation, and/or vegetation data sets collected in YRs 3 and 5 will be analyzed to determine marsh habitat development and evolution. Aerial imagery will be analyzed for land – water composition. Vegetation data will be used to determine habitat types and species composition of the land portion of the project. Elevation data will be used to determine the average depth of water and the average elevation of the land/marsh habitat.

### Parameter #2: Elevation of marsh

Analysis: The project's Final Design Report will establish the desired elevation of each feature in order for appropriate herbaceous species to colonize and create marsh habitat. Data will be analyzed for the average elevation in each habitat. Other mapping products such as triangulated irregular network (TIN) models could be generated in Geographical Information System (GIS) software packages along with digital elevation models (DEM) to show the elevation across the project area. Over time, differences amongst the individual models would show elevation changes.

The constructed target elevations for marsh will be determined using the methodology(ies) in CPRA's Marsh Creation Design Guidelines (2017). These elevations use various data sources such as water elevation, sea-level rise, and subsidence. At YRs 3 and 5, data will be analyzed using the same methods and updated data (current water elevations and habitat elevations) to determine if the habitat is within the optimal marsh inundation ranges for habitat development. The same water level gauges used in the Final Design Report will be used for YRs 3 and 5, if still active.

The average elevation will be determined using YRs 3 and 5 data sets to determine if these elevations are as predicted in the project settlement curves that will be published in the Final Design Report.

### Parameter #3: Vegetative Cover

Analysis: General descriptive statistical analyses may include, but are not limited to, averages/means of the overall total cover by herbaceous species and/or shrubs (marsh); percent cover of species; and/or average height of dominant/species. After each data collection effort, all collected and analyzed data will be evaluated to determine existing habitat type. After multiple data collection efforts, comparisons between each time period will be assessed to determine the evolution of the habitat. Data from CRMS sites in the vicinity, within the basin, and coast-wide of similar habitats may be analyzed for comparative

performance purposes. Data from other marsh creation projects using borrow material from lakes and bays and in the same habitat type across Louisiana will be examined for performance comparisons.

## Parameter #4: Invasive Species Cover

Analysis: Data sets will be examined for invasive species. If invasive species are identified within the data set, the average percent cover will be calculated.

## 5 Project-Level Decisions: Performance Criteria and Potential Correction Actions

The LA TIG describes how updated knowledge gained from the evaluation of monitoring data will be used at the project-level to determine whether the Project is considered successful or whether corrective actions are needed. A project may not be achieving its intended objectives because of previously identified key uncertainties, unanticipated consequences, previously unknown conditions, or unanticipated environmental drivers. The decision to implement (or not implement) corrective actions is one type of decision within the larger adaptive management decision-making framework.

Learning through monitoring allows for corrective actions to be made to achieve desired outcomes. **Table 2** identifies performance criteria, monitoring parameters, and potential corrective actions that could be taken if the performance criteria are not met (as defined in NRDA regulations (15 CFR 990.55(b)(1)(vii)). This table should not be considered all encompassing; rather, it represents a listing of potential actions for each individual parameter to be considered if the Project is not performing as expected once implemented. Other corrective actions may be identified post-implementation and included in an operations and maintenance (O&M) plan. The decision of whether or not a corrective action should be implemented for the Project should consider the overall outcomes of the restoration project (i.e., looking at the combined evaluation of multiple performance criteria) in order to understand why project performance deviates from the predicted or anticipated outcome. Corrective action may not be taken in all cases based on such considerations. The knowledge gained from this process could also inform future restoration decisions such as the selection, design, and implementation of similar projects.

Monitoring Parameter	Final Performance Criteria Used to Determine Project Success	Potential Corrective Actions
Spatial Extent	There will be no more than the equivalent of 0.87% annual land loss rate between year 0 and 5 post- construction. <sup>1</sup>	Planting of appropriate species and/or addition of sediment
Elevation	The target elevations stated in the Final Design Report a the time of construction. <sup>2</sup>	Addition or regrading of sediments
Vegetative Cover	Average live vegetative cover is equal to or greater than 65% at Year 5	Planting of herbaceous species
Invasive Species Cover	Average live cover of invasive species is not greater than 25% at Year 5.	Mechanical removal or herbicide application

## Table 2. List of Project Monitoring Parameters, Performance Criteria, and Potential Corrective Actions

<sup>1</sup> The land loss rate of 0.87% was determined by comparing the aerial imagery from 1976 to 2017 of the project area (Source: Draft 95% Design Report for the Golden Triangle Marsh Creation Project by APTIM in March 2019). <sup>2</sup> The project is currently gathering data to make the final determination. The Final Design Report is scheduled for late 2019.

#### **Monitoring Schedule** 6

The project monitoring schedule (**Table 3**) is separated by monitoring activities. Pre-execution monitoring will occur before any project construction activities occur, if applicable. Execution of monitoring will occur when the construction activities have been deemed complete. Performance monitoring will occur in the years following construction (YRs 0-5).

Table 3. Monitoring Schedule										
Monitoring Parameters	Monitoring Time Frame									
	Pre-Execution Monitoring	Execution Monitoring (initial)	P		cution M on-going					
	Year -1	As-built (Year 0)	Year 1	Year 2	Year 3	Year 4				
Vegetation Survey			Х		Х					
Elevation Survey		Х			Х					

Х

ng

Year 5 Х Х

Х

## T/

Note: X are required data acquisitions; O are optional.

#### **Data Management** 7

Aerial Imagery Acquisition

#### 7.1 **Data Description**

To the extent practicable, all environmental and biological data generated during monitoring activities will be documented using standardized field datasheets. If standardized datasheets are unavailable or not readily amendable to record project-specific data, then project-specific datasheets will be drafted prior to conducting any project monitoring activities. Original hard copy datasheets and notebooks and photographs will be retained by the implementing Trustee.

Х

0

Ο

Х

0

Relevant project data that are handwritten on hard copy datasheets or notebooks will be transcribed (entered) into standard digital format. All field datasheets and notebook entries will be scanned to PDF files. Electronic data files should be named with the date on which the file was created and should include a ReadMe file that describes when the file was created and by whom and any explanatory notes on the file contents. If a data file is revised, a new copy should be made and the original preserved.

All data will have properly documented FGDC/ISO metadata, a data dictionary (defines codes and fields used in the dataset), and/or a Readme file as appropriate (e.g., how data were collected, quality assurance/quality control [QA/QC] procedures, and other information about data such as meaning, relationships to other data, origin, usage, and format—can reference different documents).

## 7.2 Data Review and Clearance

Data will be reviewed for QA/QC in accordance with the *Monitoring and Adaptive Management Procedures and Guidelines Manual Version 1.0* (DWH Natural Resource Damage Assessment Trustees. 2017), and any errors in transcription will be corrected. Implementing Trustees will verify and validate data and information and will ensure that all data are entered or converted into agreed upon/commonly used digital format and labeled with metadata following FGDC/ISO standards to the extent practicable and in accordance with implementing Trustee agency requirements.

After all identified errors are addressed, data are considered to be cleared. The implementing Trustee will give the other LA TIG members time to review the data before making such information publicly available (as described below). Before submitting the monitoring data and information package, co-implementing Trustees shall confirm with one another that the package is approved for submission.

## 7.3 Data Storage and Accessibility

Once data have been cleared, they will be submitted to the Restoration Portal.

Trustees will provide DWH NRDA MAM data and information to the Restoration Portal as soon as possible and no more than 1 year from when data are collected.

## 7.4 Data Sharing

Data will be made publicly available in accordance with the Federal Open Data Policy through the DIVER Explorer Interface within 1 year of when the data collection occurred. Also, data will be made available through the Coastal Protection and Restoration Authority's Coastal Information Management System (CIMS) database (<u>https://cims.coastal.louisiana.gov/default.aspx</u>). Larger datasets such as LiDAR will be made available through portals appropriate for handling the associated file sizes.

## 8 Reporting

Based on the project monitoring schedule (Section 6), associated reporting will be submitted in postconstruction YRs 2, 4, and 6 which represents one year after data collection efforts in YRs 1, 3, and 5. Each of these reports will primarily focus on answering the questions presented in Section 4, Evaluation.

The YR 1 and 3 reports will be progress reports. The YR 5 report will be a comprehensive report and answer whether or not the project met each of the performance criteria (PC). If the project did not meet a PC, then an explanation will be provided. For each report, if corrective actions are required then a corrective action plan would be generated and variables would continue to be monitored.

The reports will follow the template recommended in the most recent version of the *Monitoring and Adaptive Management Procedures and Guidelines Manual* which is currently *Version 1.0* (*Deepwater Horizon* (DWH) Natural Resource Damage Assessment Trustees. 2017), Appendix D. MAM reports and lessons learned from the monitoring activities will be disseminated to the LA TIG through relevant portals, and information will be more broadly disseminated at conferences to reach a larger audience.

## 9 Roles and Responsibilities

The LA TIG is responsible for addressing MAM objectives that pertain to their restoration activities and for communicating information to the Trustee Council or Cross-LA TIG MAM work group. CPRA is the implementing Trustee for the project. The U.S. Environmental Protection Agency will be the lead federal agency for conducting the environmental evaluation review for implementation. The implementing Trustees' roles include:

- Data collection
- Data analysis
- Report composition
- Ensuring corrective action activities are performed, if necessary
- Providing project progress information to the LA TIG

## 10 Monitoring and Adaptive Management Budget

The overall budget for the project monitoring and adaptive management plan is \$950,000 and covers the activities identified in Table 3 as well as data analysis, report composition, and project management.

## 11 References

APTIM Environmental & Infrastructure, LLC. 2019. Golden Triangle Marsh Creation Project Engineering and Design Services (PO-0163) Draft 95% Design Report. Baton Rouge, LA. 143pp.

Coastal Protection and Restoration Authority of Louisiana. 2017. Marsh Creation Design Guidelines – Marsh Creation Projects. Retrieved from https://cims.coastal.louisiana.gov/RecordDetail.aspx?Root=0&sid=21477#.

Deepwater Horizon Natural Resource Damage Assessment Trustees. 2016. Deepwater Horizon oil spill: Final Programmatic Damage Assessment and Restoration Plan and Final Programmatic Environmental Impact Statement. Retrieved from http://www.gulfspillrestoration.noaa.gov/restoration-planning/gulfplan

Deepwater Horizon (DWH) Natural Resource Damage Assessment Trustees. 2017. Monitoring and Adaptive Management Procedures and Guidelines Manual Version 1.0. Appendix to the Trustee Council Standard Operating Procedures for Implementation of the Natural Resource Restoration for the DWH Oil Spill. December. Available: http://www.gulfspillrestoration.noaa.gov/

Folse, T.M., L. A. Sharp, J. L. West, M. K. Hymel, J. P. Troutman, T. E. McGinnis, D. Weifenbach, W. M. Boshart, L. B. Rodrigue, D. C. Richardii, W. B. Wood, and C. M. Miller. 2018., A Standard Operating Procedures Manual for the Coastwide Reference Monitoring System-Wetlands: Methods for Site

Establishment, Data Collection, and Quality Assurance/Quality Control. Louisiana Coastal Protection and Restoration Authority. Baton Rouge, LA. 226 pp.

Pastorok, R.A.; MacDonald, A.; Sampson, J.R.; Wilber, P.; Yozzo, D.J.; Titre, J.P. (1997) An ecological decision framework for environmental restoration projects. Ecological Engineering. 9(1-2):89-107.

Steyer, G.D., C. E. Sasser, J. M. Visser, E. M. Swensen, J. A. Nyman, and R. C. Raynie. 2003. A proposed coast-wide reference monitoring system for evaluating wetland restoration trajectories in Louisiana. Environmental Monitoring and Assessment 81:107-117.

The Water Institute of the Gulf. 2019. Louisiana Adaptive Management Status and Improvement Report: Vision and Recommendations. Prepared for the Coastal Protection and Restoration Authority (CPRA) and the Louisiana Trustee Implementation Group (LA TIG), funded by the LA TIG. Task Order 50.2, Contract No. 2503-12-58 Baton Rouge, LA (202 pp).

Williams, B.K. (2011) Adaptive management of natural resources – framework and issues. Journal of Environmental Management. 92(5): 1346-1353.

Old Version #	Revision Date	Changes Made	Reason for Change	New Version #

## 12 MAM Plan Revision History

Page intentionally left blank.

# Monitoring and Adaptive Management Plan for *Deepwater Horizon* NRDA Project:

BILOXI MARSH LIVING SHORELINE PROJECT (PO-0174)

Prepared by: Todd Folse, Coastal Protection and Restoration Authority of Louisiana

Draft Version Date: 10/31/2019

## Table of Contents

1	I	Intro	oduct	ion 3
	1.1	_	Proj	ect Overview4
	1.2	<u>)</u>	Rest	oration Type Goals and Project Restoration Objectives5
	-	1.2.:	1	Restoration Type Goals
	-	1.2.2	2	Project Restoration Objectives6
	1.3	}	Con	ceptual Setting
	-	1.3.:	1	Potential Sources of Uncertainty6
2	I	Proj	ect N	1onitoring7
3	/	Ada	ptive	Management9
4	I	Eval	uatio	n11
5	I	Proj	ect-L	evel Decisions: Performance Criteria and Potential Correction Actions
6	I	Mor	nitorii	ng Schedule13
7	[	Data	a Mar	nagement
	7.1	_	Data	a Description14
	7.2	2	Data	a Review and Clearance
	7.3	3	Data	a Storage and Accessibility15
	7.4	ļ	Data	a Sharing15
8	I	Rep	orting	g15
9	ł	Role	es and	Responsibilities
1	C	N	lonito	pring and Adaptive Management Budget16
1	1	R	efere	nces16
1	2	N	1AM F	Plan Revision History

## 1 Introduction

The Deepwater Horizon (DWH) Louisiana Trustee Implementation Group (TIG)<sup>1</sup> developed this Monitoring and Adaptive Management Plan (MAM Plan) for the <u>Biloxi Marsh Living Shoreline Project</u> (Project) which was engineered and designed utilizing funds from the Resources and Ecosystems Sustainability, Tourist Opportunities, and Revived Economies of the Gulf Coast States Act (RESTORE Act). This Project will be constructed using funds associated with the Natural Resource Damage Assessment (NRDA). The purpose of this MAM Plan is to identify monitoring activities that will be conducted to evaluate and document restoration effectiveness, including performance criteria for determining restoration success or need for interim corrective action (15 CFR 990.55(b)(1)(vii)). Where applicable, the MAM Plan identifies key sources of project uncertainty and incorporates monitoring data and decision points that address these uncertainties to ensure that restoration objectives are met, and project benefits are maximized. It also establishes a decision-making process for making adjustments where needed.

There are three primary purposes for MAM Plans:

- 1. Identify and document how restoration managers will measure and track progress towards achieving restoration goals and objectives;
- Increase the likelihood of successful implementation through identification, before a project begins, of potential corrective actions that could be undertaken if the project does not proceed as expected;
- 3. Ensure the capture, in a systematic way, of lessons learned or new information acquired that can be incorporated into future project selection, design, and implementation.

The MAM Plan is a living document and will be updated at the end of construction just prior to the implementation of the monitoring activity in order to provide more specificity and to incorporate any changes that may have occurred during final engineering and design and/or construction. The MAM Plan may also be updated during the monitoring phase of the project as needed to reflect changing conditions and/or new information. For example, the MAM Plan may need to be revised should the project design change, if initial data analysis indicates that the sampling design requires adjustment, if any uncertainties are resolved, or new uncertainties are identified during project implementation and monitoring. Any future revisions to the MAM Plan will be made publicly available through the

<sup>&</sup>lt;sup>1</sup> The LA TIG includes the following members: : Louisiana State Trustees include the Louisiana Coastal Protection and Restoration Authority (CPRA); Louisiana Department of Environmental Quality (LDEQ); Louisiana Department of Wildlife and Fisheries (LDWF); and Louisiana Department of Natural Resources (LDNR); Louisiana Oil Spill Coordinator's Office (LOSCO).Federal Trustees include Department of the Interior (DOI), the National Oceanic and Atmospheric Administration (NOAA), United States Environmental Protection Agency (USEPA), and United States Department of Agriculture (USDA).

Restoration Portal (https://www.diver.orr.noaa.gov/web/guest/home) and accessible through the Deepwater Horizon NRDA Trustees website (http://www.restoration.noaa.gov/dwh/storymap/).

## 1.1 Project Overview

The Biloxi Marsh Living Shoreline Project is located on the coastal fringe marsh in St. Bernard Parish, Louisiana within Eloi Bay. The project area extends from Mosquito Blight Bay to the mouth of Bayou La Loutre near Lydia Point, to just west of Paulina Point (**Figure 1**). The project is anticipated to protect 11 miles of coastal fringe marsh shoreline. The project will be located adjacent to the Coastal Protection and Restoration Authority's (CPRA) Living Shoreline Demonstration (PO-0148) project and the Nature Conservancy's Lake Fortuna and Eloi Bay reefs.

Shoreline erosion by wind-driven wave action is the dominant cause of marsh loss in the project area. Because Breton Sound and Chandeleur Sound barrier islands are approximately 20 miles offshore, the barrier islands provide little protection to the estuary and fringe marsh where the project is located. These marshes function as an important storm buffer for the city of New Orleans and provide a variety of ecosystem services and important habitat for coastal species.

The project aims to create a living shoreline breakwater by placing a manufactured product, or suite of products, along the project shoreline. The bioengineered oyster reef breakwaters, which are man-made structures design to promote the formation of marsh fringe oyster reefs, will serve as an important line of defense for coastal marshes in the project area by preventing or reducing the rate of erosion along the project shoreline. It is anticipated that the project will promote self-sustaining living shoreline structures to protect approximately 11 miles of shoreline. The project will protect and restore nearshore habitat while providing oyster habitat, which plays a critical role in Louisiana's coastal ecosystem and economy. The project is currently in early engineering and design.

This project is being implemented as restoration for the *Deepwater Horizon* oil spill NRDA, consistent with the Final Programmatic Damage Assessment and Restoration Plan and Final Programmatic Environmental Impact Statement (Final PDARP/PEIS) (Deepwater Horizon [DWH] Natural Resource Damage Assessment Trustees 2016). Per the PDARP/PEIS, the proposed project falls into the following restoration categories:

- Programmatic Goal: Restore and Conserve Habitat
- **Restoration Type:** Wetlands, Coastal, and Nearshore Habitats
- **Restoration Approach:** Restore oyster reef habitat
- Restoration Technique:
- Restore oyster reef habitat by placing a manufactured product or products off the shoreline to establish a living breakwater structure
- Trustee Implementation Group: Louisiana TIG
- **Restoration Plan:** Deepwater Horizon Oil Spill Louisiana Trustee Implementation Group Draft Restoration Plan and Environmental Assessment #6: Restore and Conserve Wetlands, Coastal, and Nearshore Habitat (RP/EA #6).

The implementing state trustee is the CPRA of Louisiana. The lead federal trustee is the United States Environmental Protection Agency (EPA).



## Figure 1. Project location map.

## 1.2 Restoration Type Goals and Project Restoration Objectives

The goal for this Project is to reduce shoreline recession and enhance local oyster production through implementation of marsh-fringing, bioengineered oyster reefs in the Louisiana Restoration Area specifically in Eloi Bay within the Pontchartrain Basin. This area has been degraded due to eustatic sea-level rise, high subsidence rates, wind-driven wave action, and extreme storm events. In restoring these coastal habitats, the Trustees envision that the Project will compensate, in part, for wetlands, coastal and nearshore habitat losses associated with the DWH Oil Spill.

## 1.2.1 Restoration Type Goals

As summarized in the PDARP/PEIS, Chapter 5, the restoration goals for injuries to coastal habitats are as follows (DWH Trustees 2016):

• Restore a variety of interspersed and ecologically connected coastal habitats in each of the five Gulf States to maintain ecosystem diversity, with particular focus on maximizing ecological functions for the range of resources injured by the spill.

- Restore for injuries to habitats in the geographic areas where the injuries occurred, while considering approaches that provide resiliency and sustainability.
- Restore habitats in appropriate combinations for any given geographic area.

## 1.2.2 Project Restoration Objectives

To help meet the restoration goals for injuries to coastal habitats, the project restoration objective is to reduce shoreline recession and enhance local oyster production through implementation of marsh-fringing, bioengineered oyster reefs in Eloi Bay. The degree to which this restoration objective is met will be evaluated via measurements of the following parameters:

- Parameter #1: Shoreline Position
- Parameter #2: Elevation
- Parameter #3: Oyster Recruitment
- Parameter #4: Water Level and Salinity

These parameters will be monitored according to the monitoring schedule summarized in Section 2. Throughout the design process, the LA TIG members will have the opportunity to refine design parameters as additional information becomes available. Performance criteria will be identified/implemented to determine restoration success or the need for corrective action in accordance with 15 CFR 990.55(b)(1)(vii)). Specific, measurable performance criteria are defined for monitoring parameters associated with each of the restoration objectives in Section 5.0.

## 1.3 Conceptual Setting

The Biloxi Marsh Living Shoreline project is located in St. Bernard Parish, Louisiana along the north shore of Bay Eloi. The primary factor of land loss in this area of the parish is erosion from wind-driven waves. The shoreline protection project would intercept the wind driven waves prior to the impact with the marsh shoreline in an effort to reduce the erosion capacity of the waves thereby reducing the rate of shoreline erosion and protecting the marsh over time. Additional information about the conceptual setting for the Biloxi Marsh Living Shoreline project is summarized in Section 3.2.3 of this RP/EA, and is incorporated here by reference.

## 1.3.1 Potential Sources of Uncertainty

Although the likelihood of project success is evaluated under the OPA regulations (15 CFR § 990.54(a)(3)), uncertainties may exist regarding how to best implement projects to achieve the greatest benefits for the injured resources. Potential uncertainties are defined as those that may affect the ability to achieve stated project restoration objective(s). These uncertainties may arise from an incomplete understanding of the current conceptual setting; from unknown conditions in the future; or from project elements that do not perform as anticipated (e.g., sediment compaction or structure stability). For the project, the uncertainties summarized in **Table 1** could affect project success, and could therefore be key drivers of corrective actions or adaptive management decisions. Sections 2 through 3 summarize project monitoring data and describe how this information will be used to inform adaptive management to address these uncertainties.

To aid in the identification of uncertainties, the Trustees utilized a variety of sources, including but not limited to PDARP/PEIS Restoration Type MAM sections (DWH Natural Resource Damage Assessment Trustees 2016), Monitoring and Adaptive Management Procedures and Guidelines Manual Version 1.0 (DWH Natural Resource Damage Assessment Trustees 2017), and other documents. Select monitoring activities can then be implemented to inform these uncertainties and to select appropriate corrective actions in the event the Project is not meeting its performance criteria.

Reference Number	Key Uncertainty	Description on How the Uncertainty Could Impact Project Success and/or Decision-Making
1	Sea-level rise and subsidence	Overtopping of the artificial reef structure(s) would make the structure(s) ineffective as a shoreline protection feature
2	Soil stability	Artificial reef structures requires the soils beneath them to remain stable in order for them to remain in a functioning position
3	Oyster recruitment	The structures ability to allow oysters to settle and grow will enable the structure to function as a living reef and shoreline protection feature
4	Structure stability	The structures ability to remain functional and stable overtime while being exposed to all environmental conditions such as, but not limited to, sun, water, waves, tropical activity, and temperature.

## Table 1. Key Uncertainties

## 2 Project Monitoring

This MAM Plan was developed to evaluate project performance, key uncertainties, and potential corrective actions, if needed, for the first 10 years after the project's construction. The data collected during this 10 year period will also be used to predict the project's performance during the remaining 10 years of the project's design life. For each of the identified monitoring parameters, information is provided as to their intended purpose (e.g., monitor progress toward meeting one or more of the restoration objectives, support adaptive management of the project, etc.),), monitoring methods, timing and frequency, duration, sample size, and sites. Further, these parameters will be monitored to demonstrate how the restoration project is trending toward the performance criteria and to inform the need for corrective actions (see Section 5, Project-Level Decisions).

The *Monitoring and Adaptive Management Procedures and Guidelines Manual Version 1.0* recommends project-level monitoring be conducted both the project site and at reference or control sites (DWH NRDA Trustees 2017).

Though additional measures may be implemented to more fully characterize the Project's effectiveness, the Louisiana Trustee Implementation Group (LA TIG) proposes the continued implementation of proven and established monitoring methodologies to monitor project success, as follows:

Parameter #1: Shoreline Position

- Purpose: To document the shoreline position throughout the project life in order to determine shoreline change rates and compare to pre-project rates and engineering and design calculations.
- b) Method(s): Acquire and orthorectify high-resolution, near-vertical aerial imagery
- c) Timing, Frequency, and Duration: High-resolution, near-vertical aerial imagery will be collected prior to construction activity, at the end of construction (as-built), and years 4 and 10 post-construction. Acquisition will occur in January/February when water levels are at the lowest to ensure shoreline and structure exposure.
- d) Sample Size: Aerial imagery will be acquired for the entire project area and some surrounding areas.
- e) Sites: Entire project area and areas adjacent to project area that have no structures.
- Parameter #2: Elevation
  - a) Purpose: To determine elevation change bayward and shoreward of the artificial reef structure. To determine settlement of the structures.
  - b) Method: RTK/drone topographic and bathymetric surveys
  - c) Timing, Frequency, and Duration: Surveys will be collected in January-March of postconstruction years 0, 4, and 10.
  - f) Sample Size: RTK will be collected along 5 transects per 1,000 foot of artificial reef section. Transects will be located 50 and 200 feet from each end and the center of the section. Transects will be approximately 500 feet in length extending from about 200 feet on the marsh to 250 feet bayward of the structure. Elevations will also be captured at the base of the structure and several points on the structure. It is currently estimated that 50% of the structures will be surveyed.
  - d) Sites: Project area and reference area
- Parameter #3: Oyster recruitment
  - a) Purpose: To determine the artificial reefs ability to recruit and sustain the production of oysters through time
  - b) Method: Quarter meter sampling during low water events in the winter months, measuring number of oysters, and other encrusting organisms, and recording oyster shell heights for all counted oysters.
  - c) Timing, Frequency, and Duration: Annual sampling will occur during low water months of the year which is primarily December through February.
  - d) Sample Size: To be determined; but tentatively, 9 fetches x 5 sample locations X 2 reef sides; this will be adjusted based on final reef placement, selection of products, etc. and may increase slightly.
  - e) Sites: Project area

- Parameter #4: Water Level and Salinity
  - a) Purpose: To calculate the water elevation as it relates to the structures to determine effectiveness of the structure as a shoreline protection feature and living reef structure. To monitor salinity concentrations in the vicinity of the structures since it is a key component for oyster survival.
  - b) Method: Continuous recorder set for hour readings
  - c) Timing, Frequency, and Duration: YRs 0 10
  - d) Sample Size: One
  - e) Sites: Project area

## 3 Adaptive Management

Monitoring information collected at the project-level can be used to adaptively manage the project to improve restoration outcomes. Within the LA TIG, an adaptive management framework has been developed that identifies and characterizes the four main phases and is illustrated within a representative management cycle (**Figure 2**).

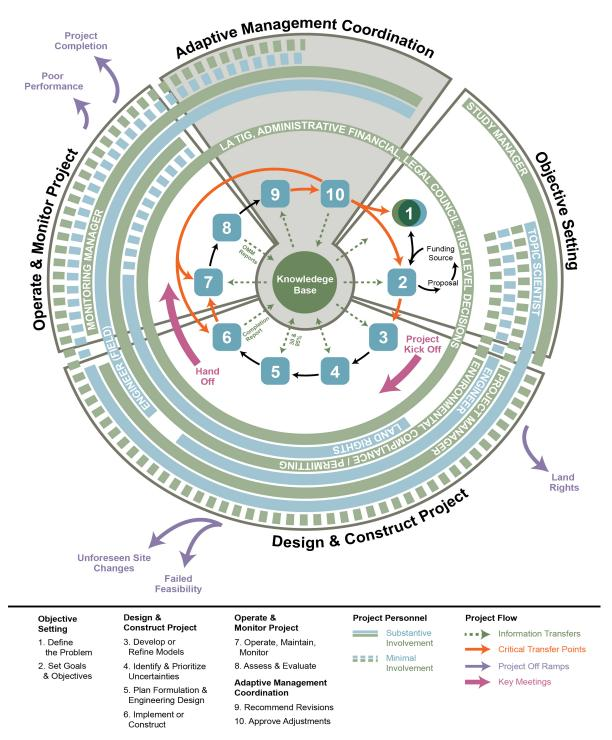


Figure 2. LA TIG Adaptive Management Cycle (Source: The Water Institute of the Gulf 2019)

 <u>Objective-Setting Phase</u>: Problem is identified or defined and project goals and objectives are established based on multiple sources, including lessons learned, data and associated synthesis, and applied research from previous projects and from the knowledge base as a whole. For the Biloxi Marsh Living Shoreline Project, the goal setting phase is already complete – the problem of marsh loss has been defined through the PDARP/PEIS as well as through Louisiana's Coastal Master Plan process, and the goals and objectives of restoration are as described in the restoration plan that accompanies this MAM plan.

- 2. <u>Design and Construct Phase</u>: Project advances through select steps, including model development or refinement, identification and prioritization of uncertainties, plan formulation, engineering, design, and project construction. For this project, the elements of a preliminary design have already been described within RP/EA #6, incorporating available data on water depths, intertidal range for nearby marsh, and local subsidence rates. As the project advances to more advanced phases, the design may be modified as needed to incorporate any new information that could affect the preliminary design.
- 3. <u>Operate and Monitor Phase</u>: Project's operations, maintenance, and monitoring plans are developed and project assessment and evaluation criteria are identified. Note that for this and other shoreline protection projects, the opportunities for adaptive management post-construction may in some cases be limited. For example, if the shoreline continues to retreat or marsh continues to subside, adjustments to the shoreline protection structures may be cost-prohibitive.
- 4. <u>Adaptive Management Coordination Phase</u>: Encompasses steps for recommending and approving project revisions so that revisions can achieve one or both of the following:
  - Result in alterations and redesign of project elements or changes to project operation.
  - Provide input to either the understanding of the overall problem statements or the refinement of attainable or realistic goals and objectives for future projects.

Where gaps in scientific understanding exist, project information collected (see Section 2, Project Monitoring) and evaluated (see Section 4, Evaluation) may be utilized by the LA TIG to reduce key uncertainties and/or other analyses that inform the selection, design, and optimization of future restoration projects (Framework).

## 4 Evaluation

Evaluation of monitoring data is needed to assess the project implementation and performance in meeting restoration objectives, resolving uncertainties to increase understanding, and determining whether corrective actions are needed.

As part of the larger decision-making context, the evaluation of monitoring data from individual projects could also be compiled and assessed at the restoration type and LA TIG level, and the results would be used to update the knowledge base to inform decisions such as future LA TIG project prioritization and selection, implementation techniques, and the identification of critical uncertainties. Reports, presentations, and/or lesson learned meetings are potential avenues of transferring information to the LATIG and other agency personnel about project performance.

The results of these analyses would be used to answer the following questions and included within the reports described in Section 8:

- Were the project restoration objectives achieved? If not, is there a reason why they were not met?
- Did the restoration project produce unanticipated effects?
- Were there unanticipated events unrelated to the restoration project that potentially affected the monitoring results (e.g., hurricanes)?
- Were any of the uncertainties identified prior to project implementation resolved?
- Were any new uncertainties identified?

Proposed analysis methods are grouped by monitoring parameters:

## Parameter #1: Shoreline Position

Analysis: All aerial imagery collected for this project or available through other sources will be used to digitize/map the existing shoreline. Comparisons between each or selected time periods will be performed. Calculations will be made to determine shoreline changes between the selected periods as well as change rates using the time each imagery was collected. Post-construction shoreline change rates will be compared to pre-construction shoreline change rates and engineering and design calculations to determine if the artificial reef structure(s) are performing as anticipated.

## Parameter #2: Elevation

Analysis: All available elevation data associated with the project will be used to determine changes in the shoreline position as a supplement to the aerial imagery mapping effort. Elevation data collected along the same transects will be compared and analyzed for changes. Elevation data will graphically displayed as profile lines to visually observe the changes amongst the different time periods. Changes may be report as elevation changes shoreward and bayward of the artificial reef structure(s).

## Parameter #3: Oyster recruitment

Analysis: Analyze oyster population demography and encrusting organisms in relation to available water quality (salinity, temperature, water level), location (leeward, windward), reef product (reef type) and reef "reach" as defined by orientation and fetch.

## Parameter #4: Water Level and Salinity

Analysis: Hourly salinity will be analyzed to determine if the salinity regime in the project area is conducive for oyster growth throughout the year. Hourly water level data will be analyzed to determine the relationship between the water surface and the artificial breakwaters as well as the marsh surface.

## 5 Project-Level Decisions: Performance Criteria and Potential Correction Actions

The LA TIG describes how updated knowledge gained from the evaluation of monitoring data will be used at the project-level to determine whether the Project is considered successful or whether corrective actions are needed. A project may not be achieving its intended objectives because of previously identified key uncertainties, unanticipated consequences, previously unknown conditions, or unanticipated environmental drivers. The decision to implement (or not implement) corrective actions is one type of decision within the larger adaptive management decision-making framework. Learning through monitoring allows for corrective actions to be made to achieve desired outcomes. Table 3 identifies performance criteria, monitoring parameters, and potential corrective actions that could be taken if the performance criteria are not met (as defined in NRDA regulations (15 CFR 990.55(b)(1)(vii)). This table should not be considered all encompassing; rather, it represents a listing of potential actions for each individual parameter to be considered if the Project is not performing as expected once implemented. Other corrective actions may be identified post-implementation and included in an operations and maintenance (O&M) plan. The decision of whether or not a corrective action should be implemented for the Project should consider the overall outcomes of the restoration project (i.e., looking at the combined evaluation of multiple performance criteria) in order to understand why project performance deviates from the predicted or anticipated outcome. Corrective action may not be taken in all cases based on such considerations. The knowledge gained from this process could also inform future restoration decisions such as the selection, design, and implementation of similar projects.

Monitoring Parameter	Final Performance Criteria Used to Determine Project Success	Potential Corrective Action(s)
Shoreline Position	Post-construction shoreline erosion rates will not exceed pre-construction shoreline erosion rates	Evaluation of project effectiveness to determine applicability on other coastal shorelines in Louisiana
Elevation	NA <sup>1</sup>	
Oysters	NA <sup>2</sup>	
Water Level and Salinity	NA <sup>3</sup>	

<sup>1</sup> Elevation is being collected as ancillary data to inform how the environment immediately adjacent to the artificial reef structure(s) are changing.

<sup>2</sup> Oyster data is being collected as ancillary data to inform if the artificial reef structure(s) are acting as a substrate for the living reef.

<sup>3</sup> Water Level and Salinity is being collected as ancillary data to ensure the salinity regime is suitable for oyster growth.

## 6 Monitoring Schedule

The project monitoring schedule (Table 4) is separated by monitoring activities. Pre-execution monitoring will occur before any project construction activities occur, if applicable. Execution of monitoring will occur when the construction activities have been deemed complete. Performance monitoring will occur in the years following construction (YRs 0-10).

## Table 4. Monitoring Schedule

Monitoring	Monitoring Time Frame											
Parameters	Pre- Execution Monitoring	Execution Monitoring (initial)										
	YR	YR	YR	YR	YR	YR	YR	YR	YR	YR	YR	YR
	-1	0	1	2	3	4	5	6	7	8	9	10
Oysters			Х	Х	Х	Х	Х	Х	Х	Х	Х	Х
Elevation			Х			Х						Х
Aerial	Х	Х	0	0	0	Х	0	0	0	0	0	Х
Imagery												
Water Level		Х	Х	Х	Х	Х	Х	Х	Х	Х	Х	Х
and Salinity												

Note: X are required data acquisitions; O are optional.

## 7 Data Management

## 7.1 Data Description

To the extent practicable, all environmental and biological data generated during monitoring activities will be documented using standardized field datasheets. If standardized datasheets are unavailable or not readily amendable to record project-specific data, then project-specific datasheets will be drafted prior to conducting any project monitoring activities. Original hard copy datasheets and notebooks and photographs will be retained by the implementing Trustee.

Relevant project data that are handwritten on hard copy datasheets or notebooks will be transcribed (entered) into standard digital format. All field datasheets and notebook entries will be scanned to PDF files. Electronic data files should be named with the date on which the file was created and should include a ReadMe file that describes when the file was created and by whom and any explanatory notes on the file contents. If a data file is revised, a new copy should be made and the original preserved.

All data will have properly documented FGDC/ISO metadata, a data dictionary (defines codes and fields used in the dataset), and/or a Readme file as appropriate (e.g., how data were collected, quality assurance/quality control [QA/QC] procedures, and other information about data such as meaning, relationships to other data, origin, usage, and format—can reference different documents).

## 7.2 Data Review and Clearance

Data will be reviewed for QA/QC in accordance with the *Monitoring and Adaptive Management Procedures and Guidelines Manual Version 1.0* (DWH Natural Resource Damage Assessment Trustees 2017), and any errors in transcription will be corrected. Implementing Trustees will verify and validate data and information and will ensure that all data are entered or converted into agreed upon/commonly used digital format and labeled with metadata following FGDC/ISO standards to the extent practicable and in accordance with implementing Trustee agency requirements.

After all identified errors are addressed, data are considered to be cleared. The implementing Trustee will give the other LA TIG members time to review the data before making such information publicly

available (as described below). Before submitting the monitoring data and information package, coimplementing Trustees shall confirm with one another that the package is approved for submission.

## 7.3 Data Storage and Accessibility

Once data have been cleared, they will be submitted to the Restoration Portal. Trustees will provide DWH NRDA MAM data and information to the Restoration Portal as soon as possible and no more than 1 year from when data are collected.

## 7.4 Data Sharing

Data will be made publicly available in accordance with the Federal Open Data Policy through the DIVER Explorer Interface within 1 year of when the data collection occurred. Also, data will be made available through the Coastal Protection and Restoration Authority's Coastal Information Management System (CIMS) database (<u>https://cims.coastal.louisiana.gov/default.aspx</u>). Larger datasets such as LiDAR will be made available through portals appropriate for handling the associated file sizes.

## 8 Reporting

Based on the project monitoring schedule (Section 4), associated reporting will be submitted in postconstruction YRs 1, 5, and 11. Each of these reports will primarily focus on answering the questions presented in Section 4, Evaluation.

The YRs 1, and 5 reports will be progress reports. The YR 11 report will be a comprehensive report and answer whether or not the project met each of the performance criteria (PC). If the project did not meet a PC, then an explanation will be provided. For each report, if corrective actions are required then a corrective action plan would be generated and variables would continue to be monitored.

The reports will follow the template recommended in the most recent version of the *Monitoring and Adaptive Management Procedures and Guidelines Manual* which is currently *Version 1.0* (*Deepwater Horizon* (DWH) Natural Resource Damage Assessment Trustees. 2017), Appendix D. MAM reports and lessons learned from the monitoring activities will be disseminated to the LA TIG through relevant portals, and information will be more broadly disseminated at conferences to reach a larger audience.

## 9 Roles and Responsibilities

The LA TIG is responsible for addressing MAM objectives that pertain to their restoration activities and for communicating information to the Trustee Council or Cross-LA TIG MAM work group. CPRA is the implementing Trustee for the project. The EPA will be the lead federal agency for conducting the environmental evaluation review for implementation. The implementing Trustees' roles include:

- Data collection
- Data analysis
- Report composition
- Ensuring corrective action activities are performed, if necessary
- Providing project progress information to the LA TIG

## 10 Monitoring and Adaptive Management Budget

The overall budget for the project monitoring and adaptive management plan is \$1,987,650 and covers the activities identified in Table 4 as well as data analysis, report composition, and project management.

## 11 References

Deepwater Horizon (DWH) Natural Resource Damage Assessment Trustees. 2016. Deepwater Horizon oil spill: Final Programmatic Damage Assessment and Restoration Plan and Final Programmatic Environmental Impact Statement. Retrieved from http://www.gulfspillrestoration.noaa.gov/restoration-planning/gulf-plan

DWH Natural Resource Damage Assessment Trustees. 2017. Monitoring and Adaptive Management Procedures and Guidelines Manual Version 1.0. Appendix to the Trustee Council Standard Operating Procedures for Implementation of the Natural Resource Restoration for the DWH Oil Spill. December. Available: http://www.gulfspillrestoration.noaa.gov/

Folse, T.M., L. A. Sharp, J. L. West, M. K. Hymel, J. P. Troutman, T. E. McGinnis, D. Weifenbach, W. M.
Boshart, L. B. Rodrigue, D. C. Richardii, W. B. Wood, and C. M. Miller. 2018., A Standard Operating
Procedures Manual for the Coastwide Reference Monitoring System-Wetlands: Methods for Site
Establishment, Data Collection, and Quality Assurance/Quality Control. Louisiana Coastal Protection and
Restoration Authority. Baton Rouge, LA. 226 pp.

Louisiana TIG. 2017. Louisiana Trustee Implementation Group Final Restoration Plan #1: Restoration of Wetlands, Coastal, and Nearshore Habitats; Habitat Projects on Federally Managed Lands; and Birds. Retrieved from <a href="https://la-dwh.com/restoration-plans/">https://la-dwh.com/restoration-plans/</a>.

Pastorok, R.A.; MacDonald, A.; Sampson, J.R.; Wilber, P.; Yozzo, D.J.; Titre, J.P. (1997) An ecological decision framework for environmental restoration projects. Ecological Engineering. 9(1-2):89-107.

Steyer, G.D., C. E. Sasser, J. M. Visser, E. M. Swensen, J. A. Nyman, and R. C. Raynie. 2003. A proposed coast-wide reference monitoring system for evaluating wetland restoration trajectories in Louisiana. Environmental Monitoring and Assessment 81:107-117.

Williams, B.K. (2011) Adaptive management of natural resources – framework and issues. Journal of Environmental Management. 92(5): 1346-1353.

#### **12 MAM Plan Revision History**

Old Version #	Revision Date	Changes Made	Reason for Change	New Version #

Page intentionally left blank.

### **APPENDIX E**

Guidelines for National Environmental Policy Act Impact Determinations in the Deepwater Horizon Oil Spill: Final Programmatic Damage Assessment and Restoration Plan and Final Programmatic Environmental Impact Statement

			Impact Intensity Definitions	
Resource	Impact Duration	Minor	Moderate	Major
Physical Resou	rces			
Geology and Substrates	<u>Short-term</u> : During construction period. <u>Long-term</u> : Over the life of the project or longer.	Disturbance to geologic features or soils could be detectable, but could be small and localized. There could be no changes to local geologic features or soil characteristics. Erosion and/or compaction could occur in localized areas.	Disturbance could occur over local and immediately adjacent areas. Impacts to geology or soils could be readily apparent and result in changes to the soil character or local geologic characteristics. Erosion and compaction impacts could occur over local and immediately adjacent areas.	Disturbance could occur over a widespread area. Impacts to geology or soils could be readily apparent and could result in changes to the character of the geology or soils over a widespread area. Erosion and compaction could occur over a widespread area. Disruptions to substrates or soils may be permanent.
Hydrology and Water Quality	<u>Short-term</u> : During construction period. <u>Long-term</u> : Over the life of the project or longer.	Hydrology:The effect on hydrology could be measurable, but it could be small and localized. The effect could only temporarily alter the area's hydrology, including surface and ground water flows.Water quality:Impacts could result in a detectable change to water quality, but the change could be expected to be small and localized. Impacts could quickly become undetectable. State water quality standards as required by the Clean Water Act could not be exceeded.Floodplains:Impacts may result in a detectable change to natural and beneficial floodplain values, but the change could be expected to be small, and localized. There could be no appreciable increased risk of flood loss including impacts on human safety, health, and welfare.Wetlands:The effect on wetlands could be measurable but small in terms of area and the nature of the impact. A small impact on the size, integrity, or	Hydrology: The effect on hydrology could be measurable, but small and limited to local and adjacent areas. The effect could permanently alter the area's hydrology, including surface and ground water flows. <u>Water quality</u> : Effects to water quality could be observable over a relatively large area. Impacts could result in a change to water quality that could be readily detectable and limited to local and adjacent areas. Change in water quality could persist; however, it could likely not exceed state water quality standards as required by the Clean Water Act. <u>Floodplains</u> : Impacts could result in a change to natural and beneficial floodplain values and could be readily detectable, but limited to local and adjacent areas. Location of operations in floodplains could increase risk of flood loss, including impacts on human safety, health, and welfare.	Hydrology:Hydrology:The effect on hydrology couldbe measurable and widespread.The effectcould permanently alter hydrologicpatterns including surface and groundwater flows.Water quality:Impacts could likely result ina change to water quality that could bereadily detectable and widespread.Impacts could likely result in exceedanceof state water quality standards and/orcould impair designated uses of a waterbody.Floodplains:Impacts could result in achange to natural and beneficial floodplainvalues that could have substantialconsequences over a widespread area.Location of operations could increase riskof flood loss, including impacts on humansafety, health, and welfare.Wetlands:The action could cause apermanent loss of wetlands across awidespread area.Locations typically provided by the wetlandcould be permanently lost.

### **Table 6.3-2.** Guidelines for NEPA impact determinations in the Final PDARP/PEIS.

		Impact Intensity Definitions			
Resource	Impact Duration	Minor	Moderate	Major	
		connectivity could occur; however, wetland function could not be affected and natural restoration could occur if left alone.	Wetlands: The action could cause a measurable effect on wetlands indicators (size, integrity, or connectivity) or could result in a permanent loss of wetland acreage across local and adjacent areas. However, wetland functions could only be permanently altered in limited areas.		
Air Quality	Short-term: During construction period. Long-term: Over the life of the project or longer.	The impact on air quality may be measurable, but could be localized and temporary, such that the emissions do not exceed the Environmental Protection Agency's (EPA's) <i>de minimis</i> criteria for a general conformity determination under the Clean Air Act (40 CFR § 93.153).	The impact on air quality could be measurable and limited to local and adjacent areas. Emissions of criteria pollutants could be at EPA's <i>de minimis</i> criteria levels for general conformity determination.	The impact on air quality could be measurable over a widespread area. Emissions are high, such that they could exceed EPA's <i>de minimis</i> criteria for a general conformity determination.	
Noise	Short-term: During construction period. Long-term: Over the life of the project.	Increased noise could attract attention, but its contribution to the soundscape would be localized and unlikely to affect current user activities.	Increased noise could attract attention and contribute to the soundscape including in local areas and those adjacent to the action, but could not dominate. User activities could be affected.	Increased noise could attract attention and dominate the soundscape over widespread areas. Noise levels could eliminate or discourage user activities.	
<b>Biological Res</b>	ources				
Habitats	Short-term: Lasting less than two growing seasons. Long-term: Lasting longer than two growing seasons.	Impacts on native vegetation may be detectable, but could not alter natural conditions and could be limited to localized areas. Infrequent disturbance to individual plants could be expected, but would not affect local or range-wide population stability. Infrequent or insignificant one-time disturbance to locally suitable habitat could occur, but sufficient habitat could remain functional at both the local and regional scales to maintain the viability of the species.	Impacts on native vegetation could be measureable but limited to local and adjacent areas. Occasional disturbance to individual plants could be expected. These disturbances could affect local populations negatively but could not be expected to affect regional population stability. Some impacts might occur in key habitats, but sufficient local habitat could retain function to maintain the viability of the species both locally and throughout its range.	Impacts on native vegetation could be measurable and widespread. Frequent disturbances of individual plants could be expected, with negative impacts to both local and regional population levels. These disturbances could negatively affect range- wide population stability. Some impacts might occur in key habitats, and habitat impacts could negatively affect the viability of the species both locally and throughout its range. Actions could result in the widespread	
		Opportunity for increased spread of non- native species could be detectable but	Opportunity for increased spread of non- native species could be detectable and	increase of non-native species, resulting in broad and permanent changes to native	

			Impact Intensity Definitions	
Resource	Impact Duration	Minor	Moderate	Major
		temporary and localized and could not displace native species populations and distributions.	limited to local and adjacent areas, but could only result in temporary changes to native species population and distributions.	species populations and distributions.
Wildlife Species (Including Birds)	Short-term: Lasting up to two breeding seasons, depending on length of breeding season. Long-term: Lasting more than two breeding seasons.	Impacts to native species, their habitats, or the natural processes sustaining them could be detectable, but localized, and could not measurably alter natural conditions. Infrequent responses to disturbance by some individuals could be expected, but without interference to feeding, reproduction, resting, migrating, or other factors affecting population levels. Small changes to local population numbers, population structure, and other demographic factors could occur. Sufficient habitat could remain functional at both the local and range- wide scales to maintain the viability of the species. Opportunity for increased spread of non- native species could be detectable but temporary and localized, and these species could not displace native species populations and distributions.	Impacts on native species, their habitats, or the natural processes sustaining them could be measureable but limited to local and adjacent areas. Occasional responses to disturbance by some individuals could be expected, with some negative impacts to feeding, reproduction, resting, migrating, or other factors affecting local population levels. Some impacts might occur in key habitats. However, sufficient population numbers or habitat could retain function to maintain the viability of the species both locally and throughout its range. Opportunity for increased spread of non- native species could be detectable and limited to local and adjacent areas, but could only result in temporary changes to native species population and distributions.	Impacts on native species, their habitats, or the natural processes sustaining them could be detectable and widespread. Frequent responses to disturbance by some individuals could be expected, with negative impacts to feeding, reproduction, migrating, or other factors resulting in a decrease in both local and range-wide population levels and habitat type. Impacts could occur during critical periods of reproduction or in key habitats and could result in direct mortality or loss of habitat that might affect the viability of a species. Local population numbers, population structure, and other demographic factors might experience large changes or declines. Actions could result in the widespread increase of non-native species resulting in broad and permanent changes to native species populations and distributions.
Marine and Estuarine Fauna (Fish, Shellfish, Benthic Organisms)	Short-term: Lasting up to two spawning seasons, depending on length of season. Long-term: Lasting more than two spawning seasons.	Impacts could be detectable and localized but small. Disturbance of individual species could occur; however, there could be no change in the diversity or local populations of marine and estuarine species. Any disturbance could not interfere with key behaviors such as feeding and spawning. There could be no restriction of movements daily or seasonally. Opportunity for increased spread of non- native species could be detectable but	Impacts could be readily apparent and result in a change in marine and estuarine species populations in local and adjacent areas. Areas being disturbed may display a change in species diversity; however, overall populations could not be altered. Some key behaviors could be affected but not to the extent that species viability is affected. Some movements could be restricted seasonally. Opportunity for increased spread of non-	Impacts could be readily apparent and could substantially change marine and estuarine species populations over a wide- scale area, possibly river-basin-wide. Disturbances could result in a decrease in fish species diversity and populations. The viability of some species could be affected. Species movements could be seasonally constrained or eliminated. Actions could result in the widespread increase of non-native species resulting in broad and permanent changes to native

		Impact Intensity Definitions				
Resource	Impact Duration	Minor	Moderate	Major		
		temporary and localized and these species could not displace native species populations and distributions.	native species could be detectable and limited to local and adjacent areas, but could only result in temporary changes to native species population and distributions.	species populations and distributions.		
Protected Species	Short-term: Lasting up to one breeding/growing season. Long-term: Lasting more than one breeding/growing season.	Impacts on protected species, their habitats, or the natural processes sustaining them could be detectable, but small and localized, and could not measurably alter natural conditions. Impacts could likely result in a "may affect, not likely to adversely affect" determination for at least one listed species.	Impacts on protected species, their habitats, or the natural processes sustaining them could be detectable and some alteration in the numbers of protected species or occasional responses to disturbance by some individuals could be expected, with some negative impacts to feeding, reproduction, resting, migrating, or other factors affecting local and adjacent population levels. Impacts could occur in key habitats, but sufficient population numbers or habitat could remain functional to maintain the viability of the species both locally and throughout their range. Some disturbance to individuals or impacts to potential or designated critical habitat could occur. Impacts could likely result in a "may affect, likely to adversely affect" determination for at least one listed species. No adverse modification of critical habitat could be expected.	Impacts on protected species, their habitats, or the natural processes sustaining them could be detectable, widespread, and permanent. Substantial impacts to the population numbers of protected species, or interference with their survival, growth, or reproduction could be expected. There could be impacts to key habitat, resulting in substantial reductions in species numbers. Results in an "is likely to jeopardize proposed or listed species/adversely modify proposed or designated critical habitat (impairment)" determination for at least one listed species.		

		Impact Intensity Definitions			
Resource	Impact Duration	Minor	Moderate	Major	
Socioeconomi	c Resources		-	-	
Socioecono- mics and Environmental Justice <sup>a</sup>	<u>Short-term</u> : During construction period. <u>Long-term</u> : Over the life of the project or longer.	A few individuals, groups, businesses, properties, or institutions could be affected. Impacts could be small and localized. These impacts are not expected to substantively alter social and/or economic conditions. Actions could not disproportionately affect minority and low-income populations.	Many individuals, groups, businesses, properties, or institutions could be affected. Impacts could be readily apparent and detectable in local and adjacent areas and could have a noticeable effect on social and/or economic conditions. Actions could disproportionately affect minority and low-income populations. However, the impact could be temporary and localized.	A large number of individuals, groups, businesses, properties, or institutions could be affected. Impacts could be readily detectable and observed, extend over a widespread area, and have a substantial influence on social and/or economic conditions. Actions could disproportionately affect minority and low-income populations, and this impact could be permanent and widespread.	
Cultural Resources	<u>Short-term</u> : During construction period. <u>Long-term</u> : Over the life of the project or longer.	The disturbance of a site(s), building, structure, or object could be confined to a small area with little, if any, loss of important cultural information potential.	Disturbance of a site(s), building, structure, or object not expected to result in a substantial loss of important cultural information.	Disturbance of a site(s), building, structure, or object could be substantial and may result in the loss of most or all its potential to yield important cultural information.	
Infrastructure	Short-term: During construction period. Long-term: Over the life of the project or longer.	The action could affect public services or utilities but the impact could be localized and within operational capacities. There could be negligible increases in local daily traffic volumes resulting in perceived inconvenience to drivers but no actual disruptions to traffic.	The action could affect public services or utilities in local and adjacent areas and the impact could require the acquisition of additional service providers or capacity. Detectable increase in daily traffic volumes (with slightly reduced speed of travel), resulting in slowed traffic and delays, but no change in level of service (LOS). Short service interruptions (temporary closure for a few hours) to roadway and railroad traffic could occur.	The action could affect public services or utilities over a widespread area resulting in the loss of certain services or necessary utilities. Extensive increase in daily traffic volumes (with reduced speed of travel) resulting in an adverse change in LOS to worsened conditions. Extensive service disruptions (temporary closure of one day or more) to roadways or railroad traffic could occur.	
Land and Marine Management	Short-term: During construction period. Long-term: Over the life of the project or longer.	The action could require a variance or zoning change or an amendment to a land use, area comprehensive, or management plan, but could not affect overall use and management beyond the local area.	The action could require a variance or zoning change or an amendment to a land use, area comprehensive, or management plan, and could affect overall land use and management in local and adjacent areas.	The action could cause permanent changes to and conflict with land uses or management plans over a widespread area.	

			Impact Intensity Definitions	
Resource	Impact Duration	Minor	Moderate	Major
Tourism and Recreational Use	Short-term: During construction period. Long-term: Over the life of the project or longer.	There could be partial developed recreational site closures to protect public safety. The same site capacity and visitor experience could remain unchanged after construction. The impact could be detectable and/or could only affect some recreationists. Users could likely be aware of the action but changes in use could be slight. There could be partial closures to protect public safety. Impacts could be local. There could be a change in local recreational opportunities; however, it could affect relatively few visitors or could not affect any related recreational activities.	There could be complete site closures to protect public safety. However, the sites could be reopened after activities occur. There could be slightly reduced site capacity. The visitor experience could be slightly changed but still available. The impact could be readily apparent and/or could affect many recreationists locally and in adjacent areas. Users could be aware of the action. There could be complete closures to protect public safety. However, the areas could be reopened after activities occur. Some users could choose to pursue activities in other available local or regional areas.	All developed site capacity could be eliminated because developed facilities could be closed and removed. Visitors could be displaced to facilities over a widespread area and visitor experiences could no longer be available in many locations. The impact could affect most recreationists over a widespread area. Users could be highly aware of the action. Users could choose to pursue activities in other available regional areas.
Fisheries and Aquaculture	Short-term: During construction period. Long-term: Over the life of the project or longer.	A few individuals, groups, businesses, properties, or institutions could be affected. Impacts could be small and localized. These impacts are not expected to substantively alter social and/or economic conditions.	Many individuals, groups, businesses, properties, or institutions could be affected. Impacts could be readily apparent and detectable in local and adjacent areas and could have a noticeable effect on social and/or economic conditions.	A large number of individuals, groups, businesses, properties, or institutions could be affected. Impacts could be readily detectable and observed, extend over a widespread area, and could have a substantial influence on social and/or economic conditions.
Marine Transporta- tion	Short-term: During construction period. Long-term: Over the life of the project or longer.	The action could affect public services or utilities, but the impact could be localized and within operational capacities. There could be negligible increases in local daily marine traffic volumes, resulting in perceived inconvenience to operators but no actual disruptions to transportation.	The action could affect public services or utilities in local and adjacent areas, and the impact could require the acquisition of additional service providers or capacity. Detectable increase in daily marine traffic volumes could occur (with slightly reduced speed of travel), resulting in slowed traffic and delays. Short service interruptions could occur (temporary delays for a few hours).	The action could affect public services utilities over a widespread area resulting in the loss of certain services or necessary utilities. Extensive increase in daily marine traffic volumes could occur (with reduced speed of travel), resulting in extensive service disruptions (temporary closure of one day or more).

		Impact Intensity Definitions				
Resource	Impact Duration	Minor	Moderate	Major		
Aesthetics and Visual Resources	<u>Short-term</u> : During construction period. <u>Long-term</u> : Over the life of the project or longer.	There could be a change in the view shed that was readily apparent but could not attract attention, dominate the view, or detract from current user activities or experiences.	There could be a change in the view shed that was readily apparent and attracts attention. Changes could not dominate the viewscape, although they could detract from the current user activities or experiences.	Changes to the characteristic views could dominate and detract from current user activities or experiences.		
Public Health and Safety, Including Flood and Shoreline Protection	<u>Short-term</u> : During construction period. <u>Long-term</u> : Over the life of the project or longer.	Actions could not result in 1) soil, ground water, and/or surface water contamination; 2) exposure of contaminated media to construction workers or transmission line operations personnel; and/or 3) mobilization and migration of contaminants currently in the soil, ground water, or surface water at levels that could harm the workers or general public. Increased risk of potential hazards (e.g., increased likelihood of storm surge) to visitors, residents, and workers from decreased shoreline integrity could be temporary and localized.	Project construction and operation could result in 1) exposure, mobilization and/or migration of existing contaminated soil, ground water, or surface water to an extent that requires mitigation; and/or 2) could introduce detectable levels of contaminants to soil, ground water, and/or surface water in localized areas within the project boundaries such that mitigation/remediation is required to restore the affected area to the preconstruction conditions. Increased risk of potential hazards to visitors, residents, and workers from decreased shoreline integrity could be sufficient to cause a permanent change in use patterns and area avoidance in local and adjacent areas.	Actions could result in 1) soil, ground water, and/or surface water contamination at levels exceeding federal, state, or local hazardous waste criteria, including those established by 40 CFR § 261; 2) mobilization of contaminants currently in the soil, ground water, or surface water, resulting in exposure of humans or other sensitive receptors such as plants and wildlife to contaminant levels that could result in health effects; and 3) the presence of contaminated soil, ground water, or surface water within the project area, exposing workers and/or the public to contaminated or hazardous materials at levels exceeding those permitted by the federal Occupational Safety and Health Administration (OSHA) in 29 CFR § 1910. Increased risk of potential hazards to visitors, residents, and workers from decreased shoreline integrity could be substantial and could cause permanent changes in use patterns and area avoidance over a widespread area.		

<sup>a</sup> Evaluation of potential environmental justice issues will be fully address in future tiered documents.

### **APPENDIX F**

**Cumulative Action Scenario** 

# **CUMULATIVE ACTION SCENARIO**

# **F.1 Introduction**

This cumulative action scenario describes the past, present, and reasonably foreseeable future actions, or projects, that were reviewed and evaluated for potential contributions to cumulative impacts (also referred to as effects) as part of the restoration plan/environmental assessment (RP/EA), *Louisiana Trustee Implementation Group Final Restoration Plan and Environmental Assessment #6: Restoration and Conserve Wetlands, Coastal, and Nearshore Habitats.* The projects included in the cumulative action scenario fall within the spatial and temporal boundaries established for the analysis, or the cumulative impacts analysis area (CIAA), which is a 1-mile buffered spatial area around each alternative presented in the RP/EA. Based on available information for each of the actions in the cumulative scenario, resource impacts and benefits that could result from construction and implementation of these projects were evaluated.

# F.2 Methods for Identifying Cumulative Action Scenarios

The following sources were used to gather past, present, and reasonably foreseeable future projects within the Louisiana Gulf Coast region that fall within the CIAA of each alternative in the RP/EA. CIAAs for each alternative are presented in Figure F-1.

- Alternatives analyzed and existing infrastructure mentioned or analyzed in prior RP/EAs:
  - Louisiana Trustee Implementation Group Final Restoration Plan #1: Restoration of Wetlands, Coastal, and Nearshore Habitats; Habitat Projects on Federally Managed Lands; and Birds (Louisiana Trustee Implementation Group [LA TIG] 2017)
  - Louisiana Trustee Implementation Group Final Restoration Plan/Environmental Assessment #2: Provide and Enhance Recreational Opportunities (LA TIG 2018a)
  - Louisiana Trustee Implementation Group Final Strategic Restoration Plan and Environmental Assessment #3: Restoration of Wetlands, Coastal, and Nearshore Habitats in the Barataria Basin, Louisiana (LA TIG 2018b)
  - Louisiana Trustee Implementation Group Final Restoration Plan and Environmental Assessment #4: Nutrient Reduction (Nonpoint Source) and Recreational Use (LA TIG 2018c)
- Bureau of Ocean Energy Management's (BOEM's) Marine Minerals Information System (BOEM 2019)
- Coastal Wetlands Planning, Protection and Restoration Act (CWPPRA) Managing Agencies' Projects (CWPPRA 2019a)
- *Louisiana's Comprehensive Master Plan for a Sustainable Coast* (Louisiana Coastal Protection and Restoration Authority [CPRA] 2017a)<sup>1</sup>
- Louisiana Department of Natural Resource's (LDNR's) Strategic Online Natural Resources Information System (SONRIS) (LDNR 2019)
- National Oceanic and Atmospheric Administration's (NOAA) Gulf Spill Restoration project portal (NOAA 2019)

<sup>&</sup>lt;sup>1</sup> Some projects presented in *Louisiana's Comprehensive Master Plan for a Sustainable Coast* (CPRA 2017a) were selected as alternatives that were analyzed in prior RP/EAs (LA TIG 2017, 2018a, 2018b, 2018c).

- Southeast Louisiana Flood Protection Authority's Hurricane and Storm Damage Risk Reduction System (HSDRRS) (Southeast Louisiana Flood Protection Authority East 2017).
- U.S. Army Corps of Engineers (USACE) New Orleans District's Project Lists (USACE 2019a)
- U.S. Department of Transportation's (UDOT's) National Pipeline Mapping System (UDOT 2019)

Once projects from these sources were gathered, their locations were identified using project descriptions and geographic information system datasets, where available. These projects were mapped to identify those located within the CIAA of any alternative or those that had a defined area of impacts that would overlap the CIAA of any alternative. Projects that met these criteria are presented by alternative in Figures F-2–F-5.

Additional information was gathered from the above sources for projects within the CIAA including project types, project description, and status/timing. These details were used to identify impacts from construction and implementation of each project, and therefore, potential contributions to cumulative effects when considered in combination with impacts from each of the alternatives analyzed in the RP/EA. These project details are summarized in Table F-1.

For purposes of this appendix, projects are grouped consistent with the categories, or project types, considered in the *Deepwater Horizon Oil Spill: Final Programmatic Damage Assessment and Restoration Plan and Final Programmatic Environmental Impact Statement* (Final PDARP/PEIS) (Deepwater Horizon [DWH] Oil Spill Trustees 2016) and subsequent RP/EAs. These categories include 1) coastal restoration and improvements, 2) marine mineral mining, 3) dredged material disposal, 4) energy activities, and 5) tourism and recreation. A sixth category, Other, was added to capture other infrastructure that do not fall within the five Final PDARP/PEIS categories. There are no marine mineral mining or dredged material disposal projects within the CIAA for any alternative, and these categories have therefore been excluded from Table F-1.

#### Table F-1. Cumulative Action Scenario by Project Type

Project Name/Source	Location	Description	Status/Timing	Potential Impacted Resources	Applicable Alternative(s)*
Coastal Restoration and Improvement	ts				
Barataria Barrier Island Complex: Pelican Island and Pass La Mer to Chaland Pass Restoration (CWPPRA 2019a)	Plaquemines Parish	National Marine Fisheries Service (NMFS) barrier island restoration project located along two sections of the Barataria Bay Shoreline in Plaquemines Parish. The Chaland Headland segment is about 3.1 miles long and is located between Pass La Mer and Chaland Pass. Pelican Island is located immediately east of the Empire Waterway; this segment was restored to maintain the integrity of 2.4 miles of shoreline.	Completed. The Chaland Headland portion of the project was completed in 2007. The Pelican Island portion of the project was completed in December 2012.	Geology and substrates, hydrology and water quality, air quality, noise, habitats, wildlife species, marine and estuarine fauna, protected species, infrastructure, tourism and recreational use, marine transportation, aesthetics and visual resources, public health and safety	WGT
Barataria Basin Black Mangrove Restoration (NOAA 2019)	Fifi Island	Project included the plantings of 2,100 black mangroves and 3,000 plugs of marsh grass on Fifi Island.	Complete	Geology and substrates, hydrology and water quality, noise	FI
Barrier Island Comprehensive Monitoring (BICM) (Byrnes et al. 2017, USGS 2019)†	Coast-wide and the shores of Lakes Pontchartrain and Lake Bogne	Program developed in 2005 by the LDNR, and implemented by LDNR, University of New Orleans-Pontchartrain Institute for Environmental Sciences (UNO-PIES), and the U.S. Geological Survey (USGS) as a framework for a coast-wide monitoring effort.	Not constructed	None	WGT, GT, BM, FI
Barrier Island Restoration Project: Renourishment Program (BIRP) (CPRA 2017b) <sup>†</sup>	Plaquemines and Jefferson Parishes	New restoration approach in the 2017 <i>Louisiana's Comprehensive Master Plan for a</i> <i>Sustainable Coast</i> (CPRA 2017a) to promote an integrated, system-wide approach that acknowledges and embraces the interconnected nature of internal marshes, bays, tidal inlets/passes, and barrier islands as they all constitute one system. Program aims to restore and maintain the Terrebonne, Timbalier, and Barataria barrier islands and shorelines as part of a regular rebuilding program.	Conceptual phase; ongoing/as needed	Geology and substrates, hydrology and water quality, air quality, noise	WGT, FI
Bayou Chevee PO-22 (CWPPRA 2003)	Bayou Chevee marsh area, approximately 2 miles west of Chef Menteur Pass, in the Bayou Sauvage National Wildlife Refuge in Orleans Parish, Louisiana	Shoreline protection project consisting of construction of 4,790 feet of rock dike across the mouth of the north cove and 4,020 feet of rock dike across the south cove. The newly constructed rock dikes tie into an existing U.S. Fish and Wildlife Service rock dike.	Completed 2001	Geology and substrates, hydrology and water quality, air quality, noise, habitats, wildlife species, marine and estuarine fauna, protected species, infrastructure, tourism and recreational use, marine transportation, aesthetics and visual resources, public health and safety	GT
Biloxi Marsh Living Shoreline Projects PO-0148 (CPRA 2017c)	St. Bernard Parish	Coastal Impact Assistance Program (CIAP) projects to provide shoreline protection to 3 miles of marsh shoreline in St. Bernard Parish around Eloi Point and 1,500 feet of shoreline in Jefferson Parish near Camanada Pass by installing various living shoreline products. Projects also aimed to stimulate oyster growth on the shoreline protection features, thereby enhancing biodiversity in the immediate area	Completed 2017	Geology and substrates, hydrology and water quality, air quality, noise, habitats, wildlife species, marine and estuarine fauna, protected species, infrastructure, tourism and recreational use, fisheries and aquaculture, marine transportation, aesthetics and visual resources, public health and safety	ВМ
Codfish Point Living Shoreline Stabilization Project (LA TIG 2017; NOAA 2019)	Bayou La Loutre, St. Bernard Parish, Louisiana	Project to stabilize up to 5,700 feet of shoreline by restoring intertidal oyster reef habitat. The installation of bio-induced oyster reefs will help stabilize shorelines, help restore and sustain valuable and sensitive estuarine ecosystems in the Bayou La Loutre headland, provide long-term erosion reduction, and serve as a significant natural storm surge barrier.	A state targeted response was issued for the project area with cleanup completed in 2011.	Geology and substrates, hydrology and water quality, air quality, noise, habitats, wildlife species, marine and estuarine fauna, protected species, infrastructure, tourism and recreational use, fisheries and aquaculture, marine transportation, aesthetics and visual resources, public health and safety	ВМ
CIAP Performance Evaluation – Barrier Island Studies LA-0012-5 (CPRA 2019a) <sup>†</sup>	East Grand Terre, Plaquemines Parish	Project to evaluate Tidal Pass Morphology Post-Restoration at East Grand Terre and Development of Barrier Island Comprehensive Monitoring Program vegetation sampling protocols.	Not constructed	None	WGT
Coastwide Reference Monitoring System (CRMS) LA-30 (CWPPRA 2019b) <sup>†</sup>	Ascension, Calcasieu, Cameron, Iberia, Jefferson, Lafourche, Orleans, Plaquemines, St. Bernard, St. Charles, St. Mary, St. Tammany, Terrebonne, Vermilion, St. James, St. John the Baptist, St. Martin, Assumption, Jefferson Davis, Acadia, Lafayette, West Baton Rouge, East Baton Rouge, Iberville, Livingston, Tangipahoa Parishes	CWPRRA project designed to monitor the effectiveness of restoration actions at multiple spatial scales from individual projects to the influence of projects on the entire coastal landscape. Monitoring sites are located within nine coastal basins and four CWPPRA regions, covering the entire Louisiana coast. Sites can be found within and outside of CWPPRA coastal restoration and protection projects. Within a CRMS site, there are many CRMS stations or plots. At each site, data are collected at a broader and a finer scale. There are ten vegetation stations and the rod surface and accretion stations are nested around a boardwalk, while hydrologic stations are generally in a bayou or water body near the boardwalk.	Monitoring sites established	Geology and substrates, hydrology and water quality, aesthetics and visual resources	WGT, GT, BM, FI

Project Name/Source	Location	Description	Status/Timing	Potential Impacted Resources	Applicable Alternative(s)
Coastwide Salvinia Weevil Propagation Facility Project – LA-284 (CWPPRA 2017) <sup>†</sup>	Ascension, Calcasieu, Cameron, Iberia, Jefferson, Lafourche, Orleans, Plaquemines, St. Bernard, St. Charles, St. Mary, St. Tammany, Terrebonne, Vermilion, St. James, St. John the Baptist, St. Martin, Assumption, Livingston, and Tangipahoa Parishes	Weevil propagation to control invasive <i>Salvinia</i> across 33,262 acres.	Not constructed. Approved for Phase I, Phase II, and Operation in January 2017 (CPRA 2017a).	Geology and substrates, hydrology and water quality, wildlife species, tourism and recreational use, fisheries and aquaculture, aesthetics and visual resources	WGT, GT, BM, FI
East Grand Terre Island Restoration BA-30 (CPRA 2017c)	Plaquemines Parish (Borrow area is within the proposed West Grand Terre Alternative disposal area)	Project to restore 2.8 miles and 620 acres of barrier shoreline and 450 acres of marsh by dredging 3.3 million cubic yards of offshore material and rebuilding the island. It was designed under the CWPPRA Program and constructed under the CIAP program as barrier island/headland restoration project.	Completed 2010	Geology and substrates, hydrology and water quality, air quality, noise, habitats, wildlife species, marine and estuarine fauna, protected species, infrastructure, tourism and recreational use, marine transportation, aesthetics and visual resources, public health and safety	WGT
Fifi Island Restoration Project BA-0155; Fifi Island Rock and Restoration Project (CRPA 2015a, NOAA 2019)	Jefferson Parish	CIAP project to protection for approximately 100 acres of existing island habitat (Grand Isle and Fifi Island) by the installation of approximately 10,000 linear feet of rock shore protection.	Completed	Geology and substrates, hydrology and water quality, air quality, noise, habitats, wildlife species, marine and estuarine fauna, protected species, infrastructure, tourism and recreational use, marine transportation, aesthetics and visual resources, public health and safety	FI
Fisheries Habitat Restoration on West Grand Terre Island at Fort Livingston BA-0186 (CPRA 2015b)	Fort Livingston	National Oceanic and Atmospheric Administration (NOAA) project consisting of a rock dike built to protect the Gulf shoreline of West Grand Terre Island and Fort Livingston. This project was expedited because erosion rates along West Grand Terre rapidly accelerated due to the impacts of tropical storms in 2002.	Completed	Geology and substrates, hydrology and water quality, air quality, noise, habitats, wildlife species, marine and estuarine fauna, protected species, infrastructure, tourism and recreational use, marine transportation, aesthetics and visual resources, public health and safety	WGT
Grand Isle Bayside Breakwater BA- 0187 (CPRA 2015c)	Gulf coast of southern Jefferson Parish	State project to reduce erosion on the bay side of Grand Isle. Fifteen 300-foot breakwaters were constructed on the back-bay side of Grand Isle.	Completed.	Geology and substrates, hydrology and water quality, air quality, noise, habitats, wildlife species, marine and estuarine fauna, protected species, infrastructure, tourism and recreational use, marine transportation, aesthetics and visual resources, public health and safety	FI
Grand Isle – Fifi Island Breakwaters BA- 0168 (CPRA 2019b)	Jefferson Parish	CPRA/state project to construct rock breakwaters along the southwestern portion of Fifi Island to reduce erosion on Fifi Island and the bay side of Grand Isle in order to protect commercial and residential infrastructure, wetlands, and fisheries.	Completed 2016	Geology and substrates, hydrology and water quality, air quality, noise, habitats, wildlife species, marine and estuarine fauna, protected species, infrastructure, tourism and recreational use, marine transportation, aesthetics and visual resources, public health and safety	FI
Grand Isle and Vicinity Projects including Beach and Dune Repair and Breakwaters, BA-0073, BA-0198, BA- 0210 (CPRA 2019c, CPRA 2019d, LA TIG 2018a, USACE 2019b)	Gulf coast of southern Jefferson Parish	HSDRRS projects constituting of a 7.5-mile vegetated sand dune extending the length of Grand Isle's gulf shore, a jetty to stabilize the western end of the island at Caminada Pass, and an offshore breakwater system, restoration and protection of beaches and dunes, and a Water Resources Development Act (WRDA) project to stabilize the western portion of beach and dune in Grand Isle in Jefferson Parish. The WRDA stabilization project will consist of the construction of beach, dune, and segmented rock breakwaters.	Projects are ongoing. The HSDRRS project was completed in 2009, and construction of the breakwaters is expected to be completed in March 2020. The contract for construction of the breakwaters was awarded in June 2019. The contract award for the beach nourishment is anticipated in summer 2020.	Geology and substrates, hydrology and water quality, air quality, noise, habitats, wildlife species, protected species, infrastructure, tourism and recreational use, aesthetics and visual resources, public health and safety	WGT, FI
Greater New Orleans High Level (Project ID: 001.HP.04) (CRPA 2017d)	East Bank of Greater New Orleans, including the southern shore of Lake Pontchartrain and areas west and southwest of Lake Borgne	Improvements of existing Hurricane and Storm Damage Risk Reduction system levees including approximately 202,000 feet of earthen levee and approximately 242,100 feet of T-wall.	Included in 2017 Louisiana's Comprehensive Master Plan for a Sustainable Coast (CPRA 2017a) Implementation Period II; Planning, Engineering and Design is estimated to take 3 years; Construction is estimated to take 6 years	Geology and substrates, hydrology and water quality, air quality, noise, habitats, wildlife species, protected species, infrastructure, tourism and recreational use, aesthetics and visual resources, public health and safety	GT

Project Name/Source	Location	Description	Status/Timing	Potential Impacted Resources	Applicable Alternative(s)*
Grand Isle Nonstructural Risk Reduction Project (Project ID: JEF.01N) (CPRA 2017e)		Project includes floodproofing non-residential properties where 100-year flood depths are 1–3 feet, elevating residential properties where 100-year flood depths are 3–14 feet, and acquiring residential properties where 100-year flood depths are greater than 14 feet.	Included in 2017 <i>Louisiana's</i> <i>Comprehensive Master Plan for a</i> <i>Sustainable Coast</i> (CPRA 2017a) Implementation Period I; In conceptual design phase; expected to take 4 years	Geology and substrates, hydrology and water quality, air quality, noise, habitats, wildlife species, protected species, socioeconomics, infrastructure, tourism and recreational use, aesthetics and visual resources, public health and safety	FI
Grand Terre Vegetative Plantings Project BA-28 (CWPPRA 2019c, CPRA 2006, NOAA 2019)	The project is located on west Grand Terre Island at the mouth of the Barataria Bay Waterway, east of Grand Isle in Jefferson Parish, Louisiana.	Coastal restoration project to stabilize the dredged material platform to maintain the integrity of the island. Project features include the installation of vegetation utilizing hand planted nursery grown selected plant species, including 35,000 vegetative plugs of smooth cordgrass and 600 tube containers of black mangrove planted near the rock containment dike on the Barataria Bay side of the project area. Additional plantings on the foredune outside of the disposal area include 3,100 four-inch containers each of marshhay cordgrass, bitter panicum, and gulf cordgrass. Project measures also include the removal of feral herbivores (approximately 20 goats and 70 cows) from the island to prevent overgrazing and impacts to native and planted vegetation.	Completed 2001 – project is being monitored	Geology and substrates, hydrology and water quality, air quality, noise, habitats, wildlife species, marine and estuarine fauna, protected species, infrastructure, tourism and recreational use, fisheries and aquaculture, marine transportation, aesthetics and visual resources, public health and safety	WGT
Informed Restoration: Assessing the uptake of Deepwater Horizon-derived heavy metals and organic contaminants by coastal molluscan species in the Gulf of Mexico (NOAA 2019)	Jefferson Parish, Louisiana; Mobile, Alabama; Franklin, Florida	Monitoring project to assess the impact of the Deepwater Horizon spill on a variety of shellfish in coastal areas of the Gulf of Mexico, since May 2010. Monitoring has consisted of examination of both the shells and soft-tissues of specimens collected from May through August 2010 to search for reliable indicators of exposure to and incorporation of crude oil components, namely specific heavy metals such as vanadium, lead, nickel and chromium, and particular organic polycyclic aromatic hydrocarbons (PAHs).	Completed	Geology and substrates	FI
Lake Pontchartrain & Vicinity (LPV) Risk Reduction and Task Force Guardian Mitigation Projects, PO-63, PO-0182 (CPRA 2019e, 2019f, 2019g, 2019h), USACE n.d.) <sup>§</sup>	Various locations in the Lake Pontchartrain Basin including Greater New Orleans Area on the east bank of the Mississippi River and Bayou Sauvage	HSDRRS projects designed to provide 100 Year protection levels to the Greater New Orleans area on the East and West Banks of the Mississippi River in St. Charles, Jefferson, Orleans and St. Bernard Parishes. Projects include rehabilitation or new construction on over 150 miles of the levees and structures that will make up the Lake Pontchartrain and Vicinity Hurricane Protection System; efforts to investigate the raising of the levees and other enhancements for the LPV and West Bank and Vicinity (WBV) projects to provide the level of risk reduction necessary to achieve the certification required for participation in the National Flood Insurance Program under the base flood elevation; and the evaluation of over 400 potential mitigation features to compensate for 1,179 acres of impacted habitats from the LPV hurricane project.	Various timelines. The levees were constructed in 2017 and the investigations for National Flood Insurance Program were completed in 2015. Raising of levees and other enhancements are in the feasibility and planning stage	Geology and substrates, hydrology and water quality, air quality, noise, habitats, wildlife species, marine and estuarine fauna, protected species, infrastructure, tourism and recreational use, fisheries and aquaculture, marine transportation, aesthetics and visual resources, public health and safety	GT
Marshalling the Mussel for Shoreline Stabilization (NOAA 2019)	Jefferson Parish	Project to provide alternative to the use of oyster reefs for shoreline protection through identifying areas suitable for ribbed mussel growth and shoreline enhancement, using wild-stock hatchery to produce ribbed mussel pediveligers, and conducting preliminary tests at selected marsh locations of deployment. The enhancement of ribbed mussel populations may be a low-cost alternative to traditional shoreline protection (rocks), and created oyster reefs using bio-engineered materials, since mussel larvae are easily moved from a hatchery using standard remote setting techniques. This proposed project addresses restoring the function and productivity of Louisiana's degraded ecosystem by focusing on a strategy to restore damaged and lost wetlands to the functional equivalent of natural ecosystems based on realistic ecological metrics, hydrologic requirements, and design criteria.	In planning/design phase	Geology and substrates, hydrology and water quality, air quality, noise, habitats, wildlife species, marine and estuarine fauna, protected species, infrastructure, tourism and recreational use, fisheries and aquaculture, marine transportation, aesthetics and visual resources, public health and safety	FI
Mississippi River Gulf Outlet (MRGO) and Lake Borgne (Bayou Bienvenue Segment) PO-94 (CPRA 2016)	St. Bernard Parish	Federal shoreline protection project to construct approximately 14,440 linear feet of stone foreshore dike along the southwest shoreline of Lake Borgne in the vicinity of Bayou Bienvenue. CPRA is acquiring portions of the three oyster leases that are impacted by this project.	Completed	Geology and substrates, hydrology and water quality, air quality, noise, habitats, wildlife species, marine and estuarine fauna, protected species, socioeconomics, infrastructure, tourism and recreational use, fisheries and aquaculture, marine transportation, aesthetics and visual resources, public health and safety	GT
New Orleans East Landbridge SP and Marsh Creation 001.MC.05 (CPRA 2017c) PO-0169) (CPRA 2019i)	Orleans Parish; St. Tammany Parish	Marsh creation project to create approximately 33,400 acres of marsh in the New Orleans East Landbridge to create new wetland habitat and restore degraded marsh.	Included in 2017 Louisiana's Comprehensive Master Plan for a Sustainable Coast (CPRA 2017a) Implementation Period I & II; Planning, Engineering, and Design is estimated to take 3 years. Construction is estimated to take 18 years.	Geology and substrates, hydrology and water quality, air quality, noise, habitats, wildlife species, marine and estuarine fauna, protected species, socioeconomics, infrastructure, tourism and recreational use, fisheries and aquaculture, marine transportation, aesthetics and visual resources, public health and safety	GT

Project Name/Source	Location	Description	Status/Timing	Potential Impacted Resources	Applicable Alternative(s
New Orleans to Venice Mitigation – Fed BA-159 (CPRA 2019e; USACE n.d.) <sup>‡</sup>	Plaquemines Parish	HSDRRS project to provide mitigation for USACE impacts incurred during construction of the New Orleans to Venice (NOV) Plaquemines Non-Federal Levee protection projects and involves the restoration of approximately 230 acres of Bottomland Hardwood, Marsh, and Swamp in the Barataria Basin.	Not constructed; In feasibility and planning stage	Geology and substrates, hydrology and water quality, air quality, noise, habitats, wildlife species, marine and estuarine fauna, protected species, infrastructure, tourism and recreational use, fisheries and aquaculture, marine transportation, aesthetics and visual resources, public health and safety	GT
New Orleans to Venice Mitigation - Plaquemines Non-Fed BA-158 (CPRA 2019d; USACE n.d.) <sup>‡</sup>	Plaquemines Parish	Federally funded USACE/HSDRRS project to provide mitigation for impacts during construction of the WBV Pre-Katrina (2005) Hurricane protection projects and involves the restoration of approximately 1,217 acres of swamp and bottomland hardwood habitats in the Barataria Basin.	Not constructed; In feasibility and planning stage	Geology and substrates, hydrology and water quality, air quality, noise, habitats, wildlife species, marine and estuarine fauna, protected species, infrastructure, tourism and recreational use, fisheries and aquaculture, marine transportation, aesthetics and visual resources, public health and safety	GT
Southeast Louisiana Urban Flood Control Project (SELA) PO-0057 (CPRA 2019c; USACE 2019c)	Located throughout the City of New Orleans and the Parish of Jefferson, on both the east and west banks of the Mississippi River in Jefferson and Orleans Parishes.	HSDRRS hurricane protection project to reduce damages from rainfall flooding in Orleans, Jefferson, and St. Tammany parishes through increases in pump station capacity, and improvements in surface and sub-surface drainage features.	In construction	Geology and substrates, hydrology and water quality, air quality, noise, socioeconomics, public health and safety	GT
Storm-Proofing of Interior Pumping Stations BA-0074 (CPRA 2018, 2019h; 2019e)	This project is located at various pumping stations throughout the Greater New Orleans Area. Jefferson, Orleans, Plaquemines, St Charles	Hurricane protection project consisting of additions of various improvement features to the interior pump stations of Orleans and Jefferson Parish HSDRRS. These improvements were done to allow the pump stations to remain operable during and after future storm events. Examples of stormproofing include raising critical components to avoid submersion during floods and adding backup power and fuel sources.	Completed 2015	None	GT
System Wide Assessment & Monitoring Program (CPRA 2014) <sup>†</sup>	Louisiana Coastal Region	Coastal monitoring project to ensure a comprehensive network of coastal data collection activities is in place to support the development and implementation of the coastal protection and restoration program.	Not constructed	None	WGT, GT, BM, FI
USACE Barataria Bay Waterway Bar Channel Dredging (USACE 2019d)	Jefferson Parish	USACE's fiscal year 2020 dredging activities include dredging the Barataria Bay Waterway bar channel to maintain a -16-foot mean low gulf × 250-foot channel from Mile 6.2 to Mile 9.5 in the jetty and bar channel (with an additional 2 feet of advanced maintenance and 2 feet of allowable overdepth). The dredged material removed from the Barataria Bay Waterway bar channel would be deposited on a portion of West Grand Terre Island for barrier island restoration near the West Grand Terre Beach Nourishment and Stabilization alternative.	Ongoing; began in December 2019	Geology and substrates, hydrology and water quality, air quality, noise, public health and safety	WGT
USACE Bayou Rigaud Dredging (USACE 2019e)	Jefferson Parish	USACE's fiscal year 2020 dredging activities include dredging the Bayou Rigaud to maintain a - 12-foot mean low gulf × 125-foot channel (with an additional 2 feet of advanced maintenance and 1 foot of allowable overdepth). This is estimated to result in the creation of 275 acres of marsh.	2020	Geology and substrates, hydrology and water quality, air quality, noise, public health and safety	FI
Energy Activities					
Energy facilities including pipelines, transmission lines, wells, etc.		Existing oil and gas wells, pipelines, transmission lines, and energy facilities throughout each alternative's cumulative effect analysis area.	Completed	Geology and substrates, hydrology and water quality, air quality, noise, habitats, wildlife species, marine and estuarine fauna, protected species, socioeconomics, infrastructure, tourism and recreational use, fisheries and aquaculture, marine transportation, aesthetics and visual resources, public health and safety	WGT, GT, BM, FI
Tourism and Recreation					
Bayou Sauvage National Wildlife Refuge Hydrologic Restoration, Phase I (PO-16) (CWPRRA 2006)	Orleans Parish - Channel of Bayou Sauvage, Bayou Sauvage NWR	Recreation project to promote public access and recreational use through hydrologic restoration of the Bayou Sauvage National Wildlife Refuge (NWR). The project will involve the use of bucket dredging to restore the channel of Bayou Sauvage, Bayou Sauvage NWR. The dredge spoil is to be used beneficially to restore cypress and live oak along bayou shoreline. This is not a navigation project (LA TIG 2018).	Completed 1996	Geology and substrates, hydrology and water quality, air quality, noise, habitats, wildlife species, marine and estuarine fauna, protected species, socioeconomics, infrastructure, tourism and recreational use, fisheries and aquaculture, marine transportation, aesthetics and visual resources, public health and safety	GT

Project Name/Source	Location	Description	Status/Timing	Potential	
Grand Isle State Park Improvements BA-0214 (CPRA 2019d; LA TIG 2018a)	Jefferson Parish	State park improvements to include campground improvements, pothole repairs, nature trails resurfacing, road repairs and improvements, sewer treatment plant installation, road striping, trail improvements, road and park painting. Improvements include increased accessibility for persons with disabilities. An extension and upgrade of the fishing pier at Grand Isle State Park (Louisiana Office of State Parks), will provide for an additional 400 feet of pier, associated lighting, and a fish cleaning station. Additional funding would provide for upgrades to the existing rock groins (aka, the rock jetty) which keeps beach erosion – and general topography subsidence – to a minimum.	Various statuses and timelines. The Fishing Pier at Grand Isle is in engineering and design.	Geology a quality, air species, n protected recreation marine tra resources	
Other					
Louisiana Department of Wildlife and Fisheries (LDWF) Lyle S. St. Amant Marine Laboratory	West Grand Terre Island	The LDWF Lyle S. St. Amant Marine Laboratory is an abandoned scientific research and investigation facility built in 1957 to support Louisiana's fishing industry. It is located on the west end of West Grand Terre Island, and the lab will be partially demolished to accommodate the construction of the West Grand Terre Beach Nourishment and Stabilization Alternative. The facility no longer retains integrity to convey its significance, and the Louisiana State Historic Preservation Officer (SHPO) has concurred that facility is not eligible for listing in the National Register of Historic Places (Louisiana Division of Historic Preservation 2019).	Prior to construction of WGT	Geology a quality, air species, n protected infrastructu fisheries a transporta resources	
BOEM Major Shipping Fairway (BOEM 2019)	East of West Grand Terre Island	Major shipping lane associated with ports in the Gulf of Mexico.	Established; no associated construction	Hydrology marine an recreation aesthetics and safety	

\* BM = Biloxi Marsh Living Shoreline alternative; GT = Golden Triangle Marsh Creation alternative; FI = Fifi Island Forested Ridge and Breakwater alternative; WGT = West Grand Terre Beach Nourishment and Stabilization alternative

<sup>†</sup> This project is not mapped because a) it covers a large area including and beyond the CIAA and/or is program or monitoring effort without a specific physical location or infrastructure.

<sup>‡</sup> This project is not mapped, because the mitigation basins cover a large portion of or the entire CIAAs for the listed alternatives. Locations for many specific projects have not been finalized.

<sup>§</sup> This category is intended to capture projects that do not fall within the Final PDARP/PEIS category list.

#### tial Impacted Resources

Applicable Alternative(s)\*

gy and substrates, hydrology and water WGT , air quality, noise, habitats, wildlife s, marine and estuarine fauna, ted species, infrastructure, tourism and tional use, fisheries and aquaculture, e transportation, aesthetics and visual ces, public health and safety

y and substrates, hydrology and water WGT air quality, noise, habitats, wildlife s, marine and estuarine fauna, ed species, socioeconomics, ucture, tourism and recreational use, s and aquaculture, marine rtation, aesthetics and visual æs, public health and safety ogy and water quality, air quality, noise, WGT and estuarine fauna, tourism and ional use, marine transportation, ics and visual resources, public health ety This page intentionally left blank.

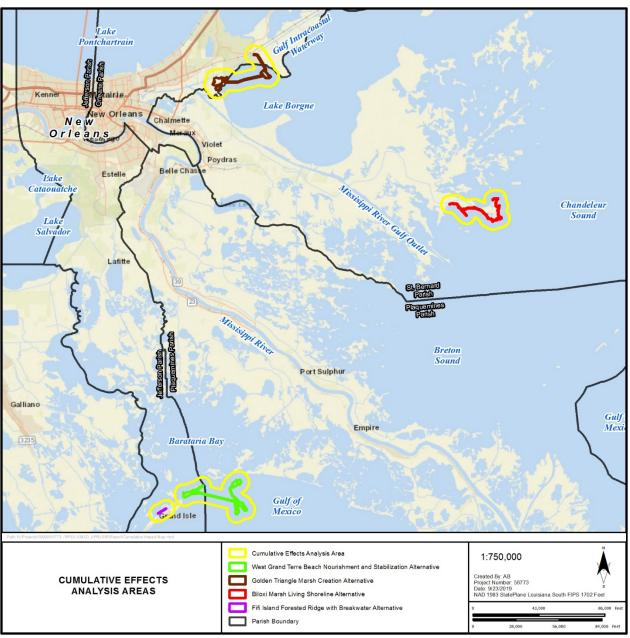


Figure F-1. Cumulative impacts (effects) analysis areas.

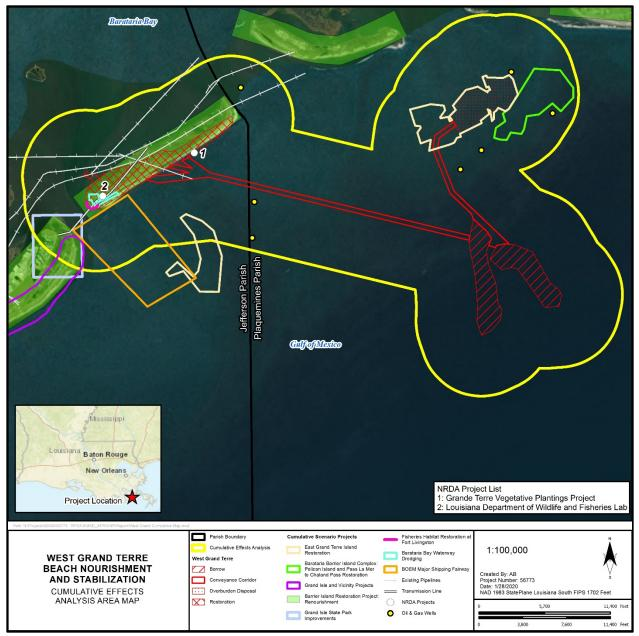


Figure F-2. West Grand Terre Beach Nourishment and Stabilization cumulative impacts (effects) analysis area.

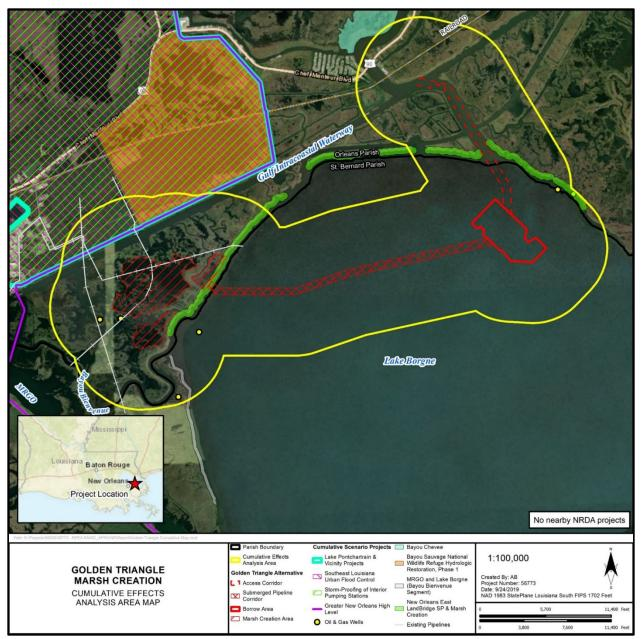


Figure F-3. Golden Triangle Marsh Creation cumulative impacts (effects) analysis area.

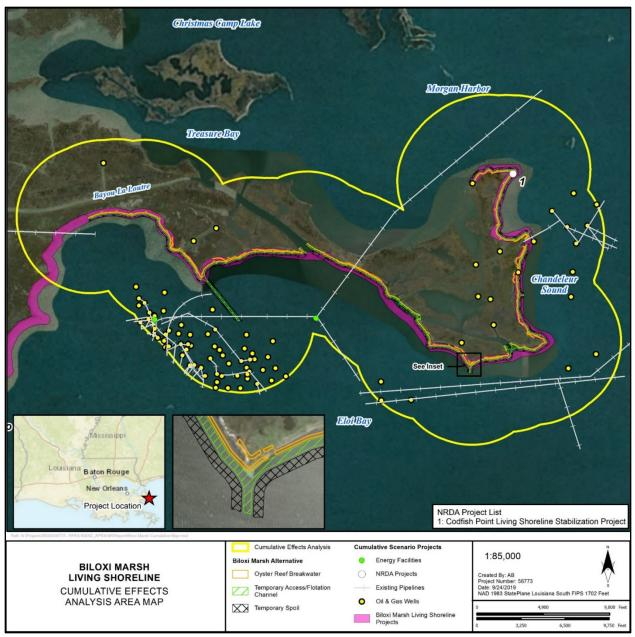


Figure F-4. Biloxi Marsh Living Shoreline cumulative impacts (effects) analysis area.

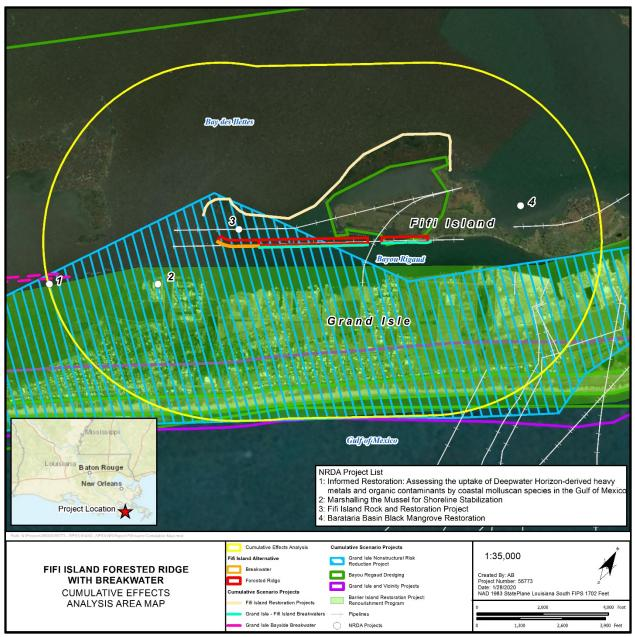


Figure F-5. Fifi Island Forested Ridge with Breakwater cumulative impacts (effects) analysis area.

### LITERATURE CITED

- Bureau of Ocean Energy Management (BOEM). 2019. Marine Minerals Information System. Available: https://mmis.doi.gov/BOEMMMIS/. Accessed: September 19, 2019.
- Byrnes, M.R., J.L. Berlinghoff, S.F. Griffee, S.G. Underwood, and D.M. Lee, 2017. Louisiana Barrier Island Comprehensive Monitoring Program (BICM): Phase 2 - Shoreline Compilation and Change Assessment. Prepared for Louisiana Coastal Protection and Restoration Authority (CPRA) by Applied Coastal Research and Engineering, Baton Rouge, LA and Mashpee, MA, 41 p. plus appendices.
- Coastal Wetlands Planning, Protection and Restoration Act (CWPPRA). 2003. Bayou Cheeve Shoreline Protection (PO-22). Available at: https://www.lacoast.gov/reports/gpfs/PO-22.pdf. Accessed on September 23, 2019.
- ———. 2017. Coastwide Salvinia Weevil Propagation Facility (LA-284). Available at: https://lacoast.gov/new/Projects/Info.aspx?num=LA-284. Accessed September 18, 2019.
- ———. 2019a. CWPPRA Projects. Available: https://lacoast.gov/new/Projects/List.aspx. Accessed: September 18, 2019.
- ———. 2019b. Coastwide Reference Monitoring System (LA-30). Available: https://lacoast.gov/new/ Projects/Info.aspx?num=LA-30. Accessed September 18, 2019.
- 2019c. Vegetative Plantings of a Dredged Material Disposal Site on Grand Terre Island (BA-28). Available: https://lacoast.gov/new/Projects/Info.aspx?num=BA-28. Accessed September 18, 2019.
- Deepwater Horizon Oil Spill Trustees (DWH Trustees). 2016. Deepwater Horizon Oil Spill: Final Programmatic Damage Assessment and Restoration Plan and Final Programmatic Environmental Impact Statement. Available at: http://www.gulf spillrestoration.noaa.gov/ restoration-planning/gulf-plan. Accessed July 28, 2019.
- Louisiana Coastal Protection and Restoration Authority (CPRA). 2006. Vegetative Plantings of a Dredged Material Disposal Site on Grand Terre Island (BA-28). Available at: https://www.lacoast.gov/reports/gpfs/BA-28.pdf. Accessed on September 19, 2019.
  - ------. 2014. System-Wide Assessment and Monitoring Program. Available at: http://coastal.la.gov/wp-content/uploads/2014/05/Raynie\_SOC\_SWAMP.pdf. Accessed September 19, 2019.
    - ——. 2015a. Fifi Island Restoration Available at: https://cims.coastal.louisiana.gov/outreach/projects/ ProjectView?projID=BA-0155. Accessed September 19, 2019.
  - ——. 2015b. Fisheries Habitat Restoration on West Grand Terre Island at Fort Livingston. Available at: https://cims.coastal.louisiana.gov/outreach/projects/ProjectView?projID=BA-0186. Accessed September 19, 2019.
  - ———. 2015c. Grand Isle Bay Side Breakwaters. Available at: https://cims.coastal.louisiana.gov/ outreach/projects/ProjectView?projID=BA-0187. Accessed September 19, 2019.

- ------. 2016. MRGO and Lake Borgne (Bayou Bienvenue Segment). Available at: https://cims.coastal. louisiana.gov/outreach/projects/ProjectView?projID=PO-0094. Accessed September 19, 2109.
- ——. 2017b. Barrier Island Status Report. Fiscal Year 2020 Annual Plan. Available at: http://coastal.la.gov/wp-content/uploads/2017/04/AppB-FY20-Barrier-Island-Report.pdf. Accessed September 23, 2019.
- ------. 2017c. Louisiana's Comprehensive Master Plan for a Sustainable Coast. Appendix A8: Project Fact Sheets. Available: http://coastal.la.gov/wp-content/uploads/2017/04/Attachment-A8\_ FINAL\_10.02.2017.pdf.
- ———. 2017d. Greater New Orleans High Level Structural Protection. Project ID: 001.HP.04. Available at: http://cims.coastal.louisiana.gov/meta\_docs/gis\_refs/mp2017\_Project\_Factsheets/001. HP.04.pdf. Accessed September 23, 2019.
- ———. 2017e. Louisiana's Comprehensive Master Plan for a Sustainable Coast. Appendix A: Project Definition. Available: http://coastal.la.gov/wp-content/uploads/2017/04/Appendix-A\_FINAL\_04.04.2017.pdf.
- ——. 2018. Storm-Proofing of Interior Pumping Stations. Available: https://cims.coastal.louisiana.gov/ outreach/projects/ProjectView?projID=BA-0074. Accessed September 18, 2019.
- ------. 2019a. CIAP Performance Evaluation Barrier Island Studies. Available: https://cims.coastal. louisiana.gov/outreach/projects/ProjectView?projID=LA-0012-5. Accessed September 18, 2019.
- ———. 2019b. Grand Isle Fifi Island Breakwaters. Available at: https://cims.coastal.louisiana.gov/ outreach/projects/ProjectView?projID=BA-0168. Accessed September 19, 2019.
- 2019c. Jefferson Parish Coastal Projects. Updated January 24, 2019. Available at: http://coastal. la.gov/wp-content/uploads/2018/03/2019. 01.08-Jefferson-Parish-Coastal-Project-AP.pdf . Accessed September 19, 2019.
- ———. 2019d. Quarterly Progress Report. January. Available: http://coastal.la.gov/wp-content/uploads/ 2017/04/CPRA-QPR\_January2019.pdf.
- ———. 2019e. Lake Pontchartrain & Vicinity. Available: https://cims.coastal.louisiana.gov/outreach/ projects/ProjectView?projID=PO-0063. Accessed September 18, 2019.
- ———. 2019f. LPV Risk Reduction. Available: https://cims.coastal.louisiana.gov/outreach/projects/ ProjectView?projID=PO-0182. Accessed September 18, 2019.
- ———. 2019g. LPV Task Force Guardian Mitigation Bayou Sauvage. Available: https://cims.coastal. louisiana.gov/outreach/projects/ProjectView?projID=PO-0145. Accessed September 18, 2019.
- ------. 2019h. Orleans Parish Coastal Projects. Available: https://cims.coastal. louisiana.gov/outreach/ factsheets/Parishes/parish\_factsheet? parish=Orleans. Accessed September 18, 2019.
- ———. 2019i. New Orleans Landbridge Shoreline Stabilization and Marsh Creation. Available at: https://cims. coastal. louisiana.gov/outreach/projects/ProjectView?projID=PO-0169. Accessed September 18, 2019.

- Louisiana Department of Natural Resources (LDNR). 2019. Strategic Online Natural Resources Information System (SONRIS). Available: http://sonris.com/. Accessed: September 19, 2019.
- Louisiana Division of Historic Preservation. 2019. Concurrence Letter from Louisiana SHPO, Kristin Sanders, to CPRA Coastal Resources Science Manager, Elizabeth Davoli, for the Lyle St. Amant Marine Laboratory. Dated: August 8, 2019. Correspondence from Kristin Sanders, SHPO, to Elizabeth Davoli, CPRA Coastal Resources Scientist Manager.
- Louisiana Trustee Implementation Group (LA TIG). 2017. Louisiana Trustee Implementation Group Final Restoration Plan #1: Restoration of Wetlands, Coastal, and Nearshore Habitats; Habitat Projects on Federally Managed Lands; and Birds. January. Available: https://la-dwh.com/wpcontent/uploads/2017/12/FINAL\_LA\_TIG\_ final RP 1 508.pdf.
  - ——. 2018a. Louisiana Trustee Implementation Group Final Restoration Plan/Environmental Assessment #2: Provide and Enhance Recreational Opportunities. July. Available at: https://ladwh.com/wp-content/uploads/2018/07/final\_rp\_ea\_2\_document\_compressed\_signed\_508.pdf.
  - ———. 2018b. Louisiana Trustee Implementation Group Final Strategic Restoration Plan and Environmental Assessment #3: Restoration of Wetlands, Coastal, and Nearshore Habitats in the Barataria Basin, Louisiana. March. Available: https://la-dwh.com/wp-content/uploads/ 2018/03/Final\_SRP.EA\_508-Compliant.pdf.
  - 2018c. Louisiana Trustee Implementation Group Final Restoration Plan and Environmental Assessment #4: Nutrient Reduction (Nonpoint Source) and Recreational Use. Appendix B. Project Universe. July. Available: https://www.gulfspillrestoration.noaa.gov/sites/default/ files/2018-07%20LA%20Final%20RPEA%204%20AppB\_Project\_Universe\_508.pdf/.
- National Oceanic and Atmospheric Administration (NOAA). 2019. Gulf Spill Restoration Projects. Available at: https://www.gulfspillrestoration.noaa.gov/restoration/give-us-your-ideas/ view-submitted-projects. Accessed September 21, 2019.
- Southeast Louisiana Flood Protection Authority East. 2017. Hurricane Storm Damage Risk Reduction Assessment. Available: https://www.floodauthority.org/the-system/hurricane-storm-damagerisk-reduction-system/. Accessed August 21, 2019.
- U.S. Army Corps of Engineers (USACE). N.d. Lake Pontchartrain & Vicinity. Available at: https://www.mvn.usace.army.mil/Missions/HSDRRS/Mitigation/Lake-Pontchartrain-Vicinity/. Accessed September 23, 2019.
- ———. 2019a. New Orleans District Projects. Available: https://www.mvn.usace.army.mil/About/ Projects/. Accessed: September 18, 2019.
  - ------. 2019b. Grand Isle Storm Damage Reduction. Available: https://www.mvn.usace.army.mil/ About/Projects/Grand-Isle/. Accessed September 18, 2019.
- ------. 2019c. Southeast Louisiana Urban Flood Control Project. Available: https://www.mvn.usace. army.mil/Missions/HSDRRS/SELA.aspx. Accessed September 19, 2019.

- —. 2019d. Barataria Bay Waterway Channel. Available: https://www.mvn.usace.army.mil/Portals/ 56/docs/Dredge%20update%20June%202019/BARATARIA%20BAY%20WATERWAY%20B AR%20CHANNEL.PDF. Accessed January 27, 2020.
- 2019e. Bayou Rigaud. Available: https://www.mvn.usace.army.mil/Portals/56/docs/Dredge%20 update%20June%202019/BAYOU%20RIGAUD.PDF. Accessed January 27, 2020.
- U.S. Department of Transportation (UDOT). 2019. National Pipeline Mapping System. Available at: https://www.npms.phmsa.dot.gov/. Accessed: September 19, 2019.
- U.S. Geological Survey (USGS). 2019. Barrier Island Comprehensive Monitoring. Available at: https://www.usgs.gov/centers/spcmsc/science/barrier-island-comprehensive-monitoring?qtscience\_center\_objects=0#qt-science\_center\_objects. Accessed September 23, 2019.

This page intentionally left blank.

### **APPENDIX G**

Finding of No Significant Impact from Implementation of the Louisiana Trustee Implementation Group Final Restoration Plan/Environmental Assessment #6: Restore and Conserve Wetlands, Coastal, and Nearshore Habitats

## CONTENTS

G-1	Introduction	1
G-2	Lead and Cooperating Agencies	2
G-3	Public Participation	2
G	-3.1 Adoption of the RP/EA NEPA Analysis by Federal Agency Members of the LA TIG	2
G-4	Description of Proposed Actions and Alternatives	3
G	-4.1 Alternatives Analyzed	3
G	i-4.2 No Action	3
G-5	Analysis Summary	4
G-6	Literature Cited	8
G-7	Determination	9

### Tables

Table	G-1.	Restore and Conserve Habitat Alternatives	;
Table	G-2.	Current Status of Federal Regulatory Compliance for Preferred Alternatives	1

This page intentionally left blank.

## **G-1 INTRODUCTION**

The Louisiana Trustee Implementation Group Final Restoration Plan/Environmental Assessment #6: Restore and Conserve Wetlands, Coastal, and Nearshore Habitats (RP/EA) fulfills both the requirements under the Oil Pollution Act (OPA) and the implementing regulations of the National Environmental Policy Act (NEPA). The RP/EA was prepared by the Louisiana Trustee Implementation Group (LA TIG) to partially address injuries to natural resources and services in the Louisiana Restoration Area caused by the Deepwater Horizon (DWH) Oil Spill using natural resource damages procedures as set forth in the DWH post-settlement Consent Decree.<sup>1</sup>

In accordance with OPA, as set forth in the DWH Consent Decree, and as described in the DWH Oil Spill Trustees' (DWH Trustees') 2016 *Deepwater Horizon Oil Spill: Final Programmatic Damage Assessment and Restoration Plan and Final Programmatic Environmental Impact Statement* (Final PDARP/PEIS)<sup>2</sup>, the LA TIG comprises five Louisiana state trustee agencies and four federal trustee agencies:

- Louisiana Coastal Protection and Restoration Authority (CPRA)
- Louisiana Department of Natural Resources (LDNR)
- Louisiana Department of Environmental Quality (LDEQ)
- Louisiana Department of Wildlife and Fisheries (LDWF)
- Louisiana Oil Spill Coordinator's Office (LOSCO)
- National Oceanic and Atmospheric Administration (NOAA)
- U.S. Department of the Interior (DOI)
- U.S. Department of Agriculture (USDA)
- U.S. Environmental Protection Agency (EPA)

The RP/EA tiers from the Final PDARP/PEIS, which is a programmatic document developed by the DWH Oil Spill Trustees (DWH Trustees) to guide and direct the DWH Oil Spill restoration effort. The Final PDARP/PEIS was prepared in accordance with OPA, NEPA, Council on Environmental Quality (CEQ) NEPA regulations, and the NEPA procedures and guidance applicable to federal trustees. The Final PDARP/PEIS includes a portfolio of restoration types that addresses the diverse suite of injuries that occurred at both regional and local scales. Consistent with that programmatic restoration plan, the RP/EA focuses on implementing projects in the Louisiana Restoration Area to address restoration approaches set forth in the Final PDARP/PEIS for the Wetlands, Coastal, Nearshore Habitats restoration type.

The focus of the RP/EA is implementation of the Final PDARP/PEIS restoration type, Wetlands, Coastal, and Nearshore Habitats. This restoration type is intended to restore and conserve wetlands, coastal, and nearshore habitats, which integrate and form a continuum within the nearshore ecosystem and contribute to an integrated, connected food web (Baillie et al. 2015; Boesch and Turner 1984; Boström et al. 2011; Deegan 1993; Deegan et al. 2000; Nelson et al. 2011; Nelson et al. 2013, as cited in DWH Trustees 2016) across the Gulf and address multiple ecosystem benefits through habitat restoration. Identifying

<sup>&</sup>lt;sup>1</sup> On April 4, 2016, the U.S. District Court for the Eastern District of Louisiana entered the final Consent Decree negotiated between BP Exploration and Production and the Trustees. The Consent Decree settles damages, including natural resource damages as defined under the OPA of 1990, in a federal case arising from matters related to the DWH Oil Spill: *United States v. BPXP et al., Civ. No. 10-4536, centralized in MDL 2179, In re: Oil Spill by the Oil Rig "Deepwater Horizon" in the Gulf of Mexico, on April 20, 2010 (E.D. La.).* 

<sup>&</sup>lt;sup>2</sup> The Final PDARP/PEIS—Deepwater Horizon Oil Spill: Final Programmatic Damage Assessment and Restoration Plan and Final Programmatic Environmental Impact Statement—is referred to frequently throughout this appendix, and therefore the author-date citation is provided here at first mention only.

opportunities to restore multiple habitats within one project, or to implement multiple projects within a given area, may accelerate recovery of injured ecosystem functions and achieve a more integrated restoration of the nearshore ecosystem and its service flows.

# G-2 LEAD AND COOPERATING AGENCIES

The CEQ's NEPA implementing regulations (40 Code of Federal Regulations [CFR] 1500–1508) require a federal agency to serve as lead agency to supervise the NEPA analysis when more than one federal agency is involved in the same action (40 CFR 1501.5(a)). The LA TIG designated EPA as the lead agency responsible for NEPA analysis for the RP/EA. Each of the other federal and state co-trustees is participating as a cooperating agency pursuant to NEPA (40 CFR 1508.5) and the *Trustee Council Standard Operating Procedures for Implementation of the Natural Resource Restoration for the Deepwater Horizon (DWH) Oil Spill* (SOP) (Trustee Council 2016: 27 and Appendix F: 2–3).

# G-3 PUBLIC PARTICIPATION

The LA TIG issued a notice of solicitation to the public on June 7, 2019, to request submission of project ideas through July 5, 2019. Projects were considered and evaluated. On July 19, 2019, the LA TIG issued a notice of intent (NOI) informing the public that it was initiating the drafting of a restoration plan to restore and conserve wetlands, coastal, and nearshore habitats affected by the DWH Oil Spill.

On December 20, 2019, the EPA and CPRA published notices of availability (NOA) of the Draft RP/EA in the *Federal Register* (EPA 2019) and *Louisiana Register* (CPRA 2019). The notice encouraged the public to review and comment on the Draft RP/EA during the 30-day comment period that ran through January 21, 2020, and to participate in the public webinar. The public was also notified of the availability of the Draft RP/EA for comment online at http://www.gulfspillrestoration.noaa.gov/restoration-areas/louisiana.

On January 8, 2020, the LA TIG hosted a public meeting via webinar to facilitate the public review and comment process.

The LA TIG received comments during the public webinar and through web-based submissions, emailed submissions, and mailed-in submissions. The LA TIG received submissions from private citizens; businesses; federal, state, and local agencies; and non-governmental organizations. The LA TIG reviewed the comments and considered them prior to finalization of the RP/EA. Chapter 7 of the RP/EA provides further detail on the public comment process, including a summary of all public comments received on the Draft RP/EA and the LA TIG's responses.

# G-3.1 Adoption of the RP/EA NEPA Analysis by Federal Agency Members of the LA TIG

Each federal agency on the LA TIG must make its own independent evaluation of the NEPA analysis in support of its decision-making responsibilities. In accordance with 40 CFR 1506.3(a) and the SOP (Trustee Council 2016: Appendix F:4), each of the federal agencies participating in the LA TIG has reviewed the RP/EA, found that it meets the standards set forth in its own NEPA implementing procedures, and accordingly has adopted the RP/EA NEPA analysis.

## G-4 DESCRIPTION OF PROPOSED ACTIONS AND ALTERNATIVES

NEPA and the CEQ NEPA regulations require the federal agency decision maker to consider the environmental effects of the Proposed Action and a reasonable range of alternatives, including the no action alternative (42 United States Code 4332; 40 CFR 1502.14). The RP/EA considers four project alternatives to restore or replace habitats, species, and services in the Louisiana Restoration Area to their baseline condition (primary restoration) and to compensate the public for interim losses from the time natural resources are injured until they recover to baseline conditions (compensatory restoration) using funds made available through the DWH Consent Decree. A detailed description of each of the alternatives considered in the RP/EA is provided in RP/EA Section 3.

## G-4.1 Alternatives Analyzed

Restore and conserve habitat alternatives considered in this RP/EA would help create, restore, and enhance coastal wetlands; restore oyster reef habitat; create, restore, and enhance barrier and coastal islands and headlands; and restore and enhance dunes and beaches that were negatively impacted as a result of the DWH Oil Spill. Table G-1 summarizes the recreational use alternatives analyzed in the RP/EA.

Alternative Name	Location (Parish)	Summary	Preferred Alternative	
West Grand Terre Beach Nourishment and Stabilization	Jefferson and Plaquemines	Restore the beach by adding sand to widen the existing beach; restore the dune system and plant vegetation to help retain sand on the dune; create a back-barrier marsh to serve as a rollover platform and capture overwash sediments during episodic events; and protect the beach nourishment and shoreline stabilization restoration efforts by constructing a rock revetment feature.	Yes	
Golden Triangle Marsh Creation	Orleans and St. Bernard	Restore approximately 800 acres of brackish marsh; restore and protect wetland, fish, and wildlife habitat; restore degraded marsh and reduce wave/wake erosion; maintain landscape integrity and enhance community resilience; and promote natural resource stewardship and environmental education and outreach.	Yes	
Biloxi Marsh Living Shoreline	St. Bernard	Provide shoreline protection by using living shoreline product to attenuate wave energy, and stimulate oyster growth in the immediate area.	Yes	
Fifi Island Forested Ridge with Breakwater	Jefferson	Restore habitats within the Barataria Basin, and protect resources, habitat, and other nearby restoration efforts on Fifi Island and Grand Isle.	No	

#### Table G-1. Restore and Conserve Habitat Alternatives

## G-4.2 No Action

Under the No Action Alternative, the LA TIG would not, at this time, select and implement the alternatives related to wetlands, coastal, and nearshore habitats in the RP/EA intended to compensate for lost natural resources or their services resulting from the DWH Oil Spill.

Accordingly, the No Action Alternative would not meet the purpose and need for implementing alternatives that address lost natural resources and their services as described in Section 5.3.2 of the Final PDARP/PEIS and in Section 1.5 of this RP/EA. The No Action Alternative would not meet the DWH Trustees' goals of restoring a variety of interspersed and ecologically connected coastal habitats to maintain ecosystem diversity, with particular focus on maximizing ecological functions for the range of resources injured by the spill, such as oysters, estuarine-dependent fish species, birds, marine mammals, and nearshore benthic communities. If this plan is not implemented, none of the alternatives would be selected for implementation, and restoration benefits and services associated with these alternatives would not be achieved at this time.

After evaluating all four alternatives and the No Action Alternative, the LA TIG is proposing three of these alternatives (preferred alternatives). The LA TIG has determined that implementation of the preferred alternatives and project elements associated with those alternatives best meets the OPA selection criteria and supplemental criteria developed by the LA TIG.

# G-5 ANALYSIS SUMMARY

Alternatives were initially screened based on OPA-defined criteria (see Section 3.1 in the RP/EA). Alternatives were also analyzed to determine the type and severity of potential environmental impacts that might result from the alternatives per NEPA. The OPA and NEPA analyses were conducted for the reasonable range of four alternatives that would provide benefits to the physical environment, biological environment, and socioeconomics resources without causing substantial adverse impacts. Ultimately, the LA TIG identified alternatives that are preferred for implementation in the RP/EA based on the OPA evaluation of cost-effectiveness or likelihood of success.

Sections 4.2 through 4.6 of the RP/EA provide the analysis needed to assess the significance of the impacts of the Proposed Action, which is to implement the preferred alternatives and associated project elements described and analyzed in the RP/EA. As a result of the OPA evaluation, three alternatives are proposed by the LA TIG as preferred for implementation (see Table 4.8-1 in the RP/EA). As stated in the Final PDARP/PEIS, the No Action Alternative "does not meet the purpose and need for restoration of injured resources and services" and therefore, is not identified as a preferred alternative.

In the RP/EA, the LA TIG addressed NEPA requirements by tiering from environmental analyses conducted in the Final PDARP/PEIS, evaluating existing analyses, and preparing environmental consequences analyses for projects as appropriate. The RP/EA evaluated both beneficial and adverse impacts of the Proposed Action.

The analysis included in the RP/EA supports the following conclusions:

• The Proposed Action will have no significant adverse impacts to unique characteristics of the geographic areas. The Proposed Action will not have any effects on wetlands, floodplains, municipal water sources, ecologically critical areas, wild and scenic river corridors, park lands, wilderness, wilderness research areas, research natural areas, inventoried roadless areas, national recreation areas, or prime farmlands, particularly on a regional basis, beyond those disclosed and evaluated in the Final PDARP/PEIS. The effects on these geographic areas from the restoration techniques in the RP/EA are evaluated in the RP/EA and found to be within the scope of effects evaluated in the Final PDARP/PEIS. The purpose of the Proposed Action is to improve the condition of natural resources damaged by the DWH Oil Spill.

- The effects of the Proposed Action on the quality of the human environment are not controversial. Public comments were received for the Draft RP/EA between December 20, 2019, and January 21, 2020. Of the seven public comments received, none of the comments indicate controversy or opposition of the alternatives considered in the RP/EA.
- The Proposed Action neither establishes a precedent for future LA TIG actions with significant effects nor represents a decision in principle about a future consideration. Future LA TIG actions will be determined through separate planning processes.
- The Proposed Action will have no significant adverse cumulative impacts. The Proposed Action is not expected to have any cumulative effects beyond those disclosed and evaluated in the Final PDARP/PEIS. The cumulative effects from the restoration techniques in the RP/EA are evaluated in the RP/EA and found to be within the scope of effects evaluated in the Final PDARP/PEIS.
- The Proposed Action will have no significant adverse impacts on districts, sites, highways, structures, or objects listed in or eligible for the National Register of Historic Places or cause the loss or destruction of significant scientific, cultural, or historical resources. The Proposed Action will be implemented in accordance with all applicable laws and regulations concerning the protection of cultural and historic resources.
- The effects on Endangered Species Act (ESA)-listed endangered or threatened species, or their critical habitat, from the restoration techniques in the RP/EA are evaluated in the RP/EA and found to be within the scope of effects evaluated in the Final PDARP/PEIS. However, the Golden Triangle Marsh Creation alternative would occur within Lake Borgne, which has been identified as designated critical habitat for the Gulf sturgeon (Acipenser oxyrinchus desotoi). Because Gulf sturgeon use of Lake Borgne is believed to be low, and potential high-value foraging Gulf sturgeon habitat was eliminated from consideration for borrow area placement, potential adverse impacts to critical habitat would be limited to short-term disturbance near the borrow areas during dredging. The LA TIG has requested initiation of ESA formal Section 7 consultation with the National Marine Fisheries Service, relying on effects analysis and best management practices (BMPs) in the RP/EA, biological evaluation form, and biological assessment to ensure that the Golden Triangle Marsh Creation alternative is not likely to jeopardize any listed species or result in adverse modification or destruction of designated critical habitat. The LA TIG will complete Section 7 consultation and receive a biological opinion prior to project construction. The final biological opinion and related documents regarding the Golden Triangle Marsh Creation alternative requiring conditions, BMPs, or other conservation measures will be made available to the public on the administrative record, which can be found online at http://www.doi.gov/deepwaterhorizon/adminrecord/index.cfm, or upon request. Based on the full evaluation of effects of the Golden Triangle Marsh Creation alternative on designated critical habitat for Gulf sturgeon, commitment to mitigation measures to avoid or minimize adverse effects, and anticipation of receiving a no jeopardy biological opinion, the DWH Trustees do not anticipate significant impacts to Gulf sturgeon. Following completion of formal consultation and receipt of the biological opinion, the DWH Trustees will review this determination and proceed if the outcome is consistent with our effects analysis.
- The Proposed Action will not have significant adverse impacts to marine mammal stocks protected under the MMPA and managed fish species under the jurisdiction of NOAA. The use of best practices will minimize impacts to these resources.
- Based on information in the RP/EA, the Proposed Action is not expected to threaten a violation of federal, state, or local laws, or requirements imposed for environmental protection. However, projects will be monitored appropriately, and approaches and designs may be applied, adopted, or modified from other similar projects as deemed necessary.

- The Proposed Action will not adversely affect vulnerable marine or coastal ecosystems. The RP/EA analyzes impacts to coastal-nearshore and marine habitats as well as essential fish habitat. Impacts to these ecosystems would range from short- and long-term adverse to long-term beneficial, depending on the alternative. For those alternatives where adverse impacts to marine and coastal ecosystem are identified, those impacts would be limited to a small footprint and would be minor.
- The Proposed Action is not expected to adversely affect biodiversity or ecosystem functioning (benthic productivity, predator-prey relationships, etc.).
- The Proposed Action is not expected to result in the introduction or spread of a nonindigenous species. All alternatives with an identified potential for invasive species colonization include provisions for invasive species management and best practices to minimize the risk of the introduction or spread of nonindigenous species.
- The Proposed Action will have no significant adverse impacts on public health and safety. The Proposed Action is not expected to have any effects on public health or safety beyond those disclosed and evaluated in the Final PDARP/PEIS. The effects on public health and safety from the restoration techniques in the RP/EA are evaluated in the RP/EA and found to be within the scope of effects evaluated in the Final PDARP/PEIS.
- The Proposed Action is expected to be in compliance with all applicable federal laws and regulations relevant to the preferred alternatives. Environmental reviews and consultations will be finalized prior to the initiation of the relevant project activities. Table G-2 provides a summary of the federal regulatory compliance review and approvals as of March 30, 2020. For all alternatives in which the compliance status is labeled as complete, no significant or adverse effects were found. Environmental reviews and consultations not yet completed will be finalized prior to the initiation of the relevant project activities.
- The Proposed Action has no highly uncertain, unique, or unknown risks. The land acquisition, habitat restoration and management activities, and conservation practices are successful, well-established, and commonly used practices for habitat restoration and land conservation.

Alternative Name	Bald and Golden Eagle Protection Act (U.S. Fish and Wildlife Service [USFWS])	Coastal Barrier Resources Act (USFWS)	Coastal Zone Management Act	Endangered Species Act Section 7 (National Marine Fisheries Service [NMFS])	Endangered Species Act Section 7 (USFWS)	Essential Fish Habitat (NMFS)	Marine Mammal Protection Act (NMFS)	Marine Mammal Protection Act (USFWS)	Migratory Bird Treaty Act (USFWS)	National Historic Preservation Act	Rivers and Harbors Act/Clean Water Act (U.S. Army Corps of Engineers Permit)
West Grand Terre Beach Nourishment and Stabilization	In progress	Complete	Complete	In progress	In progress	Complete	In progress	In progress	In progress	In progress	Complete
Golden Triangle Marsh Creation	In progress	Complete	Complete	In progress	In progress	Complete	In progress	In progress	In progress	In progress	In progress
Biloxi Marsh Living Shoreline	In progress	Complete	Complete	In progress	In progress	In progress	In progress	In progress	In progress	In progress	In progress

## G-6 LITERATURE CITED

- Baillie, C.J., J.M. Fear, and F.J. Fodrie. 2015. Ecotone effects on seagrass and saltmarsh habitat use by juvenile nekton in a temperate estuary. *Estuaries and Coasts* 38(5):1414–1430. doi:10.1007/s12237-014-9898-y.
- Boesch, D.F., and R.E. Turner. 1984. Dependence of fishery species on salt marshes: The role of food and refuge. *Estuaries* 7(4A):460–468.
- Boström, C., S.J. Pittman, C. Simenstad, and R.T. Kneib. 2011. Seascape ecology of coastal biogenic habitats: advances, gaps, and challenges. *Marine Ecology Progress Series* 427:191–217. doi:10.3354/meps09051.
- Coastal Protection and Restoration Authority of Louisiana (CPRA). 2019. Notice of Availability of the Deepwater Horizon Oil Spill Louisiana Trustee Implementation Group Draft Restoration Plan and Environmental Assessment #6: Restore and Conserve Wetlands, Coastal, and Nearshore Habitats. Notice of Availability. *Louisiana Register* 45(12):213.
- Deegan, L. 1993. Nutrient and energy transport between estuaries and coastal marine ecosystems by fish migration. *Canadian Journal of Fisheries and Aquatic Sciences* 50(1):74–79. doi:10.1139/f93-009.
- Deegan, L.A., J.E. Hughes, and R.A. Rountree. 2000. Salt marsh ecosystem support of marine transient species. In *Concepts and Controversies in Tidal Marsh Ecology*, edited by M.P. Weinstein and D.A. Kreeger, pp. 333–365. Hingham, Massachusetts: Kluwer Academic Publishers.
- Deepwater Horizon Oil Spill Trustees (DWH Trustees). 2016. Deepwater Horizon Oil Spill: Final Programmatic Damage Assessment and Restoration Plan and Final Programmatic Environmental Impact Statement. Available at: http://www.gulfspillrestoration.noaa.gov/ restoration-planning/gulf-plan. Accessed July 28, 2019.
- Nelson, J., R. Wilson, F. Coleman, C. Koenig, D. DeVries, C. Gardner, and J. Chanton. 2011. Flux by fin: Fish-mediated carbon and nutrient flux in the northeastern Gulf of Mexico. *Marine Biology* 159(2):365–372. doi:10.1007/s00227-011-1814-4.
- Nelson, J.A., C.D. Stallings, W.M. Landing, and J. Chanton. 2013. Biomass transfer subsidizes nitrogen to offshore food webs. *Ecosystems* 16(6):1130–1138. doi:10.1007/s10021-013-9672-1.
- Trustee Council. 2016. Trustee Council Standard Operating Procedures for Implementation of the Natural Resource Restoration for the Deepwater Horizon (DWH) Oil Spill. Available at: http://www.gulfspillrestoration.noaa.gov/sites/default/files/wp-content/uploads/DWH-SOPs.pdf. Accessed September 12, 2019.
- U.S. Environmental Protection Agency (EPA). 2019. Notice of Availability of the *Deepwater Horizon Oil* Spill Louisiana Trustee Implementation Group Draft Restoration Plan and Environmental Assessment #6: Wetlands, Coastal, and Nearshore Habitats. Notice of availability; request for public comments. Federal Register 84(245):70186–70186.

## G-7 DETERMINATION

Based on the information presented in this document and the analysis contained in the RP/EA, it is hereby determined that implementation of the LA TIG RP/EA #6 (the Proposed Action) would not significantly impact the quality of the human environment, as described above. Therefore, an environmental impact statement will not be prepared.

For the U.S. Environmental Protection Agency

Date: <u>3/27/20</u>

ang & Jach

Signature:

Mary Kay Lynch Alternate Department of the Interior Natural Resources Trustee Official for the Louisiana Trustee Implementation Group For the U.S. Department of the Interior

Date: <u>3/24/20</u>

Signature:

Debora L. McClain C. Acting Assistant Regional Director, Gulf Restoration

For the National Oceanic and Atmospheric Administration

Date: <u>3/27/20</u>

Signature:

data Deg

DOLEY.CHRISTOPHER.D.1365844042 2020.03.27 11:36:23 -04'00'

Christopher D. Doley Principal Representative, National Oceanic and Atmospheric Administration Trustee Official for the Louisiana Trustee Implementation Group

Date: <u>3/26/20</u>

Signature: PENN.TONY.MARTIN.136 Digitally signed by <u>5863640</u>
Date: 2020.03.26 16:47:41 -04'00'
Tony Penn
Chief, Assessment and Restoration Division
Trustee Official for the Louisiana Trustee Implementation Group For the U.S. Department of Agriculture

Date: <u>3/30/20</u>

Signature:

Home & Wieter

Homer L. Wilkes Principal Representative, U.S. Department of Agriculture Trustee Official for the Louisiana Trustee Implementation Group